+NOTICE!!

These documents have been scanned!

Do not place un-scanned documents beneath this notice!

Do not remove this notice from this file!

GPO Jacket No. 560-102 Print Order 61540 Rise Business Services, LLC Job=AZ15 8/2/2019



Box Number = AZ15196



Claim Begin-End: AMC295242-AMC295245

1 Initial Receipt



Form 1370-41 (March 1984)

JITED STATES D F ENT OF THE INTERIOR BULLAU OF LAND MANAGEMENT

RECEIPT AND ACCOUNTING ADVICE

NO. 2096171 04

WG/AZ

08/23/94

Subject:

Applicant:

CLAIM MAINTENANCE FEE 1995 (133)

2 28 13

13,300.00

CHEMICAL LÍME CO. BOX 121874

FORT WORTH TX. 76121-1874

Remitter: SAME CK. # 016957

817-732-8164

Assignor:

LEACE MANAGEN	CMT DAGA												
LEASE MANAGEME		NEW	COMPANY OF THE PARTY OF THE PAR		PAYM	THE REAL PROPERTY.		DUNE OVE	101				
ORIGINAL SER	RIAL NO.	ASG.	TYPE	ST.	CTY			FUND SYME	BOL		ACRES/UNITS	RATI	<u> </u>
25.42	DI.						-						
AMC 29524	er, er el												
AMOUNT	ANV. DATE	EXP. D	ATE	BILL CYC.	S/C	DIST	RICT	NEXT BIL	L MISC. I	DATA	U of M	ACTUAL UN	IITS
AMC	3/8	767	'- }	168	100	3		dem	0 3	19	1772-	727	6
1 1 11	210-	77	,					1		, ,	-0-1	21	,
	2/0/	10				1			1 3	2	5 75/-	756	, 6
ASSIGNMENT SE	RIAL NO.	ASG.	TYPI	E ST.	CTY.			FUND SYMB	OL 7		ACRES/UNITS	RATE	
	2/8	8/6	0	- 11	7	2			2	2	6721	- 74	323
	21 0		0						3	5-	7 500	/	1
	3/8	8/	9	21	3	3			1	1	1074		1
AMOUNT	ANV. DATE	EXP. D	ATE	BILL CYC.	S/C	DISTR	ICT	NEXT BILI	MISC.	N TA	Hosm	ACTUAL III	ure
MAGOINI	7 (N 2	3	BILL CTC.	5/0	DISTR	101	NEXT BILL	MISC.	AIA	U of M	ACTUAL UN	115
R. A. V.	2/8	00	7			1							
Sample of the same	3/8	83	2			1							
	ADDLVDI	EMITTANO	TE .										
ACTION	FUNDSYMI		CT	Y 2. A	MOUNT		Remarks	s:	0				
The second seconds	3/8	841	-	8/4 3	- IOCIVI	2	All	ne2	45	24	2-0	245	4
FILINGFEE	214	840	1 "			, /	, , ,	5	001	2.1		- 1	2 1
	2/0	0 17	/					0	779	0	7- 8	103	2.
RENTAL	3/8	846	0					30	121	73	4-8	36	3
100	218	. \$5	-		1			2	178	7-	2 _ 0	200	5
	2/0	(8)	10					20	18)	5 8)/-	
UNEARNED	5/0	85	1		1- "			3,	175	7	9- 5	182	4
REFUND	2/	SI	0/	-	1			2	17/		6-6	79	4
NET OND	21		1	07	6	5		21	16	/ (161	
TOTAL	3/8	87	+ -	- 1		,		3	18	70.	1-1	04	4
	211	80	1		- 4			2	10-	11	1 - 7	13	4
AMOUNT DUE	5/8	016			1		BY:	21	3/	19	2 0 1	DATE:	1
Lease in Escrow	3/8	904		3				FOD	MMS U	-			
KGS?	110	MInteres	t:	920	6	. 1	BILLER	FUR	VIVIS	SEC	FOREST RE	FUGE	
Auto Escalates?	318	Operating	Rights?	00	4			NUMBER	2/1	15	773-	733	11
Auto Renew?	2/4	Operator ,			1		ocs s	ECTION	7/	6	26/0	211-	
	2/0	Bond File	1?	9,,			COD	E	15/0		40-	145	6
	3/8	139	/	141	3				31	1-	WA -	75%	2
	11	10		7/14	11				10	/	09		
	3/96	240	- /	101					3	10	761	e word	1
					CASE F	OLDER	COPY				///		
College State Co		the continuo (encosido	DEPARTY.						* 100000	is a market special for	umo mangangangangan at Languag		TO DESIGNATION OF

NOTICE!!

These documents have been scanned!

Do not place un-scanned documents beneath this notice!

Do not remove this notice from this file!

GPO Jacket No. 560-102 Print Order 61540 Rise Business Services, LLC Job=AZ15 8/2/2019



Box Number = AZ15196



Claim Begin-End: AMC295242-AMC295245

2 Correspondence



T.

Entered in Comp.

5/12/89 JR

OKLI

(602) 241-5550

(922-SR) A MC 295242

89-R-39

CERTIFIED MAIL--RETURN RECEIPT REQUESTED

May 12, 1989

DECISION

Chemstar, Inc. P.O. Drawer T Douglas, Arizona 85608

Recordation Fee Required (\$40.00)

Filing Rejected Subject to Compliance

Notices of location for the mining claims shown below were timely received in this office; however, no recordation fee accompanied the filing.

Se	eria	al Number	<u>C1</u>	aim	Nan	K
A	MC	295242	HS	No.	5	
A	MC	295243		No.		
A	MC	295244		No.	1	
A	MC	295245	STATE OF THE PARTY OF	No.		

The regulations in 43 <u>Code of Federal Regulations</u> (CFR) 3833.1-3, effective January 3, 1989, state:

Each mining claim, millsite, or tunnelsite filed for recordation shall be accompanied by a nonrefundable service charge of \$10.

You have thirty (30) days from the date of receipt hereof to pay the recordation fee in the amount shown above.

An appeal from this decision may be taken to the Interior Board of Land Appeals, Office of Hearings and Appeals, in accordance with the regulations in Title 43 CFR, Parts 1 and 4.400. The 30-day period for filing a notice of appeal commences at the expiration of the compliance period.

If no appeal is taken or the service charge is not timely paid, this decision constitutes final administrative action of this Department as affects the subject mining claims. No appeal, protest or petition for reconsideration will be entertained from this decision after the appeal period has expired. No further notice will be issued and the mining claims will be void. Accordingly, the case file will be closed.

ALAN RABINOFF

Alan Rabinoff Chief, Branch of Mining Law Administration

Enclosure: Regulations

cc: Accounts

RIVAS:3719M 5/12/89

NOTICE!!

These documents have been scanned!

Do not place un-scanned documents beneath this notice!

Do not remove this notice from this file!

GPO Jacket No. 560-102
Print Order 61540
Rise Business Services, LLC
Job=AZ15 8/2/2019



Box Number= AZ15196



Claim Begin-End: AMC295242-AMC295245

3 Transfers



NO DOCUMENTS FOUND

NO DOCUMENTS FOUND NO DOCUMENTS FOUND

NOTICE!!

These documents have been scanned!

Do not place un-scanned documents beneath this notice!

Do not remove this notice from this file!

GPO Jacket No. 560-102 Print Order 61540 Rise Business Services, LLC Job=AZ15 8/2/2019



Box Number = AZ15196



Claim Begin-End: AMC295242-AMC295245

4 Annual Filings





327294

331602

VIA CERTIFIED MAIL

302812

Bureau of Land Management 1 North Central Avenue Ste 800 Phoenix. AZ 85004-4427 Attn: Records and Title Section

May 30, 2017

Re: 2018 Maintenance Fees

Please find enclosed Affidavits of Evidence of Payment for the 2018 assessment year.

The owner of the mining claims is Chemical Lime Company (Formerly Chemstar Lime Company) and the current mailing address is P.O. Box 985004; Fort Worth, Texas 76185-5004.

Also enclosed is our company check in the amount of \$7,595.00, which represents the claim maintenance fee of \$155.00 per claim for the 2018 assessment year.

Please return the accounting advice confirmation for receipt and a BLM file-stamped copy of the affidavit to the undersigned. If further information is needed, please inform the undersigned so that we may comply within the time required by law.


Best Regards,

Chris Sumner, P.G., M.S.

Manager, Land & Surveying - Mining & Exploration

Lhoist North America

P.O. Box 985004, Fort Worth, Texas 76185-5004 3700 Hulen Street, Fort Worth, Texas 76107 817.806.1654 direct 817.542.5134 cell 800.365.6724 toll-free Chris.Sumner@Lhoist.com



AFTER RECORDING RETURN TO:

Mr. Chris Sumner, P.G., M.S. Chemical Lime Company P.O. Box 985004 Fort Worth, Texas 76185-5004

AFFIDAVIT EVIDENCE OF PAYMENT OF ANNUAL MAINTENANCE FEE FOR 2018 IN LIEU OF ASSESSMENT WORK

This will serve as a notice that the owner of the mining claims/or mill sites listed on Exhibit "A" attached, intends to continue to hold the claims and/or mill sites located in the County of Cochise, State of Arizona, in the mining year ending Sept. 1, 2018.

The annual maintenance fee of \$155.00 for each mining claim or mill site as required under the Omnibus Budget Reconciliation Act of 1993 will be mailed to the Arizona State Office of the BLM on or before September 1, 2017 in the form of a check in the amount of \$7,595.00 for the 49 claims/mill sites listed in the attached exhibit.

The owner of the mining claims/mill sites is:

Chemical Lime Company (Formerly Chemstar Lime Company) P.O. Box 985004 Fort Worth, Texas 76185-5004

The claims listed are held and claimed by the owner for the valuable mineral contained therein.

Dated this 15th day of June, 2017.

Chris Summer, P.G., M.S. Manager, Land & Surveying Mining and Exploration

Chemical Lime Company

State of Texas .
County of Tarrant

Subscribed and sworn to before me. This 15th day of June, 2017.

me

. 4

Notary Public



DOUGLAS LODE CLAIMS

Sections 1 & 12, Township 24 South, Range 25 East Section 7, Township 24 South, Range 26 East G & S R M Cochise County, Arizona

Owner:

Chemical Lime Company (Formerly Chemstar Lime Company)

P.O. Box 985004

Fort Worth, TX 76185-5004

CLAIM NAME

BLM SERIAL NUMBER

Douglas Lode	1		AMC 326721
Douglas Lode	2		AMC 326722
Douglas Lode	3		AMC 326723 J
Douglas Lode	3A		AMC 331174-
Douglas Lode	4		AMC 3267247
Douglas Lode	5		AMC 326725
Douglas Lode	6		AMC 326726
Douglas Lode	7		AMC 326727
Douglas Lode	8		AMC 326728
Douglas Lode			AMC 326729
Douglas Lode			AMC 326730 J
Douglas Lode			AMC 329405 -
Douglas Lode			AMC 326732 7
Douglas Lode			AMC 326733
Douglas Lode			AMC 326734
Douglas Lode	15		AMC 326735
			and a

16 Claims

BLM AT STATE DEFICE

DOUGLAS MILL SITE CLAIMS

Sections 1 & 12, Township 24 South, Range 25 East Section 7, Township 24 South, Range 26 East G & S R M Cochise County, Arizona

Owner:

Chemical Lime Company (Formerly Chemstar Lime Company)

P.O. Box 985004

Fort Worth, TX 76185-5004

CLAIM NAME	BLM SERIAL NUMBER
Douglas Millsite 1	AMC 326736
Douglas Millsite 2 Douglas Millsite 3	AMC 326737 AMC 326738
Douglas Millsite 4 Douglas Millsite 5	AMC 326739 AMC 326740
Douglas Millsite 6 Douglas Millsite 7	AMC 326741
Douglas Millsite 8	AMC 326742 AMC 326743

8 CLAIMS

BLM AZ STATE DETER

DOUGLAS PLANT PLACER CLAIMS

Sections 1 & 12, Township 24 South, Range 25 East Section 7, Township 24 South, Range 26 East G & S R M Cochise County, Arizona

Owner:

Chemical Lime Company (Formerly Chemstar Lime Company)

P.O. Box 985004

Fort Worth, TX 76185-5004

CLAIM NAME

BLM SERIAL NUMBER

Howard Sidney # 1	1110 010 07
Howard Sidney # 1	AMC 312580
Howard Sidney # 2	AMC 312581)
Howard Sidney # 3	AMC 299902
Howard Sidney # 4	AMC 299903
Howard Sidney # 5	AMC 295242 1
Howard Sidney # 6	AMC 295243
Howard Sidney # 7	AMC 295244
Howard Sidney # 8	AMC 295245
Howard Sidney # 9	AMC 3259557
Howard Sidney # 10	AMC 325956 J
Alison # 1	AMC 312579 -
Lisa # 1	AMC 312582
Meredith # 1	AMC 3126767
Nancie # 1	AMC 312677
Susan # 1	AMC 312678
Susan # 2	AMC 325951
Susan # 3	AMC 325952
Susan # 4	AMC 325953
Susan#5	AMC 325954
Tracy # 1	AMC 312679

20 Claims

LIME HILL LODE CLAIMS

Sections 1, Township 24 South, Range 25 East G & S R M Cochise County, Arizona

Owner:

Chemical Lime Company (Formerly Chemstar Lime Company)

P.O. Box 985004

Fort Worth, TX 76185-5004

CLAIM NAME

BLM SERIAL NUMBER

LHL 1			AMC 331602
LHL 2	,		AMC 302834 7
LHL 3			AMC 302835
LHL 4			AMC 302836

4 Claims

CEMETARY MILL SITE CLAIMS

Sections 1 & 12, Township 24 South, Range 26 East G & S R M Cochise County, Arizona

Owner:

Chemical Lime Company (Formerly Chemstar Lime Company)

P.O. Box 985004

Fort Worth, TX 76185-500

CLAIM NAME

BLM SERIAL NUMBER

Cemetary

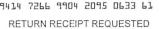
AMC 327294

1 Claim

2011 JUL 11 P 2: 49

Lhoist North Amei





3700 Hulen St. Fort Worth, TX 76107-6816

atphilippillabilippilippillipp

US POSTAGE > PriNey BOWES

2IP 76107 \$ 007.50°
02 1W
0001384349 JUL 06 2017

2017 JUL 11 P 2: 48

United States Department of the Interior Bureau of Land Management

Receipt

DIV OF LANDS, MINRLS & ENERGY ONE N CENTRAL AVE PHOENIX, AZ 85004 -4427 Phone: 602-417-9200

No:

3885851

Transaction #: 3995049
Date of Transaction: 07/12/2017

CUSTOMER:

LHOIST NORHT AMERICA
PO BOX 985004
FORT WORTH,TX 76185-5004 US

LINE #	QTY	DESCRIPTION	REMARKS	UNIT PRICE	TOTAL		
1	1.00	,	MAINT 2018/49	- n/a -	7595.00		
TOTAL: \$7,595.00							

		PAYMENT INFORMATION		
1	AMOUNT:	7595.00	POSTMARKED:	07/06/2017
	TYPE:	CHECK	RECEIVED:	07/11/2017
	CHECK NO:	2000336875		
	NAME:	LHOIST NORTH AMERICA PO BOX 985004 FORT WORTH TX 76185-5004 US		

REMARKS	

This receipt was generated by the automated BLM Collections and Billing System and is a paper representation of a portion of the official electronic record contained therein.



July 11, 2016

Bureau of Land Management 1 North Central Avenue Ste 800 Phoenix, AZ 85004-4427 Attn: Records and Title Section

Re: 2017 Maintenance Fees

326721 331174 331174 339405 329405 331602 302812 325951 325951 325951 325951 325951 325951 325951

RECEIVED
BLM AZ STATE CFFIC
ZOIL JUL 26 A 8: 4
PHOFNIX, ARIZONA

Please find enclosed Affidavits of Evidence of Payment for the 2017 assessment year.

The owner of the mining claims is Chemical Lime Company (Formerly Chemstar Lime Company) and the current mailing address is P.O. Box 985004; Fort Worth, Texas 76185-5004.

Also enclosed is our company check in the amount of \$7,595.00, which represents the claim maintenance fee of \$155.00 per claim for the 2017 assessment year.

Please return the accounting advice confirmation for receipt and a BLM file-stamped copy of the affidavit to the undersigned. If further information is needed, please inform the undersigned so that we may comply within the time required by law.

Best Regards,

Chris Sumner, P.G., M.S.

Manager, Land & Surveying – Mining & Exploration

RECEIPT # 36/5272

Lhoist North America
P.O. Box 985004, Fort Worth, Texas 76185-5004
3700 Hulen Street, Fort Worth, Texas 76107
817.806.1654 direct
817.542.5134 cell
800.365.6724 toll-free
Chris.Sumner@Lhoist.com



AFTER RECORDING RETURN TO:

Mr. Chris Sumner, P.G., M.S. Chemical Lime Company P.O. Box 985004 Fort Worth, Texas 76185-5004

AFFIDAVIT EVIDENCE OF PAYMENT OF ANNUAL MAINTENANCE FEE FOR 2017 IN LIEU OF ASSESSMENT WORK

This will serve as a notice that the owner of the mining claims/or mill sites listed on Exhibit "A" attached, intends to continue to hold the claims and/or mill sites located in the County of Cochise, State of Arizona, in the mining year ending Sept. 1, 2017.

The annual maintenance fee of \$155.00 for each mining claim or mill site as required under the Omnibus Budget Reconciliation Act of 1993 will be mailed to the Arizona State Office of the BLM on or before September 1, 2016 in the form of a check in the amount of \$7,595.00 for the 49 claims/mill sites listed in the attached exhibit.

The owner of the mining claims/mill sites is:

Chemical Lime Company (Formerly Chemstar Lime Company) P.O. Box 985004 Fort Worth, Texas 76185-5004

The claims listed are held and claimed by the owner for the valuable mineral contained mereim

Dated this 13 day of July, 2016.

Chris Sunna, F.G., M.S. Manager, Land & Surveying Mining and Exploration

Chemical Lime Company

State of Texas County of Tarrant

Subscribed and sworn to before me This 13th day of July, 2016.

JOANN RUTH BOYLE ID #1813543-0 Ify Commission Expires December 02, 2018

Notary Public Ruth Boyle

DOUGLAS LODE CLAIMS

Sections 1 & 12, Township 24 South, Range 25 East Section 7, Township 24 South, Range 26 East G & S R M Cochise County, Arizona

Owner:

Chemical Lime Company (Formerly Chemstar Lime Company)

P.O. Box 985004

Fort Worth, TX 76185-5004

CLAIM NAME

BLM SERIAL NUMBER

Douglas Lode	1		AMC 326721
Douglas Lode	2		AMC 326722
Douglas Lode	3		AMC 326723
Douglas Lode	3A		AMC 331174
Douglas Lode	4		AMC 326724 ⁷
Douglas Lode	5		AMC 326725
Douglas Lode	6		AMC 326726
Douglas Lode	7		AMC 326727
Douglas Lode	8		AMC 326728
Douglas Lode	9		AMC 326729
Douglas Lode	10		AMC 326730 J
Douglas Lode	11		AMC 329405 —
Douglas Lode	12	* .	AMC 326732 7
Douglas Lode	13		AMC 326733
Douglas Lode	14		AMC 326734
Douglas Lode	15		AMC 326735

16 Claims

LIME HILL LODE CLAIMS

Sections 1, Township 24 South, Range 25 East G & S R A Cochise County, Arizona

Chemical Lime Company (Formerly Chemstar Lime Company)
P.O. Box 985004

Owner:

P.O. Box 985004

Fort Worth, TX 76185-5004

CLAIM NAME

BLM SERIAL NUMBER

LHL 1	AMC 331602
LHL 2	AMC 302834
LHL 3	AMC 302835
LHL 4	AMC 302836)

4 Claims

CEMETARY MILL SITE CLAIMS

Sections 1 & 12, Township 24 South, Range 26 East G & SR M & Cochise County, Arizona

Owner:

Chemical Lime Company (Formerly Chemstar Lime Company)

P.O. Box 985004

Fort Worth, TX 76185-500

CLAIM NAME

BLM SERIAL NUMBER

Cemetary

AMC 327294 -

1 Claim

EX	H'	IR	IT	"Δ "

DOUGLAS MILL SITE CLAIMS

BLM AT STATE GERICE

2016 JUL 26 A 8: 43

Sections 1 & 12, Township 24 South, Range 25 East Section 7, Township 24 South, Range 26 East G & S R M Cochise County, Arizona

Owner:

Chemical Lime Company (Formerly Chemstar Lime Company)

P.O. Box 985004

Fort Worth, TX 76185-5004

CLAIM NAME

BLM SERIAL NUMBER

Douglas Millsite	1 4 4 4 4	AMC 326736
Douglas Millsite	2	AMC 326737
Douglas Millsite	3	AMC 326738
Douglas Millsite	4	AMC 326739
Douglas Millsite	5	AMC 326740
Douglas Millsite	6	AMC 326741
Douglas Millsite	7	AMC 326742
Douglas Millsite	8	AMC 326743

8 CLAIMS

DOUGLAS PLANT PLACER CLAIMS

2016 JUL 26 A 8: 43

Sections 1 & 12, Township 24 South, Range 25 East Section 7, Township 24 South, Range 26 East G & S R M Cochise County, Arizona

Owner:

Chemical Lime Company (Formerly Chemstar Lime Company)

P.O. Box 985004

Fort Worth, TX 76185-5004

CLAIM NAME

BLM SERIAL NUMBER

Howard Sidney # 1	AMC 312580
Howard Sidney # 2	AMC 312581
Howard Sidney # 3	AMC 299902
Howard Sidney # 4	AMC 299903.
Howard Sidney # 5	AMC 295242 ⁷
Howard Sidney # 6	AMC 295243
Howard Sidney # 7	AMC 295244
Howard Sidney # 8	AMC 295245
Howard Sidney # 9	AMC 325955
Howard Sidney # 10	AMC 325956
Alison # 1	AMC 312579
Lisa # 1	AMC 312582
Meredith # 1	AMC 312676
Nancie # 1	AMC 312677
Susan # 1	AMC 312678 🌙
Susan # 2	AMC 325951 [¬]
Susan # 3	AMC 325952
Susan # 4	AMC 325953
Susan # 5	AMC 325954.
Tracy # 1	AMC 312679 —

20 Claims



P.O. Box 985004 Fort Worth, TX 76185 CERTIFIED MAIL



9414 7256 9904 2050 0446 (RETURN RECEIPT REQUESTED

Indulinal phologophical phologophical phologophical Bureau of Land Management RECORDS and TITLE SECTION ONE NORTH CENTRAL AVENUE STE 800 PHOENIX, AZ 85004-4427

BLOOK CONVED CFFICE CFFICE CFFICE CFFICE CFFICE A 8 42 PHOENIX ANIZONA

FIRST CLASS MAIL



<u>քինիկնիկիիիիկինիկին իննդներնին։</u>

U.S. POSTAGE. > PITNEY BOWES

4. 127 76 107 \$ 007.360

United States Department of the Interior Bureau of Land Management

Receipt

DIV OF LANDS, MINRLS & ENERGY ONE N CENTRAL AVE PHOENIX, AZ 85004 -4427 Phone: 602-417-9200

No:

3615272

1 Hone, 002-41

Date of Transaction: 07/27/2016

CUSTOMER:

LHOIST NORTH AMERICA INC

PO BOX 985004

Transaction #: 3718860

FORT WORTH,TX 76185-5004 US

LINE #	QTY	DESCRIPTION	REMARKS	UNIT PRICE	TOTAL
1	1.00		MAINT FEE 2017 - 49	- n/a -	7595.00
	TOTAL: \$7,595.0				

PAYMENT INFORMATION						
1	AMOUNT:	7595.00 POSTMARKED: 07/21/2016				
	TYPE:	CHECK	RECEIVED:	07/26/2016		
	CHECK NO: 2000314908					
		LHOIST NORTH AMERICA PO BOX 985004 FORT WORTH TX 76185-5004 US				

	REMARKS	
	KEWAKKS	<u></u>
11		

This receipt was generated by the automated BLM Collections and Billing System and is a paper representation of a portion of the official electronic record contained therein.



July 31, 2015

VIA CERTIFIED MAIL

Bureau of Land Management 1 North Central Avenue Ste 800 Phoenix, AZ 85004-4427 Attn: Records and Title Section

Re: 2016 Maintenance Fees

Please find enclosed Affidavits of Evidence of Payment for the 2016 assessment year.

The owner of the mining claims is Chemical Lime Company (Formerly Chemstar Lime Company) and the current mailing address is P.O. Box 985004; Fort Worth, Texas 76185-5004.

Also enclosed is our company check in the amount of \$7,595.00, which represents the claim maintenance fee of \$155.00 per claim for the 2016 assessment year.

Please return the accounting advice confirmation for receipt and a BLM file-stamped copy of the affidavit to the undersigned. If further information is needed, please inform the undersigned so that we may comply within the time required by law.

Best Regards,

Chris Sumner, P.G., M.S.

Manager, Land & Surveying – Mining & Exploration

BLM AZ STATE OFFICE

Lhoist North America

P.O. Box 985004, Fort Worth, Texas 76185-5004

3700 Hulen Street, Fort Worth, Texas 76107

817.806.1654 direct 817.542.5134 cell

800.365.6724 toll-free Chris.Sumner@Lhoist.com AUG 0 6 2015

RECEIPT # 3359377

AFTER RECORDING RETURN TO:

Mr. Chris Sumner, P.G., M.S. Chemical Lime Company P.O. Box 985004 Fort Worth, Texas 76185-5004

AFFIDAVIT EVIDENCE OF PAYMENT OF ANNUAL MAINTENANCE FEE FOR 2016 IN LIEU OF ASSESSMENT WORK

This will serve as a notice that the owner of the mining claims/or mill sites listed on Exhibit "A" attached, intends to continue to hold the claims and/or mill sites located in the County of Cochise, State of Arizona, in the mining year ending Sept. 1, 2016.

The annual maintenance fee of \$155.00 for each mining claim or mill site as required under the Omnibus Budget Reconciliation Act of 1993 will be mailed to the Arizona State Office of the BLM on or before September 1, 2015 in the form of a check in the amount of \$7,595.00 for the 49 claims/mill sites listed in the attached exhibit.

The owner of the mining claims/mill sites is:

Chemical Lime Company (Formerly Chemstar Lime Company) P.O. Box 985004 Fort Worth, Texas 76185-5004

The claims listed are held and claimed by the owner for the valuable mineral contained therein.

Dated this 23 day of July, 2015.

Chris Summer, P.G., M.S. Manager, Land & Surveying Mining and Exploration Chemical Lime Company State of Texas
County of Tarrant

Subscribed and sworn to before me This **23** day of July, 2015.

Notary Public

CARA ELISE BLACKSTONE
Notary Public, State of Texas
My Commission Expires
July 06, 2019

2015 AUG -4 P 3: 0:

CEMETARY MILL SITE CLAIMS

Sections 1 & 12, Township 24 South, Range 26 East G & S R M Cochise County, Arizona

Owner:

Chemical Lime Company (Formerly Chemstar Lime Company)

P.O. Box 985004

Fort Worth, TX 76185-500

CLAIM NAME

BLM SERIAL NUMBER

Cemetary

AMC 327294

1 Claim

BLM AZ STATE OFFICE

2015 AUG - 4 P 3: 0:

PHOENIX. ARIZONA

DOUGLAS LODE CLAIMS

Sections 1 & 12, Township 24 South, Range 25 East Section 7, Township 24 South, Range 26 East G & S R M Cochise County, Arizona

Owner:

Chemical Lime Company (Formerly Chemstar Lime Company)

P.O. Box 985004

Fort Worth, TX 76185-5004

CLAIM NAME

BLM SERIAL NUMBER

Douglas Lode	1	AMC 326721
Douglas Lode	2	AMC 326722
Douglas Lode	3	AMC 326723_
Douglas Lode	3A	AMC 331174-3
Douglas Lode	4	AMC 326724
Douglas Lode	5	AMC 326725
Douglas Lode	6	AMC 326726
Douglas Lode	7	AMC 326727
Douglas Lode	8	AMC 326728
Douglas Lode	9	AMC 326729
Douglas Lode	10	AMC 326730J
Douglas Lode	11	AMC 329405-J
Douglas Lode	12	AMC 3267327
Douglas Lode	13	AMC 326733
Douglas Lode	14	AMC 326734
Douglas Lode	15	AMC 326735 \
		4

16 Claims

BLM AZ STATE SEFICE
2015 AUG - 4 P 3: 03
PHOENIX. ARIZONA

DOUGLAS MILL SITE CLAIMS

Sections 1 & 12, Township 24 South, Range 25 East Section 7, Township 24 South, Range 26 East G & S R M Cochise County, Arizona

Owner:

Chemical Lime Company (Formerly Chemstar Lime Company)

P.O. Box 985004

Fort Worth, TX 76185-5004

CLAIM NAME	BLM SERIAL NUMBER
Douglas Millsite 1 Douglas Millsite 2 Douglas Millsite 3 Douglas Millsite 4 Douglas Millsite 5 Douglas Millsite 6 Douglas Millsite 7 Douglas Millsite 8	AMC 326736 AMC 326737 AMC 326738 AMC 326739 AMC 326740 AMC 326741 AMC 326742 AMC 326743

8 CLAIMS

PHOENIX. ARIZONA

DOUGLAS PLANT PLACER CLAIMS

Sections 1 & 12, Township 24 South, Range 25 East Section 7, Township 24 South, Range 26 East G & S R M Cochise County, Arizona

Owner:

Chemical Lime Company (Formerly Chemstar Lime Company)

P.O. Box 985004

Fort Worth, TX 76185-5004

CL	ΔI	М	N.	ΔΙ	M	E

BLM SERIAL NUMBER

Howard Sidney # 1	AMC 312580 ¹
Howard Sidney # 2	AMC 312581,
Howard Sidney # 3	AMC 299902 ⁷
Howard Sidney # 4	AMC 299903.
Howard Sidney # 5	AMC 295242 ⁷
Howard Sidney # 6	AMC 295243
Howard Sidney # 7	AMC 295244
Howard Sidney # 8	AMC 295245
Howard Sidney # 9	AMC 325955 ⁷
Howard Sidney # 10	AMC 325956
Alison # 1	AMC 312579 3
Lisa # 1	AMC 312582 →
Meredith # 1	AMC 312676 ⁷
Nancie # 1	AMC 312677
Susan # 1	AMC 312678」
Susan # 2	AMC 325951 ⁷
Susan # 3	AMC 325952
Susan # 4	AMC 325953
Susan # 5	AMC 325954
Tracy # 1	AMC 312679 -

20 Claims

BLM AZ STITE OFFICE
2015 AUG - 4 P 3: 03
PHOENIX. ARIZONA

LIME HILL LODE CLAIMS

Sections 1, Township 24 South, Range 25 East G & S R M Cochise County, Arizona

Owner:

Chemical Lime Company (Formerly Chemstar Lime Company)

P.O. Box 985004

Fort Worth, TX 76185-5004

BLM SERIAL NUMBER
AMC 331602 ∋
AMC 302834 ⁷
AMC 302835
AMC 302836

4 Claims

PHOENIX. ARIZONA

BLM AZ STATE OFFICE

United States Department of the Interior Bureau of Land Management

Receipt

LANDS/RECREATION & PLANNING ONE N CENTRAL AVE PHOENIX, AZ 85004 -2203 Phone: 602-417-9200

No:

3359377

Transaction #: 3457356
Date of Transaction: 08/05/2015

CUSTOMER:

LHOIST NORTH AMERICA INC
PO BOX 985004
FORT WORTH,TX 76185-5004 US

LINE #	QTY	DESCRIPTION	REMARKS	UNIT PRICE	TOTAL
1	1.00	,	MAINT FEE PYMNT (49) 2016	- n/a -	7595.00
TOTAL: \$7.					7,595.00

	PAYMENT INFORMATION						
1	AMOUNT:	7595.00	POSTMARKED:	07/31/2015			
	TYPE:	CHECK	RECEIVED:	08/04/2015			
	CHECK NO: 2000293476						
	NAME:	LHOIST NORTH AMERICA PO BOX 985004 FORT WORTH TX 76185-5004 US					

REMARKS	

This receipt was generated by the automated BLM Collections and Billing System and is a paper representation of a portion of the official electronic record contained therein.





P.O. Box 985004 Fort Worth, TX 76185



9414 7266 9904 2032 7720 73 RETURN RECEIPT REQUESTED

2015 AUG -4 P 3: 02

կրիվ։Արգիդիսիկիկիրիկիի բոխակվակ։ Bureau of Land Management 1 North Central Avenue Suite 800 Phoenix, AZ 85004-4427

PHOENIX: ARIZONA

FIRST CLASS MAIL

U.S. POSTAGE >> PITNEY BOWES



AMC299902 295242 Amc 326721

331602

325951 312676 312579

302812 327294

July 7, 2014

Bureau of Land Management 1 North Central Avenue Ste 800 Phoenix, AZ 85004-4427 Attn: Records and Title Section

Re: 2015 Maintenance Fees

Please find enclosed Affidavits of Evidence of Payment for the 2015 assessment year.

The owner of the mining claims is Chemical Lime Company (Formerly Chemstar Lime Company) and the current mailing address is P.O. Box 985004; Fort Worth, Texas 76185-5004.

Also enclosed is our company check in the amount of \$7,595.00, which represents the claim maintenance fee of \$155.00 per claim for the 2015 assessment year.

Please return the accounting advice confirmation for receipt and a BLM file-stamped copy of the affidavit to the undersigned. If further information is needed, please inform the undersigned so that we may comply within the time required by law.

Best Regards,

Chris Sumner, P.G., M.S.

Land Manager - Mining & Exploration

Lhoist North America

P.O. Box 985004, Fort Worth, Texas 76185-5004 3700 Hulen Street, Fort Worth, Texas 76107 817.806.1654 direct 817.542.5134 cell 800.365.6724 toll-free

Chris.Sumner@Lhoist.com

12572

AFTER RECORDING RETURN TO:

Mr. Chris Sumner, P.G., M.S. Chemical Lime Company P.O. Box 985004 Fort Worth, Texas 76185-5004

AFFIDAVIT EVIDENCE OF PAYMENT OF ANNUAL MAINTENANCE FEE FOR 2015 IN LIEU OF ASSESSMENT WORK

This will serve as a notice that the owner of the mining claims/or mill sites listed on Exhibit "A" attached, intends to continue to hold the claims and/or mill sites located in the County of Cochise, State of Arizona, in the mining year ending Sept. 1, 2015.

The annual maintenance fee of \$155.00 for each mining claim or mill site as required under the Omnibus Budget Reconciliation Act of 1993 will be mailed to the Arizona State Office of the BLM on or before September 2, 2014 in the form of a check in the amount of \$7,595.00 for the 49 claims/mill sites listed in the attached exhibit.

The owner of the mining claims/mill sites is:

Chemical Lime Company (Formerly Chemstar Lime Company) P.O. Box 985004 Fort Worth, Texas 76185-5004

The claims listed are held and claimed by the owner for the valuable mineral contained therein.

Dated this 10 day of July, 2014.

Chris Sumner, P.G., M.S.

Land Manager - Mining & Exploration

Mining and Exploration


Chemical Lime Company

State of Texas County of Tarrant

Subscribed and sworn to before me This $10^{\frac{-1}{2}}$ day of July, 2014.

Notary Public

Comm. Exp. 12/02/2014



HOENIX, ARIZONA

DOUGLAS LODE CLAIMS

Sections 1 & 12, Township 24 South, Range 25 East Section 7, Township 24 South, Range 26 East G & S R M Cochise County, Arizona

Owner:

Chemical Lime Company (Formerly Chemstar Lime Company)

P.O. Box 985004

Fort Worth, TX 76185-5004

CLAIM NAME

BLM SERIAL NUMBER

Douglas Lode	1	AMC 326721
Douglas Lode	2	AMC 326722
Douglas Lode	3	AMC 326723
Douglas Lode	3A	AMC 331174
Douglas Lode	4	AMC 326724
Douglas Lode	5	AMC 326725
Douglas Lode	6	AMC 326726
Douglas Lode	7	AMC 326727
Douglas Lode	8	AMC 326728
Douglas Lode	9	AMC 326729
Douglas Lode	10	AMC 326730
Douglas Lode	11	AMC 329405
Douglas Lode	12	AMC 326732
Douglas Lode	13	AMC 326733
Douglas Lode		AMC 326733 AMC 326734
Douglas Lode		AMC 326734 AMC 326735
0	· -	AIVIC 320/33

16 Claims

2014 JUL 21 P 3: 40

LIME HILL LODE CLAIMS

Sections 1, Township 24 South, Range 25 East G & S R M Cochise County, Arizona

Owner:

Chemical Lime Company (Formerly Chemstar Lime Company)

P.O. Box 985004

Fort Worth, TX 76185-5004

CLAIM NAME	BLM SERIAL NUMBER
LHL 1	AMC 331602
LHL 2	AMC 302834
LHL 3	AMC 302835
LHL 4	AMC 302836

4 Claims

2014 JUL 21 P 3: 40

CEMETARY MILL SITE CLAIMS

Sections 1 & 12, Township 24 South, Range 26 East G & S R M Cochise County, Arizona

Owner:

Chemical Lime Company (Formerly Chemstar Lime Company)

P.O. Box 985004

Fort Worth, TX 76185-500

CLAIM NAME

BLM SERIAL NUMBER

Cemetary

AMC 327294

1 Claim

ZOIN JUL 21 P 3: NO
PHOENIX. ARIZONA

DOUGLAS MILL SITE CLAIMS

Sections 1 & 12, Township 24 South, Range 25 East Section 7, Township 24 South, Range 26 East G & S R M Cochise County, Arizona

Owner:

Chemical Lime Company (Formerly Chemstar Lime Company)

P.O. Box 985004

Fort Worth, TX 76185-5004

CLAIM NA	ME		BLM SERI	AL NUN	IBER
Douglas Millsite		•	AMC 32673	6	
Douglas Millsite			AMC 32673	7	
Douglas Millsite			AMC 32673		
Douglas Millsite		•	AMC 32673	_	
Douglas Millsite	5	•	AMC 32674		
Douglas Millsite	6		AMC 32674	-	
Douglas Millsite			AMC 32674	*	
Douglas Millsite				_	
	·		AMC 326743		<u> </u>
		8 CLAIMS	THU CAN	2014 J	
			74		470 170
		•	· · · · · · · · · · · · · · · · · · ·	< ~	- 20E
				-	-
			2	<u>U</u>	:m
			î` C	D 3: 4	1
			-		
			3	~ =	ำ



DOUGLAS PLANT PLACER CLAIMS

Sections 1 & 12, Township 24 South, Range 25 East Section 7, Township 24 South, Range 26 East G & S R M Cochise County, Arizona

Owner:

Chemical Lime Company (Formerly Chemstar Lime Company)

P.O. Box 985004

Fort Worth, TX 76185-5004

CLAII	М	NA	M	E
-------	---	----	---	---

BLM SERIAL NUMBER

Howard Sidney # 1	AMC 312580
Howard Sidney # 2	AMC 312581
Howard Sidney # 3	AMC 299902
Howard Sidney # 4	AMC 299903
Howard Sidney # 5	AMC 295242
Howard Sidney # 6	AMC 295243
Howard Sidney # 7	AMC 295244
Howard Sidney # 8	AMC 295244
Howard Sidney # 9	AMC 325955
Howard Sidney # 10	AMC 325956
Alison # 1	AMC 312579
Lisa # 1	AMC 312579 AMC 312582
Meredith # 1	AMC 312382 AMC 312676
Nancie # 1	AMC 312676 AMC 312677
Susan # 1	AMC 312677 AMC 312678
Susan # 2	AMC 312678 AMC 325951
Susan # 3	
Susan # 4	AMC 325952
Susan # 5	AMC 325953
Tracy # 1	AMC 325954
ilady ii	AMC 312679

20 Claims

2014 JUL 21 P 3: 40
PHOENIX. ARIZONA

CERTIFIED MAIL



RECEIVED OFFICE

. 2014 JUL 21 P 3: 16.

PHOENIX. ARIZONA



7196 9008 9111 8355 7338

RETURN RECEIPT REQUESTED

երդահուրդիկան իրկրիկան իրկրիկան հանաան Bureau of Land Management
1 North Central Avenue
Suite 800
Phoenix, AZ 85004-4427



U.S. POSTAGE >> PITNEY BOWES

ZIP 76107 **\$ 006.69**⁰
02 1W
0001384349 JUL 18 2014

United States Department of the Interior Bureau of Land Management

LANDS/RECREATION & PLANNING ONE N CENTRAL AVE PHOENIX, AZ 85004 -2203 Phone: 602-417-9200



No:

3082572

Transaction #: 3173867
Date of Transaction: 07/22/2014

CUSTOMER:

CHEMICAL LIME COMPANY
PO BOX 985004
FORT WORTH,TX 76185-5004 US

LINE #	QTY	DESCRIPTION	REMARKS	UNIT PRICE	TOTAL
1	1.00	2 572 573 5 60 500 1 500 500 500 500 500 500 500 500	MAINT 2015/49	- n/a -	7595.00
			TOTA	AL: \$'	7,595.00

		PAYMENT INFORMATION		
1	AMOUNT:	7595.00	POSTMARKED:	07/18/2014
_	TYPE:	CHECK	RECEIVED:	07/21/2014
	CHECK NO:	2000268839		
	NAME:	LHOIST NORTH AMERICA PO BOX 985004 FORT WORTH TX 76185-5004 US		

REMARKS	

This receipt was generated by the automated BLM Collections and Billing System and is a paper representation of a portion of the official electronic record contained therein.

Rún Date: 07/24/14

DEPARTMENT OF THE INTEREST BUREAU OF LAND MANAGEMENT

Run Time: 11:02 AM

MINING CLAIMS

MC Customer Information - With Serial No. and Claim Name ACTIVE CLAIMS

Page 1 of 1

Admin State:

AZ

Geo State:

AZ

CHEMICAL LIME CO PO BOX 985004

FORT WORTH, TX 76185-5004

3082572

CUSTOMER ID: 13718

Serial No.	Claim Name/Number	Lead Serial No.	Disposition
- AMC295242	HS #5	AMC295242	ACTIVE
AMC295243	HS #6	AMC295242	ACTIVE
AMC295244	HS #7	AMC295242	ACTIVE
- AMC295245	HS #8	AMC295242	ACTIVE
AMC299902	HOWARD SIDNEY #3	AMC299902	ACTIVE
AMC299903	HOWARD SIDNEY #4	AMC299902	ACTIVE
AMC302834	LHL2	AMC302812	ACTIVE
AMC302835	L H L 3	AMC302812	ACTIVE
AMC302836	LHL4	AMC302812	ACTIVE
AMC312579	ALISON #1	AMC312579	ACTIVE
AMC312580	HOWARD SYDNEY #1	AMC312579	ACTIVE
AMC312581	HOWARD SYDNEY #2	AMC312579	ACTIVE
- AMC312582	LISA #1	AMC312579	ACTIVE
— AMC312676	MEREDITH #1	AMC312676	ACTIVE
AMC312677	NANCIE #1	AMC312676	ACTIVE
AMC312678	SUSAN #1	AMC312676	ACTIVE
AMC312679	TRACY #1	AMC312676	ACTIVE
- AMC325951	SUSAN 2	AMC325951	ACTIVE
AMC325952	SUSAN 3	AMC325951	ACTIVE
AMC325953	SUSAN 4	AMC325951	ACTIVE
AMC325954	SUSAN 5	AMC325951	ACTIVE
AMC325955	HS 9	AMC325951	ACTIVE
- AMC325956	HS 10	AMC325951	ACTIVE
AMC326721	DOUGLAS LODE 1	AMC326721	ACTIVE
AMC326722	DOUGLAS LODE 2	AMC326721	ACTIVE
AMC326723	DOUGLAS LODE 3	AMC326721	ACTIVE
AMC326724	DOUGLAS LODE 4	AMC326721	ACTIVE
AMC326725	DOUGLAS LODE 5	AMC326721	ACTIVE
AMC326726	DOUGLAS LODE 6	AMC326721	ACTIVE
AMC326727	DOUGLAS LODE 7	AMC326721	ACTIVE
AMC326728	DOUGLAS LODE 8	AMC326721	ACTIVE
AMC326729	DOUGLAS LODE 9	AMC326721	ACTIVE
AMC326730	DOUGLAS LODE 10	AMC326721	ACTIVE
AMC326732	DOUGLAS LODE 12	AMC326721	ACTIVE
AMC326733	DOUGLAS LODE 13	AMC326721	ACTIVE
AMC326734	DOUGLAS LODE 14	AMC326721	ACTIVE
AMC326735	DOUGLAS LODE 15	AMC326721	ACTIVE
AMC326736	DOUGLAS MILL SITE 1	AMC326721	ACTIVE
AMC326737	DOUGLAS MILL SITE 2	AMC326721	ACTIVE
AMC326738	DOUGLAS MILL SITE 3	AMC326721	ACTIVE
AMC326739	DOUGLAS MILL SITE 4	AMC326721	ACTIVE
AMC326740	DOUGLAS MILL SITE 5	AMC326721	ACTIVE
AMC326741	DOUGLAS MILL SITE 6	AMC326721	ACTIVE
AMC326742	DOUGLAS MILL SITE 7	AMC326721	ACTIVE
AMC326743	DOUGLAS MILL SITE 8	AMC326721	ACTIVE
AMC327294	CEMETERY	AMC327294	ACTIVE
AMC329405	DOUGLAS LODE 11	AMC329405	ACTIVE
- AMC331174	DOUGLAS LODE 3A	AMC331174	ACTIVE
- AMC331602	LHL 1	AMC331602	ACTIVE
Number of ACTIVI	3 Cases: 49		



July 1, 2013

HMC 295242

HMC 299902

HMC 302812

HMC 312579

HMC 312674

HMC 32575)

HMC 326721

VIA CERTIFIED MAIL

Bureau of Land Management 1 North Central Avenue Ste 800 Phoenix, AZ 85004-4427 Attn: Records and Title Section Amc 327294 Amc 329405 Amc 331174 Amc 331602

Re: 2014 Maintenance Fees

Please find enclosed Affidavits of Evidence of Payment for the 2014 assessment year.

The owner of the mining claims is Chemical Lime Company (Formerly Chemstar Lime Company) and the current mailing address is P.O. Box 985004; Fort Worth, Texas 76185-5004.

Also enclosed is our company check in the amount of \$ 6860.00, which represents the claim maintenance fee of \$140.00 per claim for the 2014 assessment year.

Please return the accounting advice confirmation for receipt and a BLM file-stamped copy of the affidavit to the undersigned. If further information is needed, please inform the undersigned so that we may comply within the time required by law.

Best Regards.

Chris Sumner, P.G., M.S. Land Manager – Mining & Exploration

ploration NO. OF CLAIMS

AMOUNT RECEIPT NO.

NIT.

* RLM-ASO**

Lhoist North America

P.O. Box 985004, Fort Worth, Texas 76185-5004 3700 Hulen Street, Fort Worth, Texas 76107 817.806.1654 direct 817.542.5134 cell 800.365.6724 toll-free Chris.Sumner@Lhoist.com

DEPARTMENT OF THE INTERIOR BUREAU OF LAND MANAGEMENT MINING CLAIMS

Customer Information - WITH Serial No. and Claim Name

ACTIVE CLAIMS

Run Date: 07/02/2013 08:50 AM

Page 1 of 2

Admin State: AZ Geo State: AZ

CHEMICAL LIME CO

PO BOX 985004

FORT WORTH, TX 76185-5004

CUSTOMER ID: 13718

Serial No.	Claim Name/Number	Lead Serial No.	Disposition	
AMC295242	HS #5	AMC295242	ACTIVE	
AMC295243	HS #6	AMC295242	ACTIVE	
AMC295244	HS #7	AMC295242	ACTIVE	
AMC295245	HS #8	AMC295242	ACTIVE	
AMC299902	HOWARD SIDNEY #3	AMC299902	ACTIVE	
AMC299903	HOWARD SIDNEY #4	AMC299902	ACTIVE	
AMC302834	L H L 2	AMC302812	ACTIVE	
AMC302835	L H L 3	AMC302812	ACTIVE	
AMC302836	L H L 4	AMC302812	ACTIVE	
AMC312579	ALISON #1	AMC312579	ACTIVE	
AMC312580	HOWARD SYDNEY #1	AMC312579	ACTIVE	
AMC312581	HOWARD SYDNEY #2	AMC312579	ACTIVE	
AMC312582	LISA #1	AMC312579	ACTIVE	
AMC312676	MEREDITH #1	AMC312676	ACTIVE	
AMC312677	NANCIE #1	AMC312676	ACTIVE	
AMC312678	SUSAN #1	AMC312676	ACTIVE	
AMC312679	TRACY #1	AMC312676	ACTIVE	
AMC325951	SUSAN 2	AMC325951	ACTIVE	
AMC325952	SUSAN 3	AMC325951	ACTIVE	
AMC325953	SUSAN 4	AMC325951	ACTIVE	
AMC325954	SUSAN 5	AMC325951	ACTIVE	
AMC325955	" HS 9	AMC325951	ACTIVE	
AMC325956	HS 10	AMC325951	ACTIVE	
AMC326721	DOUGLAS LODE 1	AMC326721	ACTIVE	part Part
AMC326722	DOUGLAS LODE 2	AMC326721	ACTIVE	50
AMC326723	DOUGLAS LODE 3	AMC326721	ACTIVE	Street
AMC326724	DOUGLAS LODE 4	AMC326721	ACTIVE	
AMC326725	DOUGLAS LODE 5	AMC326721	ACTIVE	ൂറ
AMC326726	DOUGLAS LODE 6	AMC326721	ACTIVE	
AMC326727	DOUGLAS LODE 7	AMC326721	ACTIVE	1 173
AMC326728	DOUGLAS LODE 8	AMC326721	ACTIVE 2	
AMC326729	DOUGLAS LODE 9	AMC326721	ACTIVE 😅 😥	Salar Sala Sala
AMC326730	DOUGLAS LODE 10	AMC326721	A CHITTING	္ဌ
AMC326732	DOUGLAS LODE 12	AMC326721	ACTIVE	
AMC326733	DOUGLAS LODE 13	AMC326721	ACTIVE	
AMC326734	DOUGLAS LODE 14	AMC326721	ACTIVE	
AMC326735	DOUGLAS LODE 15	AMC326721	ACTIVE	
AMC326736	DOUGLAS MILL SITE 1	AMC326721	ACTIVE	
AMC326737	DOUGLAS MILL SITE 2	AMC326721	ACTIVE	
AMC326738	DOUGLAS MILL SITE 3	AMC326721	ACTIVE	
AMC326739	DOUGLAS MILL SITE 4	AMC326721	ACTIVE	
AMC326740	DOUGLAS MILL SITE 5	AMC326721	ACTIVE	
AMC326741	DOUGLAS MILL SITE 6	AMC326721	ACTIVE	

NO WARRANTY IS MADE BY BLM FOR USE OF THE DATA FOR PURPOSES NOT INTENDED BY BLM

AFTER RECORDING RETURN TO:

Mr. Chris Sumner, P.G., M.S. Chemical Lime Company P.O. Box 985004 Fort Worth, Texas 76185-5004

AFFIDAVIT EVIDENCE OF PAYMENT OF ANNUAL MAINTENANCE FEE FOR 2014 IN LIEU OF ASSESSMENT WORK

This will serve as a notice that the owner of the mining claims/or mill sites listed on Exhibit "A" attached, intends to continue to hold the claims and/or mill sites located in the County of Cochise, State of Arizona, in the mining year ending Sept. 1, 2014.

The annual maintenance fee of \$140.00 for each mining claim or mill site as required under the Omnibus Budget Reconciliation Act of 1993 will be mailed to the Arizona State Office of the BLM on or before September 1, 2013 in the form of a check in the amount of \$6860.00 for the 49 claims/mill sites listed in the attached exhibit.

The owner of the mining claims/mill sites is:

Chemical Lime Company (Formerly Chemstar Lime Company) P.O. Box 985004 Fort Worth, Texas 76185-5004

The claims listed are held and claimed by the owner for the valuable mineral contained therein.

Dated this 1ST day of July, 2013.

Chris Sumner, P.G., M.S.

Land Manager – Mining & Exploration

Mining and Exploration

Chemical Lime Company

State of Texas

County of Tarrant

Subscribed and sworn to before me this 2rd day of July, 2013.

Notary Public

RITA BEACHY My Commission Expires April 28, 2016

DEPARTMENT OF THE INTERIOR BUREAU OF LAND MANAGEMENT MINING CLAIMS

Customer Information - WITH Serial No. and Claim Name

ACTIVE CLAIMS

Run Date: 07/02/2013 08:50 AM

Page 2 of 2

Serial No.	Claim Name/Number	Lead Serial No.	Disposition	
AMC326742	DOUGLAS MILL SITE 7	AMC326721	ACTIVE	
AMC326743	DOUGLAS MILL SITE 8	AMC326721	ACTIVE	
AMC327294	CEMETERY	AMC327294	ACTIVE	
AMC329405	DOUGLAS LODE 11	AMC329405	ACTIVE	
AMC331174	DOUGLAS LODE 3A	AMC331174	ACTIVE	
AMC331602	LHL 1	AMC331602	ACTIVE	
Number of ACTIVE c	ases: 49			

DOUGLAS LODE CLAIMS

Sections 1 & 12, Township 24 South, Range 25 East Section 7, Township 24 South, Range 26 East G & S R M Cochise County, Arizona

Owner:

Chemical Lime Company (Formerly Chemstar Lime Company)

P.O. Box 985004

Fort Worth, TX 76185-5004

CLAIM NAME	BLM SERIAL NUMBER
Douglas Lode 1	AMC 326721
Douglas Lode 2	AMC 326722
Douglas Lode 3	AMC 326723
Douglas Lode 3A	AMC 331174
Douglas Lode 4	AMC 326724
Douglas Lode 5	AMC 326725
Douglas Lode 6	AMC 326726
Douglas Lode 7	AMC 326727
Douglas Lode 8	AMC 326728
Douglas Lode 9	AMC 326729
Douglas Lode 10	AMC 326730
Douglas Lode 11	AMC 329405
Douglas Lode 12	AMC 326732
Douglas Lode 13	AMC 326733
Douglas Lode 14	AMC 326734
Douglas Lode 15	AMC 326735

16 Claims

RECEIVED
BUT AT STEEL 2: 25
200 JUL 15 FM 2: 25

LIME HILL LODE CLAIMS

Sections 1, Township 24 South, Range 25 East G & S R M Cochise County, Arizona

Owner:

Chemical Lime Company (Formerly Chemstar Lime Company)

P.O. Box 985004

Fort Worth, TX 76185-5004

CLAIM NAME	BLM SERIAL NUMBER
LHL 1 LHL 2	AMC 331602 AMC 302834
LHL 3	AMC 302835
LHL 4	AMC 302836

4 Claims

DOUGLAS MILL SITE CLAIMS

Sections 1 & 12, Township 24 South, Range 25 East Section 7, Township 24 South, Range 26 East G & S R M Cochise County, Arizona

Owner:

Chemical Lime Company (Formerly Chemstar Lime Company)

P.O. Box 985004

Fort Worth, TX 76185-5004

CLAIM NAME	BLM SERIAL NUMBER
Douglas Millsite 1	AMC 326736
Douglas Millsite 2	AMC 326737
Douglas Millsite 3	AMC 326738
Douglas Millsite 4	AMC 326739
Douglas Millsite 5	AMC 326740
Douglas Millsite 6	AMC 326741
Douglas Millsite 7	AMC 326742
Douglas Millsite 8	AMC 326743

8 CLAIMS

CEMETARY MILL SITE CLAIMS

Sections 1 & 12, Township 24 South, Range 26 East G & S R M Cochise County, Arizona

Owner:

Chemical Lime Company (Formerly Chemstar Lime Company)

P.O. Box 985004

Fort Worth, TX 76185-500

CLAIM NAME

BLM SERIAL NUMBER

Cemetary

AMC 327294

1 Claim

DOUGLAS PLANT PLACER CLAIMS

Sections 1 & 12, Township 24 South, Range 25 East Section 7, Township 24 South, Range 26 East G & S R M Cochise County, Arizona

Owner:

Chemical Lime Company (Formerly Chemstar Lime Company)

P.O. Box 985004

Fort Worth, TX 76185-5004

CLAIM NAME

BLM SERIAL NUMBER

Howard Sidney # 1	AMC 312580
Howard Sidney # 2	AMC 312581
Howard Sidney # 3	AMC 299902
Howard Sidney # 4	AMC 299903
Howard Sidney # 5	AMC 295242
Howard Sidney # 6	AMC 295243
Howard Sidney # 7	AMC 295244
Howard Sidney # 8	AMC 295245
Howard Sidney # 9	AMC 325955
Howard Sidney # 10	AMC 325956
Alison # 1	AMC 312579
Lisa # 1	AMC 312582
Meredith # 1	AMC 312676
Nancie # 1	AMC 312677
Susan # 1	AMC 312678
Susan # 2	AMC 325951
Susan # 3	AMC 325952
Susan # 4	AMC 325953
Susan # 5	AMC 325954
Tracy # 1	AMC 312679
· · · · · · · · · · · · · · · · · · ·	,O 012070

20 Claims





7160 3901 9848 3349 0379

RETURN RECEIPT REQUESTED
RETURN RECEIPT REQUESTED

CERTIFIED MAII

P.O. Box 985004 Ft. Worth, Texas 76185-5004



BLM AZ STATE OFFICE

LLHHLLHIM tim tim manners.....

FIRST CLASS MAIL

Thank you for using Return Receipt Service

T.

RETURN RECEIPT REQUESTED
USPS MAIL CARRIER
DETACH ALONG PERFORATION

Thank you for using Return Receipt Service

WALZ Certified Mailer™ 1-800-882-3811 www.walzpostal.com

United States Department of the Interior Bureau of Land Management

Receipt

LANDS/RECREATION & PLANNING ONE N CENTRAL AVE PHOENIX, AZ 85004 -2203

No:

2833352

Phone: 602-417-9200

Transaction #: 2918829

Date of Transaction: 07/16/2013

CUSTOMER:

LHOIST NORTH AMERICA INC

PO BOX 985004

FORT WORTH,TX 76185-5004 US

LINE #	QTY	DESCRIPTION	REMARKS	UNIT PRICE	TOTAL
1	1.00	· · · · · · · · · · · · · · · · · ·	MAINT FEE PYMNT (49) 2014	- n/a -	6860.00
			TOT	AT. S	5.860.00

PAYMENT INFORMATION				
1	AMOUNT:	6860.00	POSTMARKED:	07/12/2013
	TYPE:	CHECK	RECEIVED:	07/15/2013
	CHECK NO:	2000243734	•	
:	NAME:	LHOIST NORTH AMERICA PO BOX 985004 FORT WORTH TX 76185-5004 US		

PEMARKS	
L	
	

This receipt was generated by the automated BLM Collections and Billing System and is a paper representation of a portion of the official electronic record contained therein.

Lead File #5

AMC 395842

AMC 399902

AMC 302812

AMC 312579

AMC 312676

AMC 325951

AMC 326721

AMC 327494

AMC 329405

AMC 331174

CERTIFICONAL

SLhoist North America
Lhoist Group

Lhoist North America Mining & Exploration - Land 3700 Hulen Street Fort Worth, TX 76107



02 1M \$ 06.150 000 4281 438 JUL 20 2012 MAILED FROM ZIPCODE 78107

RETURN RECEIPT REQUESTED

llululullullululululululululul Dweau of Land Management Arizonas One North Central Avenue Suite 800 Phoenix, AZ 85004-4427

RECEIVED RECEIVED AZ STATE OFFICE 2012 JUL 23 P 2: 13 PHOENIX, ARIZONA

FIRST CLASS MAIL



July 10, 2012

VIA CERTIFIED MAIL

Bureau of Land Management 1 North Central Avenue Ste 800 Phoenix, AZ 85004-4427 Attn: Records and Title Section

Re: 2013 Maintenance Fees

Please find enclosed Affidavits of Evidence of Payment for the 2013 assessment year.

The owner of the mining claims is Chemical Lime Company (Formerly Chemstar Lime Company) and the current mailing address is P.O. Box 985004; Fort Worth, Texas 76185-5004.

Also enclosed is our company check in the amount of \$ 6860.00, which represents the claim maintenance fee of \$140.00 per claim for the 2013 assessment year.

Please return the accounting advice confirmation for receipt and a BLM file-stamped copy of the affidavit to the undersigned. If further information is needed, please inform the undersigned so that we may comply within the time required by law.

Best Regards,

Chris Sumner, P.G., M.S.

Land Manager - Mining & Exploration

NO. OF CLAIMS

AMOUNT RECEIPT NO.

INIT.

** BLM-ASO**

HOENIX, ARIZON

RECEIVED RLM AZ STATE OFFI

Lhoist North America

Chris.Sumner@Lhoist.com

P.O. Box 985004, Fort Worth, Texas 76185-5004 3700 Hulen Street, Fort Worth, Texas 76107 817.806.1654 direct 817.542.5134 cell 800.365.6724 toll-free 8/16/2012 7 ENTERED INTO COMPUTER



Mr. Chris Sumner, P.G., M.S. Chemical Lime Company P.O. Box 985004 Fort Worth, Texas 76185-5004

AFFIDAVIT EVIDENCE OF PAYMENT OF ANNUAL MAINTENANCE FEE FOR 2013 IN LIEU OF ASSESSMENT WORK

This will serve as a notice that the owner of the mining claims/or mill sites listed on Exhibit "A" attached, intends to continue to hold the claims and/or mill sites located in the County of Cochise. State of Arizona, in the mining year ending Sept. 1, 2013.

The annual maintenance fee of \$140.00 for each mining claim or mill site as required under the Omnibus Budget Reconciliation Act of 1993 will be mailed to the Arizona State Office of the BLM on or before August 25, 2012 in the form of a check in the amount of \$6860.00 for the 49 claims/mill sites listed in the attached exhibit.

The owner of the mining claims/mill sites is:

Chemical Lime Company (Formerly Chemstar Lime Company) P.O. Box 985004 Fort Worth, Texas 76185-5004

The claims listed are held and claimed by the owner for the valuable mineral contained therein.

Dated this 10th day of July, 2012.

Chris Sumner, P.G., M.S.

Land Manager – Mining & Exploration

Mining and Exploration

Chemical Lime Company

State of Texas County of Tarrant

Subscribed and sworn to before me day of _

Notary Public

RITA BEACHY My Commission Expires April 28, 2016





CEMETARY MILLSITE CLAIMS

Sections 1 & 12, Township 24 South, Range 26 East G & S R M Cochise County, Arizona

Owner:

Chemical Lime Company (Formerly Chemstar Lime Company)

P.O. Box 985004

Fort Worth, TX 76185-500

CLAIM NAME

BLM SERIAL NUMBER

Cemetary

AMC 327294

1 Claim

RECEIVED
BLM AZ STATE OFFICE
1012 JUL 23 P 2: 14





LIME HILL LODE CLAIMS

Sections 1, Township 24 South, Range 25 East G & S R M Cochise County, Arizona

Owner:

Chemical Lime Company (Formerly Chemstar Lime Company)

P.O. Box 985004

Fort Worth, TX 76185-5004

CLAIM NAME	BLM SERIAL NUMBER
LHL 1	AMC 331602
LHL 2	AMC 302834
LHL 3	AMC 302835
LHL 4	AMC 302836

4 Claims

2012 JUL 23 P 2: 11

BLM AZ STATE OFFICE





DOUGLAS PLANT PLACER CLAIMS

Sections 1 & 12, Township 24 South, Range 25 East Section 7, Township 24 South, Range 26 East G & S R M Cochise County, Arizona

Owner:

Chemical Lime Company (Formerly Chemstar Lime Company)

P.O. Box 985004

Fort Worth, TX 76185-5004

CLAIM NAME	BLM SERIAL NUME	JER
Howard Sidney # 1	AMC 312580	
Howard Sidney # 2	AMC 312581	

Howard Sidney # 2	AMC 312581
Howard Sidney # 3	AMC 299902
Howard Sidney # 4	AMC 299903
Howard Sidney # 5	AMC 295242
Howard Sidney # 6	AMC 295243
Howard Sidney # 7	AMC 295244
Howard Sidney # 8	AMC 295245
Howard Sidney # 9	AMC 325955
Howard Sidney # 10	AMC 325956
Alison # 1	AMC 312579
Lisa # 1	AMC 312582
Maradith # 1	AMC 312676

Meredith # 1 AMC 312676 Nancie #1 AMC 312677 Susan #1 AMC 312678 Susan #2 AMC 325951 Susan #3 AMC 325952

Susan #4 AMC 325953 Susan #5 AMC 325954

AMC 312679HOENIX, ARIZONA Tracy #1

20 Claims



DOUGLAS MILLSITE CLAIMS

Sections 1 & 12, Township 24 South, Range 25 East Section 7, Township 24 South, Range 26 East G & S R M Cochise County, Arizona

Owner:

Chemical Lime Company (Formerly Chemstar Lime Company)

P.O. Box 985004

Fort Worth, TX 76185-5004

CLAIM NAME	BLM SERIAL NUMBER
Douglas Millsite 1	AMC 326736
Douglas Millsite 2	AMC 326737
Douglas Millsite 3	AMC 326738
Douglas Millsite 4	AMC 326739
Douglas Millsite 5	AMC 326740
Douglas Millsite 6	AMC 326741
Douglas Millsite 7	AMC 326742
Douglas Millsite 8	AMC 326743

8 CLAIMS

DIL JUL 23 P 2: 10
PHOENIX. ARIZOHA



DOUGLAS LODE CLAIMS

Sections 1 & 12, Township 24 South, Range 25 East Section 7, Township 24 South, Range 26 East G & S R M Cochise County, Arizona

Owner:

Chemical Lime Company (Formerly Chemstar Lime Company)

P.O. Box 985004

Fort Worth, TX 76185-5004

CLAIM NAME		BLM SERIAL NUMBER
Douglas Lode 1		AMC 326721
Douglas Lode 2		AMC 326722
Douglas Lode 3		AMC 326723
Douglas Lode 3A	•	AMC 331174
Douglas Lode 4	•	AMC 326724
Douglas Lode 5		AMC 326725
Douglas Lode 6		AMC 326726
Douglas Lode 7		AMC 326727
Douglas Lode 8		AMC 326728
Douglas Lode 9		AMC 326729
Douglas Lode 10		AMC 326730
Douglas Lode 11		AMC 329405
Douglas Lode 12		AMC 326732
Douglas Lode 13		AMC 326733
Douglas Lode 14	•	AMC 326734
Douglas Lode 15		AMC 326735
	16 Claims	2012 PHC

RECEIVED

MAT STATE DEFICE

MIN JUL 23 P 2: 14





United States Department of the Interior Bureau of Land Management

LANDS/RECREATION & PLANNING ONE N CENTRAL AVE PHOENIX, AZ 85004 -2203 Phone: 602-417-9200 Receipt

No:

2614386

Transaction #: 2694619 Date of Transaction: 07/24/2012	
	CUSTOMER:
LHOIST NORTH AMERICA INC 3700 HULEN ST FORT WORTH,TX 76107-6816 US	

LINE #	QTY	DESCRIPTION	REMARKS	UNIT PRICE	TOTAL
1	1.00	III TO TO THE PROPERTY OF THE PARTY OF THE P	MAINT FEE PYMNT (49) 2013	- n/a -	6860.00
TOTAL: \$6,860.00					

PAYMENT INFORMATION						
1	AMOUNT:	6860.00	POSTMARKED: 07/20/20	12		
	TYPE:	CHECK	RECEIVED: 07/23/20	12		
	CHECK NO:	2000221480				
		LHOIST NORTH AMERICA PO BOX 985004 FORT WORTH TX 76185 US				

REMARKS	

This receipt was generated by the automated BLM Collections and Billing System and is a paper representation of a portion of the official electronic record contained therein.



August 1, 2011

331174

Bureau of Land Management 1 North Central Avenue Ste 800 Phoenix, AZ 85004-4427 Attn: Records and Title Section

Re: 2012 Maintenance Fees

Please find enclosed Affidavits of Evidence of Payment for the 2012 assessment year.

The owner of the mining claims is Chemical Lime Company (Formerly Chemstar Lime Company) and the current mailing address is P.O. Box 985004; Fort Worth, Texas 76185-5004.

Also enclosed is our company check in the amount of \$ 6860.00, which represents the claim maintenance fee of \$140.00 per claim for the 2012 assessment year.

Please return the accounting advice confirmation for receipt and a BLM file-stamped copy of the affidavit to the undersigned. If further information is needed, please inform the undersigned so that we may comply within the time required by law.

Best Regards,

ENTERED INTO COMPUTER
SEP 12 2011 PB

Chris Sumner, P.G., M.S. Land Manager – Mining & Exploration

AMC-327294

Lhoist North America

P.O. Box 985004, Fort Worth, Texas 76185-5004 3700 Hulen Street, Fort Worth, Texas 76107 817.806.1654 direct 817.542.5134 cell 800.365.6724 toll-free Chris.Sumner@Lhoist.com NO. OF CLAIMS

AMOUNT

RECEIPT NO.

NIT.

** BLM-ASO**

FILEI

Linda Edwards, Administrative Asst. – Mining & Exploration 817.806.1621 direct

	CHECK VO	UCHER		
PAY TO:				
Bureau of Land Management		Vendor# 32251	US02	
ADDRESS:				
1 North CentralAvenue, Ste 800), Phoenix, AZ 85004-4427			
IF CHECK IS NOT TO BE MAILED DIRECTLY TO PAYEE, COMPLETE THIS SECTION	СНЕСК ТО:		LOCATION:	
	Linda Edwards		Mining & Exploration	
DE DE	ΓAIL	CHARGE TO ACCT #	AMOUNT	
Annual Assessment Payments-	Douglas	US02-US99DGGE0-61020000	\$6,860.00	
\$140 per claim: \$140 x 49 = \$68	860		9	
	49	\$140	, I = 1	
		TOTAL	\$6,860.00	
REQUESTED BY:	SIGNATURE		DATE	
	Linda Edwards		8/1/2011	
	SIGNATURE		DATE	
APPROVED BY:	Chris Sumner		8/1/2011	
ALL NOVED DI.	SIGNATURE		DATE	
		,		

to KA

2011 SEP -8 A 8: 13
PHOENIX, ARIZONA
TIMELY FILED

RECEIVED BLM AZ STATE OFFICE





7160 3901 9848 3349 0560

RETURN RECEIPT REQUESTED RETURN RECEIPT REQUESTED

Lhoist North America Mining & Exploration Dept. 3700 Hulen Street Fort Worth, TX 76107

> Ste. 800 Phoenix, AZ 85004-4427



August 1, 2011

VIA CERTIFIED MAIL

Bureau of Land Management 1 North Central Avenue Ste 800 Phoenix, AZ 85004-4427 Attn: Records and Title Section

Re: 2012 Maintenance Fees

Please find enclosed Affidavits of Evidence of Payment for the 2012 assessment year.

The owner of the mining claims is Chemical Lime Company (Formerly Chemstar Lime Company) and the current mailing address is P.O. Box 985004; Fort Worth, Texas 76185-5004.

Also enclosed is our company check in the amount of \$ 6860.00, which represents the claim maintenance fee of \$140.00 per claim for the 2012 assessment year.

Please return the accounting advice confirmation for receipt and a BLM file-stamped copy of the affidavit to the undersigned. If further information is needed, please inform the undersigned so that we may comply within the time required by law.

LIMELY FILED

Best Regards,

Chris Sumner, P.G., M.S.

Land Manager – Mining & Exploration

3700 Hulen Street, Fort Worth, Texas 76107 817.806.1654 direct 817.542.5134 cell 800.365.6724 toll-free Chris.Sumner@Lhoist.com

Lhoist North America P.O. Box 985004, Fort Worth, Texas 76185-5004



FAX

TO:

Arizona BLM - Mining Claims Division

FROM: Chris Sumner

DATE:

September 9, 2011

Re:

Missing Exhibit to Annual Mining Claim Maintenance

Attached with this FAX are the missing exhibits that were to accompany the 2011 Annual Mining Claim payment. The exhibits were mistakenly mailed to the County Recorders Office.

Please call or email with any questions or comments.

Best Regards,

Chris Sumner, P.G., M.S.

Land Manager - Mining & Exploration

Lhoist North America

P.O. Box 985004, Fort Worth, Texas 76185-5004 3700 Hulen Street, Fort Worth, Texas 76107 817.806.1654 direct 817.542.5134 cell 800.365.6724 toll-free Chris.Sumner@Lhoist.com

Linda Edwards, Administrative Asst. - Mining & Exploration 817.806.1621 direct

AMC 326721

EXHIBIT "A"

DOUGLAS MILLSITE CLAIMS

Sections 1 & 12, Township 24 South, Range 25 East Section 7, Township 24 South, Range 26 East G & S R M Cochise County, Arizona

Owner:

Chemical Lime Company (Formerly Chemstar Lime Company)

P.O. Box 985004

Fort Worth, TX 75185-5004

CLAIM NAME	BLM SERIAL NUMBER
Douglas Millsite 1	AMC 326736
Douglas Millsite 2	AMC 326737
Douglas Millsite 3	AMC 326738
Douglas Millsite 4	AMC 326739
Douglas Millsite 5	AMC 326740
Douglas Millsite 6	AMC 326741
Douglas Millsite 7	AMC 326742
Douglas Millsite 8	AMC 326743

8 CLAIMS

ENTERED INTO COMPUTER

SEP 12 2011 QB

NECHIVED

NECHIVED

NECHIVED

NECHIVED

NECHIVED

AMC 326721 331174 329405

DOUGLAS LODE CLAIMS

Sections 1 & 12, Township 24 South, Range 25 East Section 7, Township 24 South, Range 26 East G & S R M Cochise County, Arizona

Owner:

Chemical Lime Company (Formerly Chemstar Lime Company)

P.O. Box 985004

Fort Worth, TX 75185-5004

CL	AI	M	N	MA	F
\sim L		225	147	-6141	t

BLM SERIAL NUMBER

Douglas Lode	1	AMC 326721
Douglas Lode	2	AMC 326722
Douglas Lode	3	AMC 326723
Douglas Lode	3A	AMC 331174
Douglas Lode	4	AMC 326724
Douglas Lode	5	AMC 326725
Douglas Lode	6	AMC 326726
Douglas Lode	7	AMC 326727
Douglas Lode	8	AMC 326728
Douglas Lode	9	AMC 326729
Douglas Lode	10	AMC 326730
Douglas Lode	11	AMC 329405
Douglas Lode		AMC 326732
Douglas Lode	13	AMC 326733
Douglas Lode		AMC 326734
Douglas Lode		AMC 326735
	. •	AIVIC 320733

16 Claims

ENTERED INTO COMPUTER
SEP 12 2011 QB

RECEIVED
RECEIVED
2011 SEP -9 A 10: 59

312579 312676 325951 299902

DOUGLAS PLANT PLACER CLAIMS

Sections 1 & 12, Township 24 South, Range 25 East Section 7, Township 24 South, Range 26 East G & S R M Cochise County, Arizona

Owner:

Chemical Lime Company (Formerly Chemstar Lime Company)

P.O. Box 985004

Fort Worth, TX 75185-5004

\sim 1	Al	ĸ	Æ	N.	A	Ħ.	Æ	
CL	MI.	И	/1	N	м	IV.	Ш	

BLM SERIAL NUMBER

Howard Sidney # 7 Howard Sidney # 8 Howard Sidney # 9 Howard Sidney # 10 Alison # 1 Lisa # 1 Meredith # 1 Nancie # 1 Susan # 1 Susan # 2 Susan # 3 Susan # 4 Susan # 5 Tracy # 1	AMC 295244 AMC 295245 AMC 325955 AMC 325956 AMC 312579 AMC 312582 AMC 312676 AMC 312677 AMC 312678 AMC 325951 AMC 325951 AMC 325952 AMC 325953 AMC 325954 AMC 312679	RECEIVED RECEIVED
Howard Sidney # 8 Howard Sidney # 9	AMC 295245 AMC 325955	
Howard Sidney # 1 Howard Sidney # 2 Howard Sidney # 3	AMC 312580 AMC 312581 AMC 299902	

ENTERED INTO COMPUTER

SEP 12 2011 QB

AMC 331602 302812

LIME HILL LODE CLAIMS

Sections 1, Township 24 South, Range 25 East G & S R M Cochise County, Arizona

Owner:

Chemical Lime Company (Formerly Chemstar Lime Company)

P.O. Box 985004

Fort Worth, TX 75185-5004

CL	AIR	A	1.0	A	8.4	Jen.
	4	VIII.	N	ч	W	_

BLM SERIAL NUMBER

AMC 331602
AMC 302834
AMC 302835
AMC 302836

4 Claims

ENTERED INTO COMPUTER

SEP 12 2011 PB

ZOIL SED - 4 V DILLOUN

Ame 327294

EXHIBIT "A"

CEMETARY MILLSITE CLAIMS

Sections 1 & 12, Township 24 South, Range 26 East G & S R M Cochise County, Arizona

Owner:

Chemical Lime Company (Formerly Chemitar Lime Company)

P.O. Box 985004

Fort Worth, TX 75185-5004

CLAIM NAME

BLM SERIAL NUMBER

Cemetary

AMC 327294

1 Claim

ENTERED INTO COMPUTER

SEP 12 2011 QG

RECEIVED

RECEIVED

2011 SEP -9 A 10: 59

United States Department of the Interior Bureau of Land Management

LANDS/RECREATION & PLANNING ONE N CENTRAL AVE PHOENIX, AZ 85004 -2203

Phone: 602-417-9200

No:

2427498

Transaction #: 2503001

Date of Transaction: 09/08/2011

ENTERED INTO COMPUTE

Receipt

CUSTOMER:

CEP 12 2011 1B

CHEMICAL LIME COMPANY

PO BOX 985004

FORT WORTH,TX 76185-5004 US

LINE #	QTY	DESCRIPTION	REMARKS	UNIT PRICE	TOTAL
1	1.00	LOCATABLE MINERALS / MINING CLAIMS-NOT NEW-UNADJUD,ONE AUTH NO. ONLY / MINING CLAIM MONEY RECEIVED CASES: AMC327294/\$6860.00	MAINT-49	- n/a -	6860.00
			TOTA	L: Se	6,860.00

	PAYMENT INFORMATION					
1	AMOUNT:	6860.00	POSTMARKED:	09/06/2011		
	TYPE:	CHECK	RECEIVED:	09/08/2011		
	CHECK NO:	2000193870				
	NAME:	CHEMICAL MANAGEMENT COMPANY INC PO BOX 985004 FORT WORTH TX 76185-5004 US				

REMARKS

This receipt was generated by the automated BLM Collections and Billing System and is a paper representation of a portion of the official electronic record contained therein.

Lead 45	Ame H's
327294	327294
33/602	331602
302812	302834-836
312579	312579-582
312676	312676-679
325951	325951-956
299902	299902-903
295242	295242-245
326721	326721-730
	326732-743
331174	331174
329405	329405

AMC 327294

CEMETARY MILLSITE CLAIMS

Sections 1 & 12, Township 24 South, Range 26 East G & S R M

Cochise County, Arizona

299902

Owner:

Chemical Lime Company (Formerly Chemstar Lime Company)

P.O. Box 985004

Fort Worth, TX 75185-5004

CLAIM NAME

BLM SERIAL NUMBER

Cemetary

AMC 327294

1 Claim

ENTERED INTO COMPUTER SEP 2 0 2010 M

> NO. OF CLAIMS 16860,00

AMOUNT

RECEIPT NO.

INIT.

DOUGLAS LODE CLAIMS

Sections 1 & 12, Township 24 South, Range 25 East Section 7, Township 24 South, Range 26 East G & S R M Cochise County, Arizona

Owner:

Chemical Lime Company (Formerly Chemstar Lime Company)

P.O. Box 985004

Fort Worth, TX 75185-5004

CLAIM NAME	BLM SERIAL NUMBER
Douglas Lode 1	AMC 326721
Douglas Lode 2	AMC 326722
Douglas Lode 3	AMC 326723
Douglas Lode 3A	AMC 331174
Douglas Lode 4	AMC 326724
Douglas Lode 5	AMC 326725
Douglas Lode 6	AMC 326726
Douglas Lode 7	AMC 326727
Douglas Lode 8	AMC 326728
Douglas Lode 9	AMC 326729
Douglas Lode 10	AMC 326730
Douglas Lode 11	AMC 329405
Douglas Lode 12	AMC 326732
Douglas Lode 13	AMC 326733
Douglas Lode 14	AMC 326734
Douglas Lode 15	AMC 326735

16 Claims

BLM AZ STATE OFFICE

(164)4

DOUGLAS MILLSITE CLAIMS

Sections 1 & 12, Township 24 South, Range 25 East Section 7, Township 24 South, Range 26 East G & S R M Cochise County, Arizona

Owner:

Chemical Lime Company (Formerly Chemstar Lime Company)

P.O. Box 985004

Fort Worth, TX 75185-5004

CLAIM NAME		BLM SERIAL NUMBER
Douglas Millsite 1 Douglas Millsite 2 Douglas Millsite 3 Douglas Millsite 4 Douglas Millsite 5 Douglas Millsite 6 Douglas Millsite 7 Douglas Millsite 8		AMC 326736 AMC 326737 AMC 326738 AMC 326739 AMC 326740 AMC 326741 AMC 326742 AMC 326743
	8 CLAIMS	RECEIVED BLM AZ STATE OFFICE 2010 AUG 30 A 7: 54 FEIGENIX, ARIZONA

804.

DOUGLAS PLANT PLACER CLAIMS

Sections 1 & 12, Township 24 South, Range 25 East Section 7, Township 24 South, Range 26 East G & S R M Cochise County, Arizona

Owner:

Chemical Lime Company (Formerly Chemstar Lime Company)

P.O. Box 985004

Fort Worth, TX 75185-5004

LAIM NAME	BLM SEKIAL NUMBEK

Howard Sidney # 1	AMC 312580/
Howard Sidney # 2	AMC 312581
Howard Sidney # 3	AMC 299902
Howard Sidney # 4	AMC 299903
Howard Sidney # 5	AMC 295242
Howard Sidney # 6	AMC 295243
Howard Sidney # 7	AMC 295244
Howard Sidney # 8	AMC 295245 /
Howard Sidney # 9	AMC 325955
Howard Sidney # 10	AMC 325956
Alison # 1	AMC 312579/
Lisa # 1	AMC 312582/
Meredith # 1	AMC 312676€
Nancie # 1	AMC 312677 [/]
Susan # 1	AMC 312678'
Susan # 2	AMC 325951 [°]
Susan # 3	AMC 325952
Susan # 4	AMC 325953
Susan # 5	AMC 325954
Tracy # 1	AMC 312679;
-	

20 Claims

BLM AZSTATED

(30) 7

LIME HILL LODE CLAIMS

Sections 1, Township 24 South, Range 25 East G & S R M Cochise County, Arizona

Owner:

Chemical Lime Company (Formerly Chemstar Lime Company)

P.O. Box 985004

Fort Worth, TX 75185-5004

CLAIM NAME	BLM SERIAL NUMBER		
LHL 1	AMC 331602		
LHL 2	AMC 302834		
LHL 3	AMC 302835		
LHL 4	AMC 302836		

4 Claims

RECEIVED
BLM AZ STATE OFFICE
2010 AUS 30 A 7: 54

(4) A.M.



August 3, 2010

Bureau of Land Management 1 North Central Avenue Ste 800 Phoenix, AZ 85004-4427

Attention: Records and Title Section

RE: 2011 Maintenance Fees

Please find enclosed Affidavits of Evidence of Payment for the 2011 assessment year.

The owner of the mining claims is Chemical Lime Company (Formerly Chemstar Lime Company) and the current mailing address is P.O. Box 985004; Fort Worth, Texas 76185-5004.

Also enclosed is our company check in the amount of \$ 6860.00, which represents the claim maintenance fee of \$140.00 per claim for the 2011 assessment year.

Please return the accounting advice confirmation for receipt and a BLM filestamped copy of the affidavit to the undersigned. If further information is needed, please inform the undersigned so that we may comply within the time required by law.

Sincerely,

Linda Edwards

Geology Assistant

Mining and Exploration

817-806-1621

Enclosure



AFTER RECORDING RETURN TO:

Rainer Westermann Chemical Lime Company P.O. Box 985004 Fort Worth, Texas 76185-5004 BLM AZ STATE OFFICE

2010 AUG 30 A 7 54

PHOENTY, ARIZONA

AFFIDAVIT EVIDENCE OF PAYMENT OF ANNUAL MAINTENANCE FEE FOR 2011 IN LIEU OF ASSESSMENT WORK

This will serve as a notice that the owner of the mining claims/or mill sites listed on Exhibit "A" attached, intends to continue to hold the claims and/or mill sites located in the County of Cochise, State of Arizona, in the mining year ending Sept. 1, 2011.

The annual maintenance fee of \$140.00 for each mining claim or mill site as required under the Omnibus Budget Reconciliation Act of 1993 will be mailed to the Arizona State Office of the BLM on or before August 25, 2010 in the form of a check in the amount of \$6860.00 for the 49 claims/mill sites listed in the attached exhibit.

The owner of the mining claims/mill sites is:

Chemical Lime Company (Formerly Chemstar Lime Company) P.O. Box 985004 Fort Worth, Texas 76185-5004

The claims listed are held and claimed by the owner for the valuable mineral contained therein.

Dated this 4u6. day of / 1, 2010.

Rainer Westermann

Director

Mining and Exploration

Chemical Lime Company

State of Texas
County of Tarrant

Subscribed and sworn to before me this 12+hday of 1000 2010

Notary Public

Chemical Lime Company

P.O. Box 985004, Fort Worth, Texas 76185-5004 3700 Hulen Street, Fort Worth, Texas 76107

Phone: (817) 732-8164 (800) 365-6724 Fax: (817) 732-8144

United States Department of the Interior Bureau of Land Management

Bureau of Land Management Receipt
LANDS/RECREATION & PLANNING

LANDS/RECREATION & PLANNING ONE N CENTRAL AVE PHOENIX, AZ 85004 -2203 Phone:

No:

2207886

Transaction #: 2277916
Date of Transaction: 09/02/2010

CUSTOMER:

CHEMICAL LIME COMPANY
PO BOX 985004
FORT WORTH,TX 76185-5004 US

CUSTOMER:

**TERED INTO COMPUTER
SEP 2 0 2010

LINE #	QTY	DESCRIPTION	REMARKS	UNIT PRICE	TOTAL
1	1.00	2.70 02.77 77 4.5 000 000 000 000 000 000 000 000 000 0	MAINT FEE PYMNT (49) 2011	- n/a -	6860.00
			TOTA	AL: \$0	5,860.00

	PAYMENT INFORMATION				
1	AMOUNT:	6860.00	POSTMARKED:	N/A	
	TYPE:	CHECK	RECEIVED:	09/02/2010	
	CHECK NO:	2000162472			
		CHEMICAL LIME COMPANY PO BOX 985004 FORT WORTH TX 76185-5004 US			

	REMARKS	
	KEMAKKS	
1		

This receipt was generated by the automated BLM Collections and Billing System and is a paper representation of a portion of the official electronic record contained therein.

1207294 326721 329405 331174 312676

EXHIBIT "A"

CEMETARY MILLSITE CLAIMS

312579 M 299902

Sections 1 & 12, Township 24 South, Range 26 East G & S R M

Cochise County, Arizona

295242

325951

Owner:

Chemical Lime Company (Formerly Chemstar Lime Company)

321600

P.O. Box 985004

Fort Worth, TX 75185-5004

302812

CLAIM NAME

BLM SERIAL NUMBER

Cemetary

AMC 327294

1 Claim

BLM AZ STATE OFFICE

2010 NUG 30 A 7: 54

PHOENNY, ARIZONA

SEP 2 0 2010

NO. OF CLAIMS 47

AMOUNT NO

RECEIPT NO.

INIT.

** BLM-ASO**

Co.H.

DOUGLAS LODE CLAIMS

Sections 1 & 12, Township 24 South, Range 25 East Section 7, Township 24 South, Range 26 East G & S R M Cochise County, Arizona

Owner:

Chemical Lime Company (Formerly Chemstar Lime Company)

P.O. Box 985004

Fort Worth, TX 75185-5004

BLM SERIAL NUMBER
AMC 326721
AMC 326722
AMC 326723
AMC 331174
AMC 326724
AMC 326725
AMC 326726
AMC 326727
AMC 326728
AMC 326729
AMC 326730
AMC 329405
AMC 326732
AMC 326733
AMC 326734
AMC 326735

16 Claims

BLM AZ STATE OFFICE

(164)

DOUGLAS MILLSITE CLAIMS

Sections 1 & 12, Township 24 South, Range 25 East Section 7, Township 24 South, Range 26 East G & S R M Cochise County, Arizona

Owner:

Chemical Lime Company (Formerly Chemstar Lime Company)

P.O. Box 985004

Fort Worth, TX 75185-5004

CLAIM NAME	BLM SERIAL NUMBER
Douglas Millsite 1 Douglas Millsite 2 Douglas Millsite 3 Douglas Millsite 4 Douglas Millsite 5 Douglas Millsite 6 Douglas Millsite 7 Douglas Millsite 8	AMC 326736 AMC 326737 AMC 326738 AMC 326739 AMC 326740 AMC 326741 AMC 326742 AMC 326743
8	RECEIVED BLM AZ STATE OFFIC 2010 AUG 30 A 7: 5: 5::0E2!!X. ARIZONA

804.

DOUGLAS PLANT PLACER CLAIMS

Sections 1 & 12, Township 24 South, Range 25 East Section 7, Township 24 South, Range 26 East G & S R M Cochise County, Arizona

Owner:

Susan #1

Susan #2

Susan #3

Susan #4

Susan #5

Tracy #1

Chemical Lime Company (Formerly Chemstar Lime Company)

P.O. Box 985004

CLAIM NAME

Fort Worth, TX 75185-5004

Howard Sidney # 1	AMC 312580/
Howard Sidney # 2	AMC 312581
Howard Sidney # 3	AMC 299902 <
Howard Sidney # 4	AMC 299903
Howard Sidney # 5	AMC 295242
Howard Sidney # 6	AMC 295243
Howard Sidney # 7	AMC 295244
Howard Sidney # 8	AMC 295245 /
Howard Sidney # 9	AMC 325955
Howard Sidney # 10	AMC 325956
Alison # 1	AMC 312579/
Lisa # 1	AMC 312582/
Meredith # 1	AMC 312676 €
Nancie # 1	AMC 312677

20 Claims

BLM AZ STATE ČEFICI

BLM SERIAL NUMBER

30) 4

AMC 312678

AMC 325951°

AMC 325952

AMC 325953

AMC 325954

AMC 312679

LIME HILL LODE CLAIMS

Sections 1, Township 24 South, Range 25 East G & S R M Cochise County, Arizona

Owner:

Chemical Lime Company (Formerly Chemstar Lime Company)

P.O. Box 985004

Fort Worth, TX 75185-5004

CLAIM NAME	BLM SERIAL NUMBER
LHL 1	AMC 331602
LHL 2	AMC 302834
LHL 3	AMC 302835
LHL 4	AMC 302836

4 Claims

RECEIVED
BLM AZ STATE OFFICE

2010 AUG 30 A 7 Su



August 3, 2010

Bureau of Land Management 1 North Central Avenue Ste 800 Phoenix, AZ 85004-4427

Attention: Records and Title Section

RE: 2011 Maintenance Fees

Please find enclosed Affidavits of Evidence of Payment for the 2011 assessment year.

The owner of the mining claims is Chemical Lime Company (Formerly Chemstar Lime Company) and the current mailing address is P.O. Box 985004; Fort Worth, Texas 76185-5004.

Also enclosed is our company check in the amount of \$ 6860.00, which represents the claim maintenance fee of \$140.00 per claim for the 2011 assessment year.

Please return the accounting advice confirmation for receipt and a BLM file-stamped copy of the affidavit to the undersigned. If further information is needed, please inform the undersigned so that we may comply within the time required by law.

Sincerely,

Lindá Edwards

Geology Assistant

Mining and Exploration

817-806-1621

Enclosure

BLM AZ STATE OFFICE

ZOID AUG 30 A 7 54



AFTER RECORDING RETURN TO:

Rainer Westermann Chemical Lime Company P.O. Box 985004 Fort Worth, Texas 76185-5004 BLM AZ STATE OFFICE

2010 AUG 30 A 7 54

PHOENIX, ARIZONA

Star Star W. Legal Color

AFFIDAVIT EVIDENCE OF PAYMENT OF ANNUAL MAINTENANCE FEE FOR 2011 IN LIEU OF ASSESSMENT WORK

This will serve as a notice that the owner of the mining claims/or mill sites listed on Exhibit "A" attached, intends to continue to hold the claims and/or mill sites located in the County of Cochise, State of Arizona, in the mining year ending Sept. 1, 2011.

The annual maintenance fee of \$140.00 for each mining claim or mill site as required under the Omnibus Budget Reconciliation Act of 1993 will be mailed to the Arizona State Office of the BLM on or before August 25, 2010 in the form of a check in the amount of \$6860.00 for the 49 claims/mill sites listed in the attached exhibit.

The owner of the mining claims/mill sites is:

Chemical Lime Company (Formerly Chemstar Lime Company) P.O. Box 985004 Fort Worth, Texas 76185-5004

The claims listed are held and claimed by the owner for the valuable mineral contained therein.

Dated this 4u6. day of / 1, 2010.

Rainer Westermann

Director

Mining and Exploration

Chemical Lime Company

State of Texas
County of Tarrant

Subscribed and sworn to before me

Notary Public

Chemical Lime Company

P.O. Box 985004, Fort Worth, Texas 76185-5004 3700 Hulen Street, Fort Worth, Texas 76107

Phone: (817) 732-8164 (800) 365-6724 Fax: (817) 732-8144

United States Department of the Interior Bureau of Land Management

Receipt

LANDS/RECREATION & PLANNING ONE N CENTRAL AVE PHOENIX, AZ 85004 -2203

No:

2207886

Phone:
Transaction #: 2277916

Date of Transaction: 09/02/2010

CUSTOMER:

CHEMICAL LIME COMPANY

PO BOX 985004

FORT WORTH,TX 76185-5004 US

NTERED INTO COMPUTER
SEP 2 0 2010

LINE #	QTY	DESCRIPTION	REMARKS	UNIT PRICE	TOTAL
1	1.00	• • • • • • • · · · · · · · · · · · ·	MAINT FEE PYMNT (49) 2011	- n/a -	6860.00
			TOTA	L: \$0	5,860.00

		PAYMENT INFORMATION		
1	AMOUNT:	6860.00	POSTMARKED:	N/A
	TYPE:	CHECK	RECEIVED:	09/02/2010
	CHECK NO:	2000162472		
		CHEMICAL LIME COMPANY PO BOX 985004 FORT WORTH TX 76185-5004 US		

MADIC
MARKS
1

This receipt was generated by the automated BLM Collections and Billing System and is a paper representation of a portion of the official electronic record contained therein.



FedEx

August 6, 2008

Arizona Bureau of Land Management 1 North Central Avenue Ste 800 Phoenix, AZ 85004-4427

Attention: Records and Title Section

RE: 2009 Maintenance Fees

Please find enclosed Affidavits of Evidence of Payment for the 2009 assessment year.

The owner of the mining claims is Chemical Lime Company (Formerly Chemstar Lime Company) and the current mailing address is P.O. Box 985004; Fort Worth, Texas 76185-5004.

Also enclosed is our company check in the amount of \$ 6125.00, which represents the claim maintenance fee of \$125.00 per claim for the 2009 assessment year.

Please return the accounting advice confirmation for receipt and a BLM file-stamped copy of the affidavit to the undersigned. If further information is needed, please inform the undersigned so that we may comply within the time required by law.

Sincerely,

ENTERED INTO COMPUTER

SEP 02 2008 PB

Barbara Castro Geology Assistant

Mining and Exploration

Enclosure

Chemical Lime Company P.O. Box 985004, Fort Worth, Texas 76185-5004 3700 Hulen Street, Fort Worth, Texas 76107 Phone: (817) 732-8164 (800) 365-6724 Fax: (817) 732-8144

C:COSS - LT: L:27 Time 1 of 5 Demonstrat Bar C EnticAL : InE Christine Rhodes - Papardur Cochise Counts : AZ 07-27-2008 G2:17 PM Demonting for \$11, o

AFTER RECORDING RETURN TO:

Wm. Brett Wilson Chemical Lime Company P.O. Box 985004 Fort Worth, Texas 76185-5004

AFFIDAVIT EVIDENCE OF PAYMENT OF ANNUAL MAINTENANCE FEE FOR 2008 IN LIEU OF ASSESSMENT WORK

This will serve as a notice that the owner of the mining claims/or mill sites listed on Exhibit "A" attached, intends to continue to hold the claims and/or mill sites located in the County of Cochise, State of Arizona, in the mining year ending Sept. 1, 2009.

The annual maintenance fee of \$125.00 for each mining claim or mill site as required under the Omnibus Budget Reconciliation Act of 1993 will be mailed to the Arizona State Office of the BLM on or before August 25, 2008 in the form of a check in the amount of \$6125.00 for the 49 claims/mill sites listed in the attached exhibit.

The owner of the mining claims/mill sites is:

Chemical Lime Company (Formerly Chemstar Lime Company) P.O. Box 985004 Fort Worth, Texas 76185-5004

The claims listed are held and claimed by the owner for the valuable mineral contained therein.

Dated this 14

- WAT

Brett Wilson Director

Mining and Exploration Chemical Lime Company State of Texas
County of Tarrant

Subscribed and sworn to before me this 4th day of 2008

BARBARA CASTRO
MY COMMISSION EXPIRES
August 17, 2010

Notary Public

Habitan III (1984) A WARE APART AND A AREA AND A

DOUGLAS MILLSITE CLAIMS

Sections 1 & 12, Township 24 South, Range 25 East Section 7, Township 24 South, Range 26 East G & S R M Cochise County, Arizona

Owner:

Chemical Lime Company (Formerly Chemstar Lime Company)

P.O. Box 985004

Fort Worth, TX 75185-5004

CLAIM NAME	BLM SERIAL NUMBER
Douglas Millsite 1 Douglas Millsite 2 Douglas Millsite 3 Douglas Millsite 4 Douglas Millsite 5 Douglas Millsite 6 Douglas Millsite 7 Douglas Millsite 8	AMC 326736 AMC 326737 AMC 326738 AMC 326739 AMC 326740 AMC 326741 AMC 326741 AMC 326742

8 CLAIMS

ENTERED INTO COMPUTER

SEP 02 2008 QB

Douglas Lode Claims

Sections 1 & 12, Township 24 South, Range 25 East Section 7, Township 24 South, Range 26 East G & S R M Cochise County, Arizona

Owner:

Chemical Lime Company (Formerly Chemstar Lime Company)

P.O. Box 985004

Fort Worth, TX 75185-5004

CLAIM NAME

BLM SERIAL NUMBER

Douglas Lode 1	
Douglas Lode 2	AMC 326721
Douglas Lode 2	AMC 326722
Douglas Lode 3	AMC 326723
Douglas Lode 3A	AMC 331174
Douglas Lode 4	
Douglas Lode 5	AMC 326724
Douglas Lode 6	AMC 326725
Douglas Lode 7	AMC 326726
	AMC 326727
Douglas Lode 8	AMC 326728
Douglas Lode 9	
Douglas Lode 10	AMC 326729
Douglas Lode 11	AMC 326730
Douglas Lode 12	AMC 329405
Douglas Lode 13	AMC 326732
Douglas Loue 13	AMC 326733
Douglas Lode 14	AMC 326734
Douglas Lode 15	
	AMC 326735

16 Claims

CEMETARY MILLSITE CLAIMS

Sections 1 & 12, Township 24 South, Range 26 East G & S R M Cochise County, Arizona

Owner:

Chemical Lime Company (Formerly Chemstar Lime Company)

P.O. Box 985004

Fort Worth, TX 75185-5004

CLAIM NAME

BLM SERIAL NUMBER

Cemetary

AMC 327294

1 Claim

2008 1 07 11 02 (10 M P2 (7 PH PM)

LIME HILL LODE CLAIMS

Sections 1, Township 24 South, Range 25 East G & S R M Cochise County, Arizona

Owner:

Chemical Lime Company (Formerly Chemstar Lime Company) P.O. Box 985004

Fort Worth, TX 75185-5004

CLAIM NAME	BLM SERIAL NUMBER
LHL 1	AMC 331602
LHL 2	AMC 302834
LHL 3	AMC 302835
LHL 4	AMC 302836

4 Claims

DOUGLAS PLANT PLACER CLAIMS

Sections 1 & 12, Township 24 South, Range 25 East Section 7, Township 24 South, Range 26 East G & S R M Cochise County, Arizona

Owner:

Chemical Lime Company (Formerly Chemstar Lime Company)

P.O. Box 985004

Fort Worth, TX 75185-5004

CLAIM NAME

BLM SERIAL NUMBER

2008-1- 0-20-2008 02:09 PH Form 5 on 3

	INIAL
Howard Sidney # 1	
Howard Sidney # 2	AMC 312580
Howard Sidney # 3	AMC 312581
Howard Sidney # 4	AMC 299902
Howard Sidney # 5	AMC 299903
Howard Sidney # 6	AMC 295242
Howard Sidney # 7	AMC 295243
Howard Sidney # 8	AMC 295244
Howard Sidney # 9	AMC 295245
Howard Sidney # 10	AMC 325955
Alison # 1	AMC 325956
Lisa # 1	AMC 312579
Meredith # 1	AMC 312582
Nancie # 1	AMC 312676
Susan # 1	AMC 312677
Susan # 2	AMC 312678
Susan # 3	AMC 325951
Susan # 4	AMC 325952
Susan # 5	AMC 325953
Tracy # 1	AMC 325954
aoy	AMC 312679
	7 1110 012079

20 Claims

Message	•
---------	---

49 ROWS RETRIEVED

CBS Export Results Report

☐ Include Resolved Records			
Record Status		S earch Criteria	Responsible Area (Errors Only
○ Error Records (E/M/I)	Enter export Date (mm/dd/yyyy)	ALL	○ User (U,X)
Accepted Records (A/W)	Serial Number match (optional)		Programmer (P,X)
O"On Hold" Records (H)	Receipt Nr (optional)	1757085	• All (U,P,X)
All Records (for s/n or receipt nr)	Export Nr (exclusive)		
OExported, No Results From CBS	LR2000 User (defaults to login)	ALL	
○ New (not yet exported)	Query	Reset	User Guide

	Resen	d? Export Nr	A/D	Serial Nr	Mult	Code	\$ Amount	Remarks	Receipt Nr	LR2000 User	#Msg	Resolved?	OK	Stat1	Area	CBS Msg 1	Stat2

		1955074	A	AMC326721		582	125.00	2009	1757085	P5BROWN							
➣																s	

United States Department of the Interior Bureau of Land Management

BUSINESS & SUPPORT SVCS DIV ONE N CENTRAL AVE SUITE 800 PHOENIX, AZ 85004 -4427

Phone: (602) 417-9200

Receipt

No:

1757085

Transaction #: 1814528

Date of Transaction: 08/08/2008

CUSTOMER: CHEMICAL LIME CO
PO BOX 985004
FORT WORTH,TX 76185

ENTERED INTO COMPUTER

SEP 0 2 2008 (B * VENTIED

LINE #	QTY	DESCRIPTION	REMARKS	UNIT PRICE	TOTAL
1	1.00	LOCATABLE MINERALS / MINING CLAIMS-NOT NEW-UNADJUD,ONE AUTH NO. ONLY / MINING CLAIM MONEY RECEIVED (455) CASES: AMC326736/\$6125.00	MAINT 2009	49 - n/a -	6125.00
			ТОТА	L: \$0	5,125.00

		PAYMENT INFORMATION		
1	AMOUNT:	\$6,125.00	POSTMARKED:	8/6/08 0:00
	TYPE:	CHECK	RECEIVED:	08/08/2008
	CHECK NO:	2000102521		
		CHEMICAL LIME COMPANY PO BOX 985004 FORT WORTH TX 76185		

ĩI.
н
11
il.
П
=

This receipt was generated by the automated BLM Collections and Billing System and is a paper representation of a portion of the official electronic record contained therein.



August 27, 2007

Arizona Bureau of Land Management 1 North Central Avenue Ste 800 Phoenix, AZ 85004-4427

Attention: Records and Title Section

RE: 2008 Maintenance Fees

Please find enclosed Affidavits of Evidence of Payment for the 2008 assessment year.

The owner of the mining claims is Chemical Lime Company (Formerly Chemstar Lime Company) and the current mailing address is P.O. Box 985004; Fort Worth, Texas 76185-5004.

Also enclosed is our company check in the amount of \$ 6125.00, which represents the claim maintenance fee of \$125.00 per claim for the 2008 assessment year.

Please return the accounting advice confirmation for receipt and a BLM file-stamped copy of the affidavit to the undersigned. If further information is needed, please inform the undersigned so that we may comply within the time required by law.

Sincerely,

Barbara Castro

Geology Assistant
Mining and Exploration

Enclosure

BLANDE OFFICE

2001 AUG 29 A 8: 41

PHOEMIX ARIZONA

AMC 302817

AMC 327294

AMC 3125 79 AMC 299242 AMC 295242 AMC 326721 AMC 329405

AMC 331174

AMC 312676

FedEx

AMC 331602

Chemical Lime Company P.O. Box 985004, Fort Worth, Texas 76185-5004 3700 Hulen Street, Fort Worth, Texas 76107 Phone: (817) 732-8164 (800) 365-6724 Fax: (817) 732-8144

PE-9/20/07



FEE # 070826172
OFFICIAL RECORDS
COCHISE COUNTY
DATE HOUR
08/08/07 3

REQUEST CHEMICAL LIME

CHRISTINE RHODES-RECORDER FEE: 11.00 PAGES:

: 6

AFTER RECORDING RETURN TO:

Jim Kelley Chemical Lime Company P.O. Box 985004 Fort Worth, Texas 76185-5004

AFFIDAVIT EVIDENCE OF PAYMENT OF ANNUAL MAINTENANCE FEE FOR 2007 IN LIEU OF ASSESSMENT WORK

This will serve as a notice that the owner of the mining claims/or mill sites listed on Exhibit "A" attached, intends to continue to hold the claims and/or mill sites located in the County of Cochise, State of Arizona, in the mining year ending Sept. 1, 2008.

The annual maintenance fee of \$125.00 for each mining claim or mill site as required under the Omnibus Budget Reconciliation Act of 1993 will be mailed to the Arizona State Office of the BLM on or before August 25, 2007 in the form of a check in the amount of \$6125.00 for the 49 claims/mill sites listed in the attached exhibit.

The owner of the mining claims/mill sites is:

Chemical Lime Company (Formerly Chemstar Lime Company) P.O. Box 985004 Fort Worth, Texas 76185-5004

The claims listed are held and claimed by the owner for the valuable mineral contained therein.

Dated this 31 day of ple, 2007.

Jim Kelley
Vice-President
Mining and Exploration
Chemical Lime Company

Subscribed and sworn to before me this 31 day of ple, 2007.

Notary Public

LIME HILL LODE CLAIMS

Sections 1, Township 24 South, Range 25 East G & S R M Cochise County, Arizona

Owner:

Chemical Lime Company (Formerly Chemstar Lime Company)

P.O. Box 985004

Fort Worth, TX 75185-5004

CLAIM NAME	BLM SERIAL NUMBER
LHL 1	AMC 331602
LHL 2 LHL 3	AMC 302834 AMC 302835
LHL 4	AMC 302836

4 Claims

BLM RESTATE OFFICE

CEMETARY MILLSITE CLAIMS

Sections 1 & 12, Township 24 South, Range 26 East G & S R M Cochise County, Arizona

Owner:

Chemical Lime Company (Formerly Chemstar Lime Company)

P.O. Box 985004

Fort Worth, TX 75185-5004

CLAIM NAME

BLM SERIAL NUMBER

Cemetary

AMC 327294

1 Claim

DOUGLAS PLANT PLACER CLAIMS

Sections 1 & 12, Township 24 South, Range 25 East Section 7, Township 24 South, Range 26 East G & S R M Cochise County, Arizona

Owner:

Chemical Lime Company (Formerly Chemstar Lime Company)

P.O. Box 985004

Fort Worth, TX 75185-5004

CLAIM NAME		BLM SERIAL NUMBER	
Howard Sidney # 1 Howard Sidney # 2 Howard Sidney # 3 Howard Sidney # 4 Howard Sidney # 5 Howard Sidney # 6 Howard Sidney # 7 Howard Sidney # 8 Howard Sidney # 9 Howard Sidney # 10 Alison # 1 Lisa # 1 Meredith # 1 Nancie # 1 Susan # 1 Susan # 2 Susan # 3 Susan # 4 Susan # 5 Tracy # 1		AMC 312580 AMC 312581 AMC 299902 AMC 299903 AMC 295242 AMC 295243 AMC 295244 AMC 295245 AMC 325955 AMC 325956 AMC 312579 AMC 312579 AMC 312676 AMC 312677 AMC 312678 AMC 325951 AMC 325951 AMC 325953 AMC 325954 AMC 325954	8.L.M. 29
	20 Claims	ARIZONA	A 8: 41

DOUGLAS MILLSITE CLAIMS

Sections 1 & 12, Township 24 South, Range 25 East Section 7, Township 24 South, Range 26 East G & S R M Cochise County, Arizona

Owner:

Chemical Lime Company (Formerly Chemstar Lime Company)

P.O. Box 985004

Fort Worth, TX 75185-5004

CLAIM NAME	BLM SERIAL NUMBER
Douglas Millsite 1 Douglas Millsite 2 Douglas Millsite 3 Douglas Millsite 4 Douglas Millsite 5 Douglas Millsite 6 Douglas Millsite 7 Douglas Millsite 8	AMC 326736 AMC 326737 AMC 326738 AMC 326739 AMC 326740 AMC 326741 AMC 326742 AMC 326743

8 CLAIMS

BLLM RESCRIVED

BLLM RESCRIVE OFFICE

2001 AUG 29 A 8: 44

Douglas Lode Claims

Sections 1 & 12, Township 24 South, Range 25 East Section 7, Township 24 South, Range 26 East G & S R M Cochise County, Arizona

Owner:

Chemical Lime Company (Formerly Chemstar Lime Company)

P.O. Box 985004

Fort Worth, TX 75185-5004

CLAIM NAME		BLM SERIAL NUMBER
Douglas Lode 1 Douglas Lode 2 Douglas Lode 3 Douglas Lode 3A Douglas Lode 4 Douglas Lode 5 Douglas Lode 6 Douglas Lode 7 Douglas Lode 8 Douglas Lode 9 Douglas Lode 10 Douglas Lode 11 Douglas Lode 12 Douglas Lode 13 Douglas Lode 14 Douglas Lode 15		AMC 326721 AMC 326722 AMC 326723 AMC 331174 AMC 326724 AMC 326725 AMC 326726 AMC 326727 AMC 326728 AMC 326729 AMC 326730 AMC 326730 AMC 326733 AMC 326733 AMC 326733 AMC 326733
	16 Claims	B.L.M. FI GETYED 2001 AUG 29 A 8: 44 PHOENIX. ARIZONA

United States Department of the Interior Bureau of Land Management

BUSINESS & SUPPORT SVCS DIV ONE N CENTRAL AVE SUITE 800 PHOENIX, AZ 85004 -4427

Phone: (602) 417-9200

Receipt

No:

1556195

Transaction #: 1607804
Date of Transaction: 08/29/2007

CUSTOMER: CHEMICAL LIME CO
BOX 985004
FORTH WORTH,TX 76185

LINE #	QTY	DESCRIPTION	REMARKS	UNIT PRICE	TOTAL
1	1.00	CY LYNCH COLUMN	MAINT 2008 (49)	- n/a -	6125.00
			TOTA	L: \$0	6,125.00

	PAYMENT INFORMATION					
1	AMOUNT:	\$6,125.00	POSTMARKED:	8/28/07 0:00		
	TYPE:	CHECK	RECEIVED:	08/29/2007		
	CHECK NO:	2000072596				
	NAME:	CHEMICAL LIME COMPANY				
		BOX 985004				
		FORTH WORTH TX 76185				

REMARKS	

This receipt was generated by the automated BLM Collections and Billing System and is a paper representation of a portion of the official electronic record contained therein.

August 17, 2006

Arizona Bureau of Land Management 1 North Central Avenue Ste 800 Phoenix, AZ 85004-4427

Attention: Records and Title Section

RE: 2007 Maintenance Fees

AMC 331602 AMC 302812 AMC 327294 AMC 299902 AMC295242 AMC 312579 AMC 312676 AMC 325951 DHL AMC 326721 AMC 331174

AMC 329405

Please find enclosed Affidavits of Evidence of Payment for the 2007 assessment year.

- 11

The owner of the mining claims is Chemical Lime Company (Formerly Chemstar Lime Company) and the current mailing address is P.O. Box 985004; Fort Worth, Texas 76185-5004.

Also enclosed is our company check in the amount of \$ 6125.00, which represents the claim maintenance fee of \$125.00 per claim for the 2007 assessment year.

Please return the accounting advice confirmation for receipt and a BLM filestamped copy of the affidavit to the undersigned. If further information is needed, please inform the undersigned so that we may comply within the time required by law.

Sincerely,

Barbara Castro Geology Assistant

Mining and Exploration

Enclosure

RE 8/25/06

AFTER RECORDING RETURN TO:

Jim Kelley Chemical Lime Company P.O. Box 985004 Fort Worth, Texas 76185-5004



FEE # 060828940 OFFICIAL RECORDS COCHISE COUNTY DATE HOUR 08/01/06 1 OF

FTW CHEMICAL LIME CHRISTINE RHODES-RECORDER

FEE :

11.00 PAGES: 6

AFFIDAVIT EVIDENCE OF PAYMENT OF ANNUAL MAINTENANCE FEE FOR 2007 IN LIEU OF ASSESSMENT WORK

This will serve as a notice that the owner of the mining claims/or mill sites listed on Exhibit "A" attached, intends to continue to hold the claims and/or mill sites located in the County of Cochise, State of Arizona, in the mining year ending Sept. 1, 2007.

The annual maintenance fee of \$125.00 for each mining claim or mill site as required under the Omnibus Budget Reconciliation Act of 1993 will be mailed to the Arizona State Office of the BLM on or before August 25, 2006 in the form of a check in the amount of \$6125.00 for the 49 claims/mill sites listed in the attached exhibit.

The owner of the mining claims/mill sites is:

Chemical Lime Company (Formerly Chemstar Lime Company) P.O. Box 985004 Fort Worth, Texas 76185-5004

The claims listed are held and claimed by the owner for the valuable mineral contained therein.

Dated this 3/5t day of Quly, 2006.

Vice-Presiden

Mining and Exploration Chemical Lime Company

State of Texas County of Tarrant

Subscribed and sworn to before me this 31st day of July

Notary Public

ALICE BARBOZA MY COMMISSION EXPIRES September 23, 2010

LIME HILL LODE CLAIMS

Sections 1, Township 24 South, Range 25 East G & S R M Cochise County, Arizona

Owner:

Chemical Lime Company (Formerly Chemstar Lime Company)

P.O. Box 985004

Fort Worth, TX 75185-5004

CLAIM NAME	BLM SERIAL NUMBER
LHL 1	AMC 331602
LHL 2	AMC 302834
LHL 3	AMC 302835
LHL 4	AMC 302836

4 Claims

060828940

Mg Ba

CEMETARY MILLSITE CLAIMS

Sections 1 & 12, Township 24 South, Range 26 East G & S R M Cochise County, Arizona

Owner:

Chemical Lime Company (Formerly Chemstar Lime Company)

P.O. Box 985004

Fort Worth, TX 75185-5004

CLAIM NAME

BLM SERIAL NUMBER

Cemetary

AMC 327294

1 Claim

DOUGLAS PLANT PLACER CLAIMS

Sections 1 & 12, Township 24 South, Range 25 East Section 7, Township 24 South, Range 26 East G & S R M Cochise County, Arizona

Owner:

Chemical Lime Company (Formerly Chemstar Lime Company)

Fort Worth, TX 75185-5004

CLAIM NAME

BLM SERIAL NUMBER

Howard Sidney # 1	BLM SERIAL N
Howard Sidney # 2	AMC 312580
Howard Sidney # 3	AMC 312581
Howard Sidney # 4	AMC 299902
Howard Sidney # 5	AMC 299903
Howard Sidney # 6	AMC 295242
Howard Sidney # 7	AMC 295243
Howard Sidney # 8	AMC 295244
Howard Sidney # 9	AMC 295245
Howard Sidney # 10 Alison # 1	AMC 325955
Lisa # 1	AMC 325956
	AMC 312579
Meredith # 1 Nancie # 1	AMC 312582
Susan # 1	AMC 312676
Susan # 2	AMC 312677
Susan # 3	AMC 312678-79
Susan # 4	AMC 325951
Susan # 5	AMC 325952
	AMC 325953
Tracy # 1	AMC 325954
	AMC 312679

20 Claims

51:11 V 81 9019 9007

HECEIVED (

060828940

the life

Douglas Millsite Claims

Sections 1 & 12, Township 24 South, Range 25 East Section 7, Township 24 South, Range 26 East G & S R M Cochise County, Arizona

Owner:

Chemical Lime Company (Formerly Chemstar Lime Company)

P.O. Box 985004

Fort Worth, TX 75185-5004

CLAIM NAME	BLM SERIAL NUMBER
Douglas Millsite 1 Douglas Millsite 2 Douglas Millsite 3 Douglas Millsite 4 Douglas Millsite 5 Douglas Millsite 6 Douglas Millsite 7 Douglas Millsite 8	AMC 326736 ** AMC 326737 AMC 326738 AMC 326739 AMC 326740 AMC 326741 AMC 326742 AMC 326743

8 CLAIMS

4. . . .

Douglas Lode Claims

Sections 1 & 12, Township 24 South, Range 25 East Section 7, Township 24 South, Range 26 East G & S R M Cochise County, Arizona

Owner:

Chemical Lime Company (Formerly Chemstar Lime Company)

Fort Worth, TX 75185-5004

CLAIM NAME

BLM SERIAL NUMBER

Douglas Lode 1	BLM SERIAL NUME
Douglas Lode 2	AMC 326721
Douglas Lode 3	AMC 326722
Douglas Lode 3A	AMC 326723
Douglas Lode 4	AMC 331174
Douglas Lode 5	AMC 326724
Douglas Lode 6	AMC 326725
Douglas Lode 7	AMC 326726
Douglas Lode 8	AMC 326727
Douglas Lode 9	AMC 326728
Douglas Lode 10	AMC 326729
Douglas Lode 11	AMC 326730
Douglas Lode 12	AMC 329405
Douglas Lode 13	AMC 326732
Douglas Lode 14	AMC 326733
Douglas Lode 15	AMC 326734
0 = 1000 10	AMC 326735
	AIVIC 326735

16 Claims

060828940

BUREAU OF LAND MANAGEMENT ONE NORTH CENTRAL AVENUE SUITE 800 PHOENIX AZ 85004-4427

CHECK PAYMENT NBR. 2000041914 DATE 08/17/2006

73106	DESCRIPTION DATE ANNUAL ASSESSMEN07/31/2006	DOC. NO. 5200002726	GROSS AMT. 6,125.00	DISCOUNT 1	NET AMOUNT 6,125.00
				*****	0,125.00

PHOENIX. AZ

TOTAL 6,125.00 0.00 6,125.00

United States Department of the Interior Bureau of Land Management

Receipt

BUSINESS & SUPPORT SVCS DIV ONE N CENTRAL AVE PHOENIX, AZ 85004 -2203 Phone: (602) 417-9200

No:

1338235

Transaction #: 1383394
Date of Transaction: 08/18/2006

CUSTOMER: JIM KELLEY
CHEMICAL LIME COMPANY
BOX 985004
FORT WORTH,TX 76185

At. , ,1

LINE #	QTY	DESCRIPTION	REMARKS	UNIT PRICE	TOTAL
1	1.00	DECEMED (466)	MAINT 2007/49	- n/a -	6125.00
			TOTAL	J: \$6	,125.00

	PAYMENT INFORMATION					
1	AMOUNT:	66,125.00 POSTMARKED: N/A				
	TYPE:	CHECK	RECEIVED:	08/18/2006		
	CHECK NO:	2000041914				
	*	CHEMICAL LIME COMPANY KELLEY, JIM BOX 985004 FORT WORTH TX 76185				

REMARKS	
TO SAME TO SAM	

This receipt was generated by the automated BLM Collections and Billing System and is a paper representation of a portion of the official electronic record contained therein.



Amc 326721

AMC 327294

July 27, 2005

Arizona Bureau of Land Management 2222 North Central Phoenix, AZ 85004

Attention: Records and Title Section

RE: 2005 Maintenance Fees

Please find enclosed Affidavits of Evidence of Payment for the 2006 assessment year.

The owner of the mining claims is Chemical Lime Company (Formerly Chemstar Lime Company) and the current mailing address is P.O. Box 985004; Fort Worth, Texas 76185-5004.

Also enclosed is our company check in the amount of \$ 6125.00, which represents the claim maintenance fee of \$125.00 per claim for the 2006 assessment year.

Please return the accounting advice confirmation for receipt and a BLM filestamped copy of the affidavit to the undersigned. If further information is needed, please inform the undersigned so that we may comply within the time required by law.

Sincerely,

Jim Kellev

Vice-President

Mining and Exploration

AMC 331602

Amc 302812

AMC 312579

AMC 299902 Amc 295242 AMC 312676 AMC 325951

AMC 326721 AMC 331174

CERTIFIED MAIL RRR

OR DHL

AMC .

Enclosure

Chemical Lime Company P.O. Box 985004, Fort Worth, Texas 76185-5004 3700 Hulen Street, Fort Worth, Texas 76107 Phone: (817) 732-8164 (800) 365-6724 Fax: (817) 732-8144 BUREAU OF LAND MANAGEMENT 222 NORTH CENTRAL AVENUE PHOENIX AZ 85004-2203

CHECK PAYMENT NBR. 2000013234

DATE 08/11/2005

INVOICE	DESCRIPTION	DATE	DOC. NO.	GROSS AMT.	DISCOUNT	NET AMOUNT
72705	ANN ASSESSMENT	07/27/2005	5200002327	6,125.00	0.00	6,125.00

ARIZUNA STATE OFFICE PHOENIX, ARIZONA LAND MANAGEMENT

AFTER RECORDING RETURN TO:

Jim Kelley Chemical Lime Company P.O. Box 985004 Fort Worth, Texas 76185-5004

AFFIDAVIT EVIDENCE OF PAYMENT OF ANNUAL MAINTENANCE FEE FOR 2006 IN LIEU OF ASSESSMENT WORK

This will serve as a notice that the owner of the mining claims/or mill sites listed on Exhibit "A" attached, intends to continue to hold the claims and/or mill sites located in the County of Cochise, State of Arizona, in the mining year ending Sept. 1, 2006.

The annual maintenance fee of \$125.00 for each mining claim or mill site as required under the Omnibus Budget Reconciliation Act of 1993 will be mailed to the Arizona State Office of the BLM on or before August 25, 2005 in the form of a check in the amount of \$6125.00 for the 49 claims/mill sites listed in the attached exhibit.

The owner of the mining claims/mill sites is:

Chemical Lime Company (Formerly Chemstar Lime Company) P.O. Box 985004 Fort Worth, Texas 76185-5004

FICE w.

The claims listed are held and claimed by the owner for the valuable mineral contained therein.

Dated this 2 day of August 2005.

Jim Kelley

Vice-President

Mining and Exploration Chemical Lime Company State of Texas
County of Tarrant

Subscribed and sworn to before me this land day of Puracolo 2005

Notary Public

KATHLEEN M. READE
MY COMMISSION EXPIRES
June 17, 2008

LIME HILL LODE CLAIMS

Sections 1, Township 24 South, Range 25 East G & S R M Cochise County, Arizona

Owner:

Chemical Lime Company (Formerly Chemstar Lime Company)

P.O. Box 985004

Fort Worth, TX 75185-5004

CLAIM NAME	BLM SERIAL NUMBER
LHL 1	AMC 331602
LHL 2	AMC 302834
LHL 3	AMC 302835
LHL 4	AMC 302836

4 Claims

2005 AUG 15 P 3: 47

ARIZONA
STATE OFFICE

DOUGLAS PLANT PLACER CLAIMS

Sections 1 & 12, Township 24 South, Range 25 East Section 7, Township 24 South, Range 26 East G & S R M Cochise County, Arizona

Owner:

Chemical Lime Company (Formerly Chemstar Lime Company)

P.O. Box 985004

Fort Worth, TX 75185-5004

CLAIM NAME

BLM SERIAL NUMBER

Howard Sidney # 1		AMC 312580 ~	
Howard Sidney # 2		AMC 312581 -	
Howard Sidney # 3		AMC 299902	
Howard Sidney # 4		AMC 299903	
Howard Sidney # 5		AMC 295242	
Howard Sidney # 6		AMC 295243	
Howard Sidney # 7		AMC 295244	
Howard Sidney # 8		AMC 295245	
Howard Sidney # 9		AMC 325955	
Howard Sidney # 10		AMC 325955 AMC 325956	
Alison # 1		process of the first term of the control of the con	
Lisa # 1		AMC 312579	
Meredith # 1		AMC 312582 <	
Nancie # 1		AMC 312676	
		AMC 312677	
Susan # 1		AMC 312678-9	
Susan # 2		AMC 325951	
Susan # 3		AMC 325952 /)	<u>></u>
Susan # 4		AIVIL 320YOV3	
Susan # 5		AMC 325954-6/5	医原
Tracy # 1	•	AMC 312679	
		골유 <u>의</u>	Z Z Z
	²⁰ Claims		프유
			<u></u>
		L	=

RE 9/26/05
20/50

Land 1

DOUGLAS LODE CLAIMS

Sections 1 & 12, Township 24 South, Range 25 East Section 7, Township 24 South, Range 26 East G & S R M Cochise County, Arizona

Owner:

Chemical Lime Company (Formerly Chemstar Lime Company)

P.O. Box 985004

Fort Worth, TX 75185-5004

CLAIM NAME		BLM SERIAL NUMB	ER
Douglas Lode 1		AMC 326721	
Douglas Lode 2		AMC 326722 <	
Douglas Lode 3		AMC 326723 36	
Douglas Lode 3A		AMC 331174	
Douglas Lode 4		AMC 326724	
Douglas Lode 5		AMC 326725 <	
Douglas Lode 6		AMC 326726	
Douglas Lode 7		AMC 326727	
Douglas Lode 8		AMC 326728	
Douglas Lode 9		AMC 326729 <	
Douglas Lode 10		AMC 326730	
Douglas Lode 11	•	AMC 329405 /	
Douglas Lode 12	•	AMC 326732 /	A
Douglas Lode 13		AMC 326酒37 ==	5 B B B
Douglas Lode 14		AMC 326734 5	# ARC
Douglas Lode 15		AMC 326732 AMC 326733 AMC 326735 AMC 326735	TA-
	16 Claims	OHA OFFICE ARIZO	SEMEN SEMEN
			

RE 9/26/00

Douglas Millsite Claims

Sections 1 & 12, Township 24 South, Range 25 East Section 7, Township 24 South, Range 26 East G & S R M Cochise County, Arizona

Owner:

Chemical Lime Company (Formerly Chemstar Lime Company) P.O. Box 985004

Fort Worth, TX 75185-5004

CLAIM NAME	BLM SERIAL NUMBER
Douglas Millsite 1	AMC 326736
Douglas Millsite 2	AMC 326737
Douglas Millsite 3	AMC 326738
Douglas Millsite 4	AMC 326739
Douglas Millsite 5	AMC 326740 <
Douglas Millsite 6	AMC 326741
Douglas Millsite 7	AMC 326742
Douglas Millsite 8	AMC 326743

8 CLAIMS

RE 9/26/05

CEMETARY MILLSITE CLAIMS

Sections 1 & 12, Township 24 South, Range 26 East G & S R M Cochise County, Arizona

Owner:

Chemical Lime Company (Formerly Chemstar Lime Company)

P.O. Box 985004

Fort Worth, TX 75185-5004

CLAIM NAME

BLM SERIAL NUMBER

Cemetary

AMC 327294

1 Claim

ARIZONA STATE OFFICE STATE OFFICE

RE 9/20/07

United States Department of the Interior Bureau of Land Management

BUSINESS & SUPPORT SVCS DIV 222 N CENTRAL AVE PHOENIX, AZ 85004 -2203 Phone: (602) 417-9200

	Receipt	
No:	1131275	

Transaction #: 1170331

Date of Transaction: 08/17/2005

CUSTOMER: CHEMICAL LIME COMPANY INC

P O BOX 985004

FORT WORTH, TX 76185

LINE#	QTY	DESCRIPTION	REMARKS	UNIT PRICE	TOTAL
1	1.00	LOCATABLE MINERALS / MINING CLAIMS-NOT NEW-UNADJUD,ONE AUTH NO. ONLY / MINING CLAIM MONEY RECEIVED (455) CASES: AMC327294/\$6125.00	MAINT 2006 (49)	- n/a -	6125.00

TYPE: CHECK RECEIVED: 08/1 CHECK NO: 2000013234	/12/2005
	/16/2005

NAME: CHEMICAL LIME CO	#*************************************

REMARKS

This receipt was generated by the automated BLM Collections and Billing System and is a paper representation of a portion of the official electronic record contained therein.



RECEIVED
BUREAU OF
LAND MANAGEMENT

Jim Kelley
Vice President Mining & Exploration

2004 JUL 28 A 9: 26

ARIZONA STATE OFFICE PHOENIX, ARIZONA

July 27, 2004

Arizona Bureau of Land Management 2222 North Central Phoenix, AZ 85004

Attention: Records and Title Section

RE: 2004 Maintenance Fees

325951 327294 326721

3/2676 33/602 3028/2 3028/2 3028/2

312579 299902

295242 Se

In accordance with the Omnibus Budget Reconciliation Act of August 10, 1993 (Public Law 103-66, 107 Stat. 312), please find enclosed **Affidavits of Proof of Labor and/or Evidence of Payment** for the 2005 assessment year.

The owner of the mining claims is Chemical Lime Company (Formerly Chemstar Lime Company) and the current mailing address is P.O. Box 985004; Fort Worth, Texas 76185-5004.

\$6125.00

Also enclosed is our company check in the amount of \$6124.00 which represents the claim maintenance fee of \$125.00 per claim for the 2004 assessment year.

Please return the accounting advice confirmation for receipt and a BLM filestamped copy of the affidavit to the undersigned. If further information is needed, please inform the undersigned so that we may comply within the time required by law.

Sincerely,

Jim Kelley Vice-President

Mining and Exploration

49)

ENTERED INTO COMPUTER

8/30/04 aB

Chemical Lime Company
P.O. Box 985004, Fort Worth, Texas 76185-5004
3700 Hulen Street, Fort Worth, Texas 76107
Phone: (817) 732-8164 (800) 365-6724 Fax: (817) 732-8144

AFTER RECORDING RETURN TO:

Jim Kelley Chemical Lime Company P.O. Box 985004 Fort Worth, Texas 76185-5004 RECEIVED BUREAU OF LAND MANAGEMENT

2004 JUL 28 A 9: 215

ARIZONA STATE OFFICE PHOENIX, ARIZONA

AFFIDAVIT EVIDENCE OF PAYMENT OF ANNUAL MAINTENANCE FEE FOR 2005 IN LIEU OF ASSESSMENT WORK

This will serve as a notice that the owner of the mining claims/or mill sites listed on Exhibit "A" attached, intends to continue to hold the claims and/or mill sites located in the County of Cochise, State of Arizona, in the mining year ending Sept. 1, 2005.

The annual maintenance fee of \$125.00 for each mining claim or mill site as required under the Omnibus Budget Reconciliation Act of 1993 will be mailed to the Arizona State Office of the BLM on August 25, 2003 in the form of a check in the amount of \$6124.00 for the 49 claims/mill sites listed in the attached exhibit.

The owner of the mining claims/mill sites is:

Chemical Lime Company (Formerly Chemstar Lime Company) P.O. Box 985004 Fort Worth, Texas 76185-5004

The claims listed are held and claimed by the owner for the valuable mineral contained therein.

Dated this 16 day of July, 2004.

Jim Kelley
Vice-President
Mining and Exploration
Chemical Lime Company

State of Texas
County of Tarrant

Subscribed and sworn to before me this 1/6 day of $\overline{Ju/\sqrt{}}$, 2004.

Notary Public

SYLVIA A. FLORES
MY COMMISSION EXPIRES
February 28, 2006

RECEIVED BUREAU OF LAND MANAGEMENT

2004 JUL 28 A 9: 26

CEMETARY MILLSITE CLAIMS

Sections 1 & 12, Township 24 South, Range 26 East Cochise County, Arizona

ARIZONA STATE OFFICE PHOEMIX, ARIZONA

Owner:

Chemical Lime Company (Formerly Chemstar Lime Company)

P.O. Box 985004

Fort Worth, TX 75185-5004

CLAIM NAME

BLM SERIAL NUMBER

Cemetary

AMC 327294

1 Claim

RECEIVED
BUREAU OF
LAND MANAGEMENT

DOUGLAS LODE CLAIMS

2004 JUL 28 A 9:26

Sections 1 & 12, Township 24 South, Range 25 East Section 7, Township 24 South, Range 26 East Cochise County, Arizona ARIZONA STATE OFFICE PHOENIX, ARIZONA

Owner:

Chemical Lime Company (Formerly Chemstar Lime Company)

P.O. Box 985004

Fort Worth, TX 75185-5004

CLAIM NAME

BLM SERIAL NUMBER

Douglas Lode	1	AMC 326721 \
Douglas Lode	2	AMC 326722 \
Douglas Lode	3	AMC 326723 /
Douglas Lode	3A	AMC 331174
Douglas Lode	4	AMC 326724 \
Douglas Lode	5	AMC 326725
Douglas Lode	6	AMC 326726 /
Douglas Lode	7	AMC 326727
Douglas Lode	8	AMC 326728 (
Douglas Lode	9	AMC 326729
Douglas Lode	10	AMC 326730 ⁷
Douglas Lode	11	AMC 329405 —
Douglas Lode	12	AMC 326732 \
Douglas Lode	13	AMC 326733 (
Douglas Lode	14	AMC 326734 /
Douglas Lode	15	AMC 326735

16 Claims

RECEIVED BUREAU OF LAND MANAGEMENT

DOUGLAS MILLSITE CLAIMS

2004 JUL 28 A 9: 26

Sections 1 & 12, Township 24 South, Range 25 East Section 7, Township 24 South, Range 26 East Cochise County, Arizona ARIZONA STATE OFFICE PHOENIX. ARIZONA

Owner:

Chemical Lime Company (Formerly Chemstar Lime Company)

P.O. Box 985004

Fort Worth, TX 75185-5004

CLAIM NAME

BLM SERIAL NUMBER

Douglas Millsite Douglas Millsite Douglas Millsite Douglas Millsite Douglas Millsite	2 3 4 5	AMC 326736 AMC 326737 AMC 326738 AMC 326739 AMC 326740
		AMC 326738
		AMC 326739 \
•		AMC 326740 /
Douglas Millsite	6	AMC 326741
Douglas Millsite	7	AMC 326742)
Douglas Millsite	8	AMC 326743 [*]

8 CLAIMS

RECEIVED BUREAU OF LAND MANAGEMENT

2004 JUL 28 A 9: 26 **DOUGLAS PLANT PLACER CLAIMS**

Sections 1 & 12, Township 24 South, Range 25 East PHOENIX, ARIZOMA STATE OFFICE PHOENIX, ARIZOMA Cochise County, Arizona

Owner:

Chemical Lime Company (Formerly Chemstar Lime Company)

P.O. Box 985004

Fort Worth, TX 75185-5004

CLAIM NAME

BLM SERIAL NUMBER

•	
Howard Sidney # 1	AMC 312580 \
Howard Sidney # 2	AMC 312581 >
Howard Sidney # 3	AMC 299902 \
Howard Sidney # 4	AMC 299903 /
Howard Sidney # 5	AMC 295242 _\
Howard Sidney # 6	AMC 295243 \
Howard Sidney # 7	AMC 295244 /
Howard Sidney # 8	AMC 295245 /
Howard Sidney # 9	AMC 325955 \
Howard Sidney # 10	AMC 325956 [/]
Alison # 1	AMC 312579 —
Lisa # 1	AMC 312582 —
Meredith # 1	AMC 312676 \
Nancie # 1	AMC 312677)
Susan # 1	AMC 312678 /
Susan # 2	AMC 325951 \
Susan # 3	AMC 325952
Susan # 4	AMC 325953
Susan # 5	AMC 325954 [/]
Tracy # 1	AMC 312679 —

20 Claims

RECEIVED BUREAU OF LAND MANAGEMENT

LIME HILL LODE CLAIMS

2004 JUL 28 A 9:26

Sections 1, Township 24 South, Range 25 East Cochise County, Arizona ARIZONA STATE OFFICE PHOENIX, ARIZONA

Owner:

Chemical Lime Company (Formerly Chemstar Lime Company)

P.O. Box 985004

Fort Worth, TX 75185-5004

CLAIM NAME

BLM SERIAL NUMBER

LHL 1
LHL 2
LHL 3
LHL 3
LHL 4

AMC 331602
AMC 302834
AMC 302835
AMC 302835
AMC 302836

4 Claims

.Receipt . .

United States Department of the Interior Bureau of Land Management

BUSINESS & SUPPORT SVCS DIV 222 N CENTRAL AVE PHOENIX, AZ 85004 -2203 Phone: (602) 417-9200

	Receipt
No:	916959

Transaction #: 950948

Date of Transaction: 07/28/2004

CUSTOMER: CHEMICAL LIME CO

PO BOX 985004

FORT WORTH, TX 761185

LINE#	QTY	DESCRIPTION	REMARKS	UNIT PRICE	TOTAL
1	1	LOCATABLE MINERALS / MINING CLAIMS-NOT NEW-UNADJUD,ONE AUTH NO. ONLY / MINING CLAIM MONEY RECEIVED (455) CASES: AMC327294/\$6125.00	MAINT 2005 - 49	- n/a -	6125.00
			TOT	TAL: \$	6,125.00

		PAYMENT INFORMATION	
1	AMOUNT:	\$6,125.00	POSTMARKED: 07/23/2004
	TYPE:	CHECK	RECEIVED: 07/28/2004
	CHECK NO:	199693	
	NAME:	CHEMICAL LIME COMPANY PO BOX 985004 FORT WORTH TX 761185	

REMARKS	
	1

This receipt was generated by the automated BLM Collections and Billing System and is a paper representation of a portion of the official electronic record contained therein.

LEAD FILE NUMBERS						
Amc	295242	AMC 299902	AMC 302812	AMC 312579		
AMC.	312676	AMC 328951	AMC 396721	AMC 3075921		

AMC 329405, AMC 331174, AMC 331602

AMC NUMBER (S)	AMOUNT
295242 - 295245	40000
299902-299903	500 °0
302834-302836	300°°
312579-312582	40000
312676-312679	40000
325951-325956	600°°
326721-326730	1000000
326732-326743	120000
327294	100000
329405	10000
331174	10000
331602	10000
	46 - 90
TOTAL:	\$4900

AMC NUMBER (S)	AMOUNT
·	



Jim Kellev Vice President Mining & Exploration

July 25, 2003

Arizona Bureau of Land Management 2222 North Central Phoenix, AZ 85004

Attention: Records and Title Section

RE: 2004 Maintenance Fees

AMC 295242 AMC 299907 AMC 302812 AMC 312579 AMC 312676 AMC 325951 AMC 326721 AMC 327294

CERTIFIED MAIL RRR

AMC 329405 AMC 331174 AMC 331602

In accordance with the Omnibus Budget Reconciliation Act of August 10, 1993 (Public Law 103-66, 107 Stat. 312), please find enclosed Affidavits of Proof of Labor and/or Evidence of Payment for the 2003 assessment year.

The owner of the mining claims is Chemical Lime Company (Formerly Chemstar Lime Company) and the current mailing address is P.O. Box 985004; Fort Worth, Texas 76185-5004.

Also enclosed is our company check in the amount of \$ 4900.00 which represents the claim maintenance fee of \$100.00 per claim for the 2004 assessment year.

Please return the accounting advice confirmation for receipt and a BLM filestamped copy of the affidavit to the undersigned. If further information is needed, please inform the undersigned so that we may comply within the time required by law.

Sincerely,

Jim Kellev

Vice-President

Mining and Exploration

Chemical Lime Company P.O. Box 985004, Fort Worth, Texas 76185-5004 3700 Hulen Street, Fort Worth, Texas 76107 Phone: (817) 732-8164 (800) 365-6724 Fax: (817) 732-8144

> ENTERED IN COMPUTER RE 8/12/2003

AFTER RECORDING RETURN TO:

Jim Kelley Chemical Lime Company P.O. Box 985004 Fort Worth, Texas 76185-5004

AFFIDAVIT EVIDENCE OF PAYMENT OF ANNUAL MAINTENANCE FEE FOR 2004 IN LIEU OF ASSESSMENT WORK

This will serve as a notice that the owner of the mining claims/or mill sites listed on Exhibit "A" attached, intends to continue to hold the claims and/or mill sites located in the County of Cochise, State of Arizona, in the mining year ending Sept. 1, 2004.

The annual maintenance fee of \$100.00 for each mining claim or mill site as required under the Omnibus Budget Reconciliation Act of 1993 will be mailed to the Arizona State Office of the BLM on August 25, 2003 in the form of a check in the amount of \$ 4900.00 for the 49 claims/mill sites listed in the attached exhibit.

The owner of the mining claims/mill sites is:

Chemical Lime Company (Formerly Chemstar Lime Company) P.O. Box 985004 Fort Worth, Texas 76185-5004

The claims listed are held and claimed by the owner for the valuable mineral contained therein.

Dated this 15 day of July, 2003.

Jim Kelley Vice-President

Mining and Exploration

Chemical Lime Company

SYLVIA A. FLORES MY COMMISSION EXPIRES February 28, 2006

State of Texas County of Tarrant

Subscribed and sworn to before me this 15 day of $\overline{Ju/y} = 2003$

ENTERED IN COMPUTER RE 8/12/2003

CEMETARY MILLSITE CLAIMS

Sections 1 & 12, Township 24 South, Range 26 East Cochise County, Arizona

Owner:

Chemical Lime Company (Formerly Chemstar Lime Company)

P.O. Box 985004

Fort Worth, TX 75185-5004

CLAIM NAME

BLM SERIAL NUMBER

Cemetary

AMC 327294 -

1 Claim

ENTERED IN COMPUTER
RE 8/12/2003

STATE OFFICE PHOENIX, ARIZONA

LAND MANAGEMENT

DOUGLAS LODE CLAIMS

Sections 1 & 12, Township 24 South, Range 25 East Section 7, Township 24 South, Range 26 East Cochise County, Arizona

Owner:

Chemical Lime Company (Formerly Chemstar Lime Company)

P.O. Box 985004

Fort Worth, TX 75185-5004

CLAIM NAME

BLM SERIAL NUMBER

Douglas Lode	1	AMC 326721
Douglas Lode	2	AMC 326722
Douglas Lode	3	AMC 326723
Douglas Lode	3A	AMC 331174
Douglas Lode	4	AMC 326724
Douglas Lode	5	AMC 326725
Douglas Lode	6	AMC 326726
Douglas Lode	7	AMC 326727
Douglas Lode	8	AMC 326728
Douglas Lode	9	AMC 326729
Douglas Lode	10	AMC 326730
Douglas Lode	11	AMC 329405
Douglas Lode	12	AMC 326732
Douglas Lode	13	AMC 326733
Douglas Lode	14	AMC 326734
Douglas Lode	15	AMC 326735

16 Claims

2003 JUL 29 A 10: 0

LAND MANAGEMENT

ENTERED IN COMPUTER
RS_ 3(12)03

DOUGLAS MILLSITE CLAIMS

Sections 1 & 12, Township 24 South, Range 25 East Section 7, Township 24 South, Range 26 East Cochise County, Arizona

Owner:

Chemical Lime Company (Formerly Chemstar Lime Company)

P.O. Box 985004

Fort Worth, TX 75185-5004

CLAIM NA	AME	BLM SERIAL NUMBER
Douglas Millsite Douglas Millsite Douglas Millsite Douglas Millsite Douglas Millsite Douglas Millsite Douglas Millsite Douglas Millsite	2 2 3 4 4 5 5 6 7	AMC 326736 AMC 326737 AMC 326738 AMC 326739 AMC 326740 AMC 326741 AMC 326742 AMC 326743

8 CLAIMS

ARIZONA STATE OFFICE PHOENIX, ARIZONA

2003 JUL 29 A 10: 0b

RECTIVED
BUREAU OF
LAND MANAGEMENT

PWS 8/12/2003

DOUGLAS PLANT PLACER CLAIMS

Sections 1 & 12, Township 24 South, Range 25 East Section 7, Township 24 South, Range 26 East Cochise County, Arizona

Owner:

Chemical Lime Company (Formerly Chemstar Lime Company)

P.O. Box 985004

Fort Worth, TX 75185-5004

1	0	A	INA	IN	Λ	RΛ	
١		A	IIV	ΙIV	\mathbf{A}	IVI	$\overline{}$

BLM SERIAL NUMBER

Howard Sidney # 1		AMC 312580
Howard Sidney # 2		AMC 312581 -
Howard Sidney # 3		AMC 299902
Howard Sidney # 4		AMC 299903
Howard Sidney # 5		AMC 295242
Howard Sidney # 6		AMC 295243
Howard Sidney # 7		AMC 295244
Howard Sidney # 8		AMC 295245
Howard Sidney # 9		AMC 325955
Howard Sidney # 10		AMC 325956
Alison#1		AMC 312579
Lisa#1		AMC 312582
Meredith # 1		AMC 312676
Nancie # 1		AMC 312677
Susan # 1		AMC 312678
Suşan # 2		AMC 325951
Susan # 3		AMC 325952
Susan # 4		AMC 325953
Susan # 5		AMC 325954
Tracy # 1		AMC 312679
	20 Claims	md.

2003 JUL 29 A 10: 0

AND MANAGEMENT

ENTERED IN COMPUTER

RE 8/12/2003

LIME HILL LODE CLAIMS

Sections 1, Township 24 South, Range 25 East Cochise County, Arizona

Owner:

Chemical Lime Company (Formerly Chemstar Lime Company)

P.O. Box 985004

Fort Worth, TX 75185-5004

CLAIM	NAME
-------	------

BLM SERIAL NUMBER

LHL 1	AMC 331602
LHL 2	AMC 302834
LHL 3	AMC 302835
LHL 4	AMC 302836

4 Claims

ARIZONA STATE OFFICE PHOENIX, ARIZONA

BUREAU OF LAND MANAGEMENT

RE 8/12/03

United States Department of the Interior Bureau of Land Management

BUSINESS & SUPPORT SVCS DIV 222 N CENTRAL AVE PHOENIX, AZ 85004 -2203 Phone: (602) 417-9200 Receipt
No: 719647

Transaction #: 748821

Date of Transaction: 07/29/2003

CUSTOMER: CHEMICAL LIME CO

PO BOX 985004

FORT WORTH,TX 761185

LINE #	QTY	DESCRIPTION	REMARKS	UNIT PRICE	TOTAL
1	1.00	LOCATABLE MINERALS / MINING CLAIMS-NOT NEW-UNADJUD,ONE AUTH NO. ONLY / MINING CLAIM MONEY RECEIVED (455) CASES: AMC327294/\$4900.00	MAINT 2004 (49)	- n/a -	4900.00
			TO	TAI . \$4	900 00

		PAYMENT INFORMATION	V	
1	AMOUNT:	\$4,900.00	POSTMARKED:	07/25/2003
	TYPE:	: CHECK RECEIVED: 07/2		07/29/2003
	CHECK NO:	164605		
		NAME: CHEMICAL LIME COMPANY PO BOX 985004 FORT WORTH TX 761185		

REMARKS

This receipt was generated by the automated BLM Collections and Billing System and is a paper representation of a portion of the official electronic record contained therein.

∋ipt No.	529529	
ans No.	553744	

Kata Kata Kanada ing pangganggan sa Kata Kata Kata Kata Kata Kata Kata K	late and the same	
CNumber	Code	Amount
578247-398342	482	400
299902-299903	. \	200
302834-302836		300
312579		001
312582		100
312676-312678		300
312679		00/
325951-325954		400
JP955-30896		200
312588-312561		260
396721-326723		300
326724-326738		100
3967357-3319113		1200
1997 PAT-GE		100
329408		081
33174	.\	100
AL THE THE PARTY OF THE PARTY O		的孤的基

te of Doc	7/25/02
te of Rec't	7/29/02
rount Rec'd	4,900.00
ount Earned	4,900.00

480	POL
481	NOI
482	MAINT
396	TRANS
635	AMEND

LEAD FILE #'S		
AMC33/1602,3	3117	
329405 327294 32	CLUK	/
317579 315951 3	1017	1 0
301 811 200002 10	1500 M	Ce
AMC Number	はしより	
331605	Code:	Amount
	1987	100
	-	
		,
	1	
TOTAL		S
Date Entered: 8000	DAIR	
Date Verified: 9/11/02	2B	
9/11/-	0	

Date Earned: _

NOTES:



Chemical Lime

A Lhoist Group Company

July 26, 2002

CERTIFIED MAIL RER

Arizona Bureau of Land Management 2222 North Central Phoenix, AZ 85004

Attention: Records and Title Section

RE: 2003 Maintenance Fees

In accordance with the Omnibus Budget Reconciliation Act of August 10, 1993 (Public Law 103-66, 107 Stat. 312), please find enclosed Affidavits of Proof of Labor and/or Evidence of Payment for the 2003 assessment year.

The owner of the mining claims is Chemical Lime Company (Formerly Chemstar Lime Company) and the current mailing address is P.O. Box 985004; Fort Worth, Texas 76185-5004.

Also enclosed is our company check in the amount of \$ 4900.00 which represents the claim maintenance fee of \$100.00 per claim for the 2003 assessment year.

Please return the accounting advice confirmation for receipt and a BLM filestamped copy of the affidavit to the undersigned. If further information is needed, please inform the undersigned so that we may comply within the time required by law.

Sincerely,

Vice-President

Mining and Exploration

Chemical Lime Company P.O. Box 985004, Fort Worth, Texas 76185-5004 3700 Hulen Street, Fort Worth, Texas 76107 Phone: (817) 732-8164 (800) 365-6724 Fax: (817) 732-8144

AFTER RECORDING RETURN TO:

Jim Kelley Chemical Lime Company P.O. Box 985004 Fort Worth, Texas 76185-5004

AFFIDAVIT EVIDENCE OF PAYMENT OF ANNUAL MAINTENANCE FEE FOR 2002 IN LIEU OF ASSESSMENT WORK

This will serve as a notice that the owner of the mining claims/or mill sites listed on Exhibit "A" attached, intends to continue to hold the claims and/or mill sites located in the County of Cochise, State of Arizona, in the mining year ending Sept. 1, 2003.

The annual maintenance fee of \$100.00 for each mining claim or mill site as required under the Omnibus Budget Reconciliation Act of 1993 will be mailed to the Arizona State Office of the BLM on August 25, 2002 in the form of a check in the amount of \$4900.00 for the 49 claims/mill sites listed in the attached exhibit.

The owner of the mining claims/mill sites is:

Chemical Lime Company (Formerly Chemstar Lime Company) P.O. Box 985004 Fort Worth, Texas 76185-5004 ARIZONA STATE OFFICE PHOENIX, ARIZONA LAND MANAGEMEN

The claims listed are held and claimed by the owner for the valuable mineral contained therein.

Dated this 22 day of July, 2002.

Jim Kelley

Vice-President

Mining and Exploration Chemical Lime Company State of Texas
County of Tarrant

Subscribed and sworn to before me this 22 day of - Uuly, 2002.

Notary Public



CEMETARY MILLSITE CLAIMS

Sections 1 & 12, Township 24 South, Range 26 East Cochise County, Arizona

Owner:

Chemical Lime Company (Formerly Chemstar Lime Company)

P.O. Box 985004

Fort Worth, TX 75185-5004

CLAIM NAME

BLM SERIAL NUMBER

Cemetary

AMC 327294

1 Claim v

LAND MANAGEMENT

LAND MANAGEMENT

2002 JUL 25 A IO: 23

ARIZONA

STATE OFFICE

STATE OFFICE

DOUGLAS LODE CLAIMS

Sections 1 & 12, Township 24 South, Range 25 East Section 7, Township 24 South, Range 26 East Cochise County, Arizona

Owner:

Chemical Lime Company (Formerly Chemstar Lime Company)

P.O. Box 985004

Fort Worth, TX 75185-5004

CLAIM NAME

BLM SERIAL NUMBER

Douglas Lode 1 Douglas Lode 2 Douglas Lode 3 Douglas Lode 3A Douglas Lode 4 Douglas Lode 5 Douglas Lode 6 Douglas Lode 7 Douglas Lode 8 Douglas Lode 9 Douglas Lode 10 Douglas Lode 11 Douglas Lode 12 Douglas Lode 13 Douglas Lode 14 Douglas Lode 15	AMC 326721 AMC 326722 AMC 326723 AMC 331174 AMC 326724 AMC 326725 AMC 326726 AMC 326727 AMC 326727 AMC 326727 AMC 326730 AMC 326730 AMC 326730 AMC 326730 AMC 3267337 AMC 3267337 AMC 3267337	2002 JUL 25 A 10: 22	LAND MANAGEMENT BUREAU OF MANAGEMENT
--	---	----------------------	--

 \mathcal{U}'

16 Claims

DOUGLAS MILLSITE CLAIMS

Sections 1 & 12, Township 24 South, Range 25 East Section 7, Township 24 South, Range 26 East Cochise County, Arizona

Owner:

Chemical Lime Company (Formerly Chemstar Lime Company)

P.O. Box 985004

Fort Worth, TX 75185-5004

CLAIM NAME		BLM SERIAL NUMBER
Douglas Millsite 1 Douglas Millsite 2 Douglas Millsite 3 Douglas Millsite 4 Douglas Millsite 5 Douglas Millsite 6 Douglas Millsite 7 Douglas Millsite 8		AMC 326736 AMC 326737 AMC 326738 AMC 326739 AMC 326740 AMC 326741 AMC 326741 AMC 326742
2	8 CLAIMS	

D

ARIZONA STATE OFFICE MOENIX, ARIZONA AND MANAGEMENT

DOUGLAS PLANT PLACER CLAIMS

Sections 1 & 12, Township 24 South, Range 25 East Section 7, Township 24 South, Range 26 East Cochise County, Arizona

Owner:

Chemical Lime Company (Formerly Chemstar Lime Company)

P.O. Box 985004

Fort Worth, TX 75185-5004

CLAIM NAME	BLM SERIAL NUMBER
Howard Sidney # 1	AMC 312580
Howard Sidney # 2	AMC 312581
Howard Sidney # 3	AMC 299902
Howard Sidney # 4	AMC 299903
Howard Sidney # 5	AMC 295242
Howard Sidney # 6	AMC 295243
Howard Sidney # 7	AMC 295244
Howard Sidney # 8	AMC 295245
Howard Sidney # 9	AMC 325955
Howard Sidney # 10	AMC 325956
Alison # 1	AMC 312579
Lisa # 1	AMC 312582
Meredith # 1	AMC 312676
Nancie # 1	AMC 312677
Susan # 1	AMC 312678
Susan # 2	AMC 325951
Susan # 3	AMC 325952
Susan # 4	AMC 325953
Susan # 5	AMC 325954
Tracy # 1	AMC 312679
$^{\nu}\mathcal{O}$	

20 Claims

ARIZONA STATE OFFICE GACAYED BUREAU OF LAND NAMAGEMENT

LIME HILL LODE CLAIMS

Sections 1, Township 24 South, Range 25 East Cochise County, Arizona

Owner:

Chemical Lime Company (Formerly Chemstar Lime Company)

P.O. Box 985004

Fort Worth, TX 75185-5004


CLAIM NAME	BLM SERIAL NUMBER		
LHL 1	AMC 331602		
LHL 2	AMC 302834		
LHL 3	AMC 302835		
LHL 4	AMC 302836		

4 Claims /

AMC 302836

United States Department of the Interior Bureau of Land Management

BUSINESS & SUPPORT SVCS DIV 222 N CENTRAL AVE PHOENIX, AZ 85004 -2203 Phone: (602) 417-9200



Transaction #: 553744
Date of Transaction: 07/29/2002

CUSTOMER: CHEMICAL LIME CO
PO BOX 985004
FORT WORTH,TX 76185

LINE #	QTY	DESCRIPTION REMARKS		UNIT PRICE	TOTAL
1	1.00	LOCATABLE MINERALS / MINING CLAIMS-NOT NEW-UNADJUD,ONE AUTH NO. ONLY / MINING CLAIM MONEY RECEIVED (455) CASES: AMC327294/\$4900.00	MAINT 2003 (49)	- n/a -	4900.00
			TOTAL	: \$4	900.00

		PAYMENT INFORMATION		
1	AMOUNT:	\$4,900.00	POSTMARKED:	07/22/2002
	TYPE:	CHECK	RECEIVED:	07/25/2002
	CHECK NO:	125228		
		CHEMICAL LIME COMPANY PO BOX 985004 FORT WORTH TX 76185		

BEMARKS	
REMARKS	
	1

This receipt was generated by the automated BLM Collections and Billing System and is a paper representation of a portion of the official electronic record contained therein.

Receipt	No.	367241
Trans	No.	388926

AMC 295242

AMC 295242

AMC 302812

AMC 331602. **AMC Number** Code **Amount** 10000 4P6568 482 3000 302834-302836 299902-299903 20000 295242-295243 20000 312579-312582 40000 312676-312679 40000 325951-325956 60000 1000000 326721-326730 H 10000 329405 10000 331174 10000 331602 120000 326745 10000 TOTAL: 295244

AMC Number	Code	Amount
-	-	
	,	
	-	
	,	
		ž.
OTAL:	a topic Randon in it	\$

Date of Doc 08 28 2001 4900
Date of Rec't 08 28 2001
Amount Rec'd \$4900.00
Amount Earned \$4800.00

Date Entered: 10	19/2001 RWE
Date Verified:	
Sent to Accts:/	12/26/01
Date Earned:	

480	POL
481	NOI
482	MAINT
396	TRANS
635	AMEND

111117		
326744	is	closed

NOTES:



TELEFAX

		_	•	$\overline{}$	•	
Ch					> Y77	Δ
1 17	em	11'74	•		, , , , , ,	
		1-4		_		-

A Usois Group Company

Company: BLM

Fax: (602)417-9556

Joine at eff. 516

8-29-01

Ref. :

Chemical Lime Company

P.O. Box 985004

Fort Worll, TX 76185-5004

3700 Hulen Street

Fort Worth, TX 76107-6916

Phone: (817) 732-8164

Fax: (817) 732-8144

Page 1 of

Subject:

The gase than says group of labor the evidence of Jaymen is the one I should have sent with the list of claims.

The one that says affedavet evidence of gaymen is the one I think I sine to you nather than the correct one.

INTENDED ONLY FOR THE USE OF THE INDIVIDUAL OR ENTITY TO WITICH IT IS ADDRESSED MAY CONTAIN INFORMATION THAT IS PILIVILEGED, CONFIDENTIAL, AND EXEMIT FROM DISCLOSURE IV. If the reader of this message is not the intended recipient, or the employee or agent responsible for delivering age to the intended recipient, you are hereby notified that any discretional distribution or copying of this communication is strictly ted. If you have received this communication in creat, please notify as immediately by collect telephone, and return the original m to us at the above address win the U.S. Postal Service at our expense. Thank you

ENTERED IN COMPUTER

AFTER RECORDING RETURN TO:

Jim Kelley Chemical Lime Company P.O. Box 985004 Fort Worth, Texas 76185-5004

AFFIDAVIT EVIDENCE OF PAYMENT OF ANNUAL MAINTENANCE FEE FOR 2001 IN LIEU OF ASSESSMENT WORK

This will serve as a notice that the owner of the mining claims/or mill sites listed on Exhibit "A" attached, intends to continue to hold the claims and/or mill sites located in the County of Cochise, State of Arizona, in the mining year ending Sept. 1, 2002.

The annual maintenance fee of \$100.00 for each mining claim or mill site as required under the Omnibus Budget Reconciliation Act of 1993 will be mailed to the Arizona State Office of the BLM on August 25, 2001 in the form of a check in the amount of \$4900.00 for the 49 claims/mill sites listed in the attached exhibit.

The owner of the mining claims/mill sites is:

Chemical Lime Company (Formerly Chemstar Lime Company) P.O. Box 985004 Fort Worth, Texas 76185-5004

The claims listed are held and claimed by the owner for the valuable mineral contained therein.

Dated this 2/ day of Aug., 2001.

Jim Kelley
Vice-President
Mining and Exploration

Chemical Lime Company

State of Texas
County of Tarrant

Subscribed and sworp to before me this A day of lugar, 2001.

Notary Public

M M

OFFICIAL BEAL
Donna S. Beckman
State of Texas
y Commission Expires
August 13, 2005

ENTERED IN CONTUTER

AFTER RECORDING RETURN TO:

Jim Kelley Chemical Lime Company P.O. Box 985004 Fort Worth, TX 76185-5004

PROOF OF LABOR AND/OR EVIDENCE OF PAYMENT

Maintenance Fee for Assessment Year Beginning September 1, 2001

STATE OF TEXAS)) SS.
COUNTY OF TARRANT)
TO WHOM IT MAY CONCERN:	
in Exhibit "A" has paid the claim ma	the owner or claimant of the mining claim(s) listed aintenance fee of \$100.00 for each mining claim or Cochise , State of Arizona
	eptember 1, 2001, and intends to continue to hold
been posted on each claim or site or site on July 30, 2001; also on that da	ave been erected and notices required by law to have copies of such notices were in place on each claim or te, each corner monument bore or contained marking the mining claim to which it pertained and the name
Name and Address of Owner:	Chemical Lime Company (Formerly Chemstar Lime Company) P.O. Box 985004 Fort Worth, TX 76185-5004
Dated this 21 day of August	_, 2001

Vice-President
Exploration and Mining
Chemical Lime Company

Subscribed and sworn to before me this 2 day of 422 2001

Notary Public



ENTERED IN COMPUTER __.



Jim Kelley
Vice President Mining & Exploration



2001 AUG 28 A 9 21

July 26, 2001

Arizona Bureau of Land Management 2222 North Central Phoenix, AZ 85004

CERTIFIED MAIL RRR

Attention: Records and Title Section

RE: 2001 Maintenance Fees

In accordance with the Omnibus Budget Reconciliation Act of August 10, 1993 (Public Law 103-66, 107 Stat. 312), please find enclosed Affidavits of Proof of Labor and/or Evidence of Payment for the 2002 assessment year.

The owner of the mining claims is Chemical Lime Company (Formerly Chemstar Lime Company) and the current mailing address is P.O. Box 985004; Fort Worth, Texas 76185-5004.

Also enclosed is our company check in the amount of \$ 4900.00 which represents the claim maintenance fee of \$100.00 per claim for the 2002 assessment year.

Please return the accounting advice confirmation for receipt and a BLM filestamped copy of the affidavit to the undersigned. If further information is needed, please inform the undersigned so that we may comply within the time required by law.

Sincerely,

Jim Kelley Vice-President

Mining and Exploration

490

AFTER RECORDING RETURN TO:

Jim Kelley Chemical Lime Company P.O. Box 985004 Fort Worth, Texas 76185-5004



2001 AUG 28 A 9 21

AFFIDAVIT EVIDENCE OF PAYMENT OF ANNUAL MAINTENANCE FEE FOR 2001 IN LIEU OF ASSESSMENT WORK

This will serve as a notice that the owner of the mining claims/or mill sites listed on Exhibit "A" attached, intends to continue to hold the claims and/or mill sites located in the County of Cochise, State of Arizona, in the mining year ending Sept. 1, 2002.

The annual maintenance fee of \$100.00 for each mining claim or mill site as required under the Omnibus Budget Reconciliation Act of 1993 will be mailed to the Arizona State Office of the BLM on August 25, 2001 in the form of a check in the amount of \$ 4900.00 for the 49 claims/mill sites listed in the attached exhibit.

The owner of the mining claims/mill sites is:

Chemical Lime Company (Formerly Chemstar Lime Company) P.O. Box 985004 Fort Worth, Texas 76185-5004

The claims listed are held and claimed by the owner for the valuable mineral contained therein.

Dated this 2/day of 4, 2001.

Jim Kellev

Vice-President

Mining and Exploration

Chemical Lime Company

State of Texas County of Tarrant

Subscribed and sworp to before me this $\partial / day of day o$

ENTERED IN COMPUTER RE 10/19/2001



CEMETARY MILLSITE CLAIMS

2001 AUG 28 A 9 22

Sections 1 & 12, Township 24 South, Range 26 East

Cochise County, Arizona

Owner:

Chemical Lime Company (Formerly Chemstar Lime Company)

P.O. Box 985004

Fort Worth, TX 75185-5004

CLAIM NAME

BLM SERIAL NUMBER

Cemetary

AMC 327294 ~

1 Claim

DOUGLAS LODE CLAIMS

LACO PARTICIONENT

2001 AUG 28 A 9 22

Sections 1 & 12, Township 24 South, Range 25 East Section 7, Township 24 South, Range 26 East Cochise County, Arizona

Owner:

Chemical Lime Company (Formerly Chemstar Lime Company)

P.O. Box 985004

Fort Worth, TX 75185-5004

CLAIM NAME

BLM SERIAL NUMBER

Douglas Lode	1	AMC 326721 /
Douglas Lode	2	AMC 326722 /
Douglas Lode	3	AMC 326723 /
Douglas Lode	3A	AMC 331174 V
Douglas Lode	4	AMC 326724
Douglas Lode	5	AMC 326725
Douglas Lode	6	AMC 326726,
Douglas Lode	7	AMC 326727
Douglas Lode	8	AMC 326728
Douglas Lode		AMC 326729
Douglas Lode		AMC 326730 ⁴
Douglas Lode		AMC 329405 \
Douglas Lode		
Douglas Lode		AMC 326732 ,
Douglas Lode		AMC 326733 ,
Douglas Lode		AMC 326734 /
Douglas Loue	10	AMC 326735 /

16 Claims

DOUGLAS MILLSITE CLAIMS

ARRAGICA ALAMARIA

2001 AUG 28 A 9 22

Sections 1 & 12, Township 24 South, Range 25 East Section 7, Township 24 South, Range 26 East Cochise County, Arizona

Owner:

Chemical Lime Company (Formerly Chemstar Lime Company)

P.O. Box 985004

Fort Worth, TX 75185-5004

CLAIM NAME	BLM SERIAL NUMBER
Douglas Millsite 1	AMC 326736
Douglas Millsite 2	AMC 326737
Douglas Millsite 3	AMC 326738
Douglas Millsite 4	AMC 326739
Douglas Millsite 5	AMC 326740
Douglas Millsite 6	AMC 326741
Douglas Millsite 7	AMC 326742 ~
Douglas Millsite 8	AMC 326743

8 CLAIMS

LAKO MATABAHEN

DOUGLAS PLANT PLACER CLAIMS

2001 AUG 28 A 9 22

Sections 1 & 12, Township 24 South, Range 25 East Section 7, Township 24 South, Range 26 East Cochise County, Arizona

Owner:

Chemical Lime Company (Formerly Chemstar Lime Company)

P.O. Box 985004

Fort Worth, TX 75185-5004

CLAIM NAME

BLM SERIAL NUMBER

20 Claims

2001 AUG 28 A 9 22

LIME HILL LODE CLAIMS

Sections 1, Township 24 South, Range 25 East Cochise County, Arizona

Owner:

Chemical Lime Company (Formerly Chemstar Lime Company) P.O. Box 985004

Fort Worth, TX 75185-5004

CLAIM NAME	BLM SERIAL NUMBER
LHL 1	AMC 331602 √
LHL 2	AMC 302834 √
LHL 3	AMC 302835 √
LHL 4	AMC 302836 /

4 Claims

United States Department of the Interior

Bureau of Land Management
BUSINESS & SUPPORT SVCS DIV
222 N CENTRAL AVE
PHOENIX, AZ 85004 -2203
Phone: (602) 417-9200

		Rec	eipt		or and a second
No:	Jan Cont		36	7241	

Transac Date of	tion #: Transa	385926 ction: 08/28/2001			98 (1994)
	C	CHEMICAL LIME CO BOX 985004 FORT WORTH,TX 76185		**************************************	
LINE#		COMMODITY / SUBJECT / ACTION / PRODUCT		UNIT PRICE	TOTAL
1	1.00	LOCATABLE MINERALS / MINING CLAIMS-NOT NEW-UNADJUD, ONE AUTH NO. ONLY /	MAINT 2002	- n/a -	000 000

LINE #		COMMODITY / SUBJECT / ACTION / PRODUCT	- temptitio	PRICE	TOTAL
 1	1.00	LOCATABLE MINERALS / MINING CLAIMS-NOT NEW-UNADJUD,ONE AUTH NO. ONLY / MINING CLAIM MONEY RECEIVED (455)	MAINT 2002 (49)	- n/a -	\$4,900.00
				TOTAL:	\$4,900.00

1 AMOUN	T: \$4,900.00	POSTMARKED: 08/23/2001
TYP	E CHECK	RECEIVED: 08/28/2001
CHECK N	0 : 86602	L. State Say The Base State Control of the Control
NAM	E: CHEMICAL LINE COMPANY BOX 985004 FORT WORTH TX 76185	

The state of the s	DEMARKO
The section of the se	REMARKS
PHONE: SEE DOC	
1	

7		CASE SERIAL NUMBER INFORMATION
TRNS#	LINE#	CASES
385926	1	AMC327294/\$4900.00

This receipt was generated by the automated BLM Collections and Billings System and is a paper representation of a portion of the official electronic record contained therein.

Receipt	No.	367241	

Trans No. 385926

AMC Number	Code	Amount
327294	482	10000
302834-302836	1	30000
299902-299903	V	300°°
295242-295243	V .	300€
312579-312582		40000
312676-312679	V	40000
325951-325956	V	600°°
326721-326730	V (100000
316133 336145		H0000
329405	\ \ \ \ \ \ \ \ \ \ \ \ \ \ \ \ \ \ \	10000
331174	\vee	10000
331602	1	10000
336133		
326732-326743	/	130000
326745 295245	√ ,	10000
TOTAL: 295244		\$480000

Date of Doc 08 28 2001	4900
Date of Rec't <u>68 28 2001</u>	
Amount Rec'd \$4900.00	
Amount Found \$11800 000	

480	POL
481	NOI
482	MAINT
396	TRANS

LEAD	FILE	# ′ S	Am	C	29	5	2	42
					•			

AMC312579-AMC312676-AMC325951; AMC326721; AMC326745; AMC327394

AMC Number	Code	Amount
	ļ	
	100	
	<u> </u>	
	X	
-		
TOTAL:		\$

Date	Entered:	10	19	2001	RWS
				,	

Date Verified:

Sent to Accts: 12/26/61

Date Earned: _____

NOTES:

326744 is closed



TELEFAX

Chemical Lime

Company: BLM

Fax: (602)417-9556

nne at est 516

Date: 8-29-0/

Ref. :

Chemical Lime Company

P.O. Box 985004

Fort Worth, TX 76185-5004

3700 Hulen Street

Fort Worth, TX 76107-6916

Phone: (817) 732-8164

Fax: (817) 732-8144

Page 1 of

Subject:

The gaze than says group of labor the evidence of Jaymen is the one I should have sent the list of claims.

The one that says affidavit evidence of gaymen is the one I think I sine to you rather than the correct one.

MESSAGE IS INTENDED ONLY FOR THE USE OF THE INDIVIDUAL OR ENTITY TO WILICII IT IS ADDRESSED AND MAY CONTAIN INFORMATION THAT IS PRIVILEGED, CONFIDENTIAL, AND EXEMPT FROM DISCLOSURE UNDER APPLICABLE LAW. If the reader of this message is not the intended recipient, or the employee or agent responsible for delivering the manage to the intended recipient, or the intended recipient, you are hereby notified that any describation, distribution or copying of this communication is strictly the intended recipient, you are hereby notified that any describation, distribution or copying of this communication in crear, please notify as immediately by collect telephone, and return the original message to the intended this communication in crear, please notify as immediately by collect telephone, and return the original message to the intended to the contribution of the original message. to us at the above address wire the U.S. Postal Service at our expense. Thank you

ENTERED IN COMPUTER

AFTER RECORDING RETURN TO:

Jim Kelley Chemical Lime Company P.O. Box 985004 Fort Worth, Texas 76185-5004

AFFIDAVIT EVIDENCE OF PAYMENT OF ANNUAL MAINTENANCE FEE FOR 2001 IN LIEU OF ASSESSMENT WORK

This will serve as a notice that the owner of the mining claims/or mill sites listed on Exhibit "A" attached, intends to continue to hold the claims and/or mill sites located in the County of Cochise, State of Arizona, in the mining year ending Sept. 1, 2002.

The annual maintenance fee of \$100.00 for each mining claim or mill site as required under the Omnibus Budget Reconciliation Act of 1993 will be mailed to the Arizona State Office of the BLM on August 25, 2001 in the form of a check in the amount of \$ 4900.00 for the 49 claims/mill sites listed in the attached exhibit.

The owner of the mining claims/mill sites is:

Chemical Lime Company (Formerly Chemstar Lime Company) P.O. Box 985004 Fort Worth, Texas 76185-5004

The claims listed are held and claimed by the owner for the valuable mineral contained therein.

Dated this 2/ day of Aug., 2001.

Jim Kellev

Vice-President

Mining and Exploration

Chemical Lime Company

State of Texas County of Tarrant

Subscribed and sworp, to before me

OFFICIAL SEAL Donna S. Beckman State of Texas My Commission Expires

ENTERED IN COMPUTER R2 10/19/2001

AFTER RECORDING RETURN TO:

Jim Kelley Chemical Lime Company P.O. Box 985004 Fort Worth, TX 76185-5004

PROOF OF LABOR AND/OR EVIDENCE OF PAYMENT

Maintenance Fee for Assessment Year Beginning September 1, 2001

STATE OF TEXAS)) SS.
COUNTY OF TARRANT)
TO WHOM IT MAY CONCERN:	
in Exhibit "A" has paid the claim ma	the owner or claimant of the mining claim(s) listed intenance fee of \$100.00 for each mining claim or Cochise , State of Arizona
for the assessment year beginning Se such claims as authorized by the Gen	ptember 1, 2001, and intends to continue to hold
been posted on each claim or site or site on July 30, 2001; also on that da	ave been erected and notices required by law to have copies of such notices were in place on each claim or te, each corner monument bore or contained marking the mining claim to which it pertained and the name
Name and Address of Owner:	Chemical Lime Company (Formerly Chemstar Lime Company) P.O. Box 985004 Fort Worth, TX 76185-5004
/	

Dated this 2 day of August, 2001

Jim Kelley Vice-President

Exploration and Mining Chemical Lime Company

Subscribed and sworn to before me this 2 day of 44 and 2001

Notary Public



RS 10/19/2001



Jim Kelley
Vice President Mining & Exploration

PARENE OF LANCE OF SEMENT

2001 AUG 28 A 9: 21

ANTECHNICE POTENCIALIZATA

July 26, 2001

Arizona Bureau of Land Management 2222 North Central Phoenix, AZ 85004

CERTIFIED MAIL RRR

Attention: Records and Title Section

RE: 2001 Maintenance Fees

In accordance with the Omnibus Budget Reconciliation Act of August 10, 1993 (Public Law 103-66, 107 Stat. 312), please find enclosed **Affidavits of Proof of Labor and/or Evidence of Payment** for the 2002 assessment year.

The owner of the mining claims is Chemical Lime Company (Formerly Chemstar Lime Company) and the current mailing address is P.O. Box 985004; Fort Worth, Texas 76185-5004.

Also enclosed is our company check in the amount of \$ 4900.00 which represents the claim maintenance fee of \$100.00 per claim for the 2002 assessment year.

Please return the accounting advice confirmation for receipt and a BLM filestamped copy of the affidavit to the undersigned. If further information is needed, please inform the undersigned so that we may comply within the time required by law.

Sincerely,

Vice-President

Mining and Exploration

490

AFTER RECORDING RETURN TO:

Jim Kelley Chemical Lime Company P.O. Box 985004 Fort Worth, Texas 76185-5004



2001 AUG 28 A 9 21

AFFIDAVIT EVIDENCE OF PAYMENT OF ANNUAL MAINTENANCE FEE FOR 2001 IN LIEU OF ASSESSMENT WORK

This will serve as a notice that the owner of the mining claims/or mill sites listed on Exhibit "A" attached, intends to continue to hold the claims and/or mill sites located in the County of Cochise, State of Arizona, in the mining year ending Sept. 1, 2002.

The annual maintenance fee of \$100.00 for each mining claim or mill site as required under the Omnibus Budget Reconciliation Act of 1993 will be mailed to the Arizona State Office of the BLM on August 25, 2001 in the form of a check in the amount of \$4900.00 for the 49 claims/mill sites listed in the attached exhibit.

The owner of the mining claims/mill sites is:

Chemical Lime Company (Formerly Chemstar Lime Company) P.O. Box 985004 Fort Worth, Texas 76185-5004

The claims listed are held and claimed by the owner for the valuable mineral contained therein.

Dated this 2/day of 4up, 2001.

Jim Kellev

Vice-President

Mining and Exploration

Chemical Lime Company

State of Texas
County of Tarrant

Subscribed and sworn to before me

subscribed and sworn to before me this A day of Music, 200:

Notary Public

ENTERED IN COMPUTER
RE 10/19/2001



OFFICIAL SEAL
Donna S. Beckman
State of Texas
My Commission Expires
August 13, 2005

LANDERSKENT

CEMETARY MILLSITE CLAIMS

2001 AUS 28 A 9: 22

Sections 1 & 12, Township 24 South, Range 26 East

Cochise County, Arizona

Owner:

Chemical Lime Company (Formerly Chemstar Lime Company)

P.O. Box 985004

Fort Worth, TX 75185-5004

CLAIM NAME

BLM SERIAL NUMBER

Cemetary

AMC 327294 ~

1 Claim



DOUGLAS LODE CLAIMS

2001 AUG 28 A 9: 22

Sections 1 & 12, Township 24 South, Range 25 East
Section 7, Township 24 South, Range 26 East

Cochise County, Arizona

Owner:

Chemical Lime Company (Formerly Chemstar Lime Company)

P.O. Box 985004

Fort Worth, TX 75185-5004

CLAIM NAME

BLM SERIAL NUMBER

Douglas Lode	1	AMC 200704
~		AMC 326721 /
Douglas Lode	2	AMC 326722 /
Douglas Lode	3	AMC 326723 /
Douglas Lode	3A	AMC 331174 V
Douglas Lode	4	AMC 326724
Douglas Lode	5	AMC 326725 /
Douglas Lode	6	AMC 326726,
Douglas Lode	7	AMC 326727
Douglas Lode	8	AMC 326728 /
Douglas Lode	9	AMC 326729 /
Douglas Lode	10	AMC 326730 [^]
Douglas Lode	11	AMC 329405 ✓
Douglas Lode	12	AMC 326732 /
Douglas Lode	13	AMC 326733 /
Douglas Lode	14	AMC 326734 /
Douglas Lode	15	AMC 326735 /

16 Claims



DOUGLAS MILLSITE CLAIMS

2001 AUG 28 A 9: 22

Sections 1 & 12, Township 24 South, Range 25 East Section 7, Township 24 South, Range 26 East Cochise County, Arizona

Owner:

Chemical Lime Company (Formerly Chemstar Lime Company)

P.O. Box 985004

Fort Worth, TX 75185-5004

CLAIM NAME BLM SERIAL NUMBER Douglas Millsite 1 AMC 326736 Douglas Millsite 2 AMC 326737 Douglas Millsite 3 AMC 326738 --Douglas Millsite 4 AMC 326739 Douglas Millsite 5 AMC 326740 · Douglas Millsite 6 AMC 326741 Douglas Millsite 7 AMC 326742 ~ Douglas Millsite 8 AMC 326743 ~

8 CLAIMS

LAFO TYTI KOĞMENT

DOUGLAS PLANT PLACER CLAIMS

2001 AUG 28 A 9: 22

Sections 1 & 12, Township 24 South, Range 25 East Section 7, Township 24 South, Range 26 East Cochise County, Arizona

Owner:

Chemical Lime Company (Formerly Chemstar Lime Company)

P.O. Box 985004

Fort Worth, TX 75185-5004

CLAIM NAME

BLM SERIAL NUMBER

Howard Sidney # 1	AMC 312580 √
Howard Sidney # 2	AMC 312581 V
Howard Sidney # 3	AMC 299902 >
Howard Sidney # 4	AMC 299903 √
Howard Sidney # 5	AMC 295242 V
Howard Sidney # 6	AMC 295243
Howard Sidney # 7	AMC 326744 295244
Howard Sidney # 8	AMC 326745 295245
Howard Sidney # 9	AMC 325955
Howard Sidney # 10	AMC 325956 /
Alison # 1	AMC 312579 ✓
Lisa # 1	AMC 312582 ✓
Meredith # 1	AMC 312676 ✓
Nancie # 1	AMC 312677
Susan # 1	AMC 312678
Susan # 2	AMC 325951 √
Susan # 3	AMC 325952 /
Susan # 4	AMC 325953 /
Susan # 5	AMC 325954 /
Tracy # 1	AMC 312679 /

20 Claims

2001 AUG 28 A 9 22

LIME HILL LODE CLAIMS

Sections 1, Township 24 South, Range 25 East Cochise County, Arizona

Owner:

Chemical Lime Company (Formerly Chemstar Lime Company)

P.O. Box 985004

Fort Worth, TX 75185-5004

CLAIM NAME BLM SERI	AL NUMBER
LHL 1 AMC 33160 LHL 2 AMC 30283 LHL 3 AMC 30283 LHL 4 AMC 30283	_ 4

4 Claims

United States Department of the Interior **Bureau of Land Management**

BUSINESS & SUPPORT SVCS DIV 222 N CENTRAL AVE PHOENIX, AZ 85004 -2203 Phone: (602) 417-9200

Receipt 367241

No:

Transaction #: 385926 Date of Transaction: 08/28/2001

CUSTOMER: CHEMICAL LIME CO

BOX 985004 FORT WORTH,TX 76185

LINE#		COMMODITY / SUBJECT / ACTION / PRODUCT		UNIT PRICE	TOTAL
1	1.00	LOCATABLE MINERALS / MINING CLAIMS-NOT NEW-UNADJUD, ONE AUTH NO. ONLY / MINING CLAIM MONEY RECEIVED (455)	MAINT 2002 (49)	- n/a -	\$4,900.00
				TOTAL:	\$4,900.00

PAYMENT INFORMATION AMOUNT: \$4,900.00 POSTMARKED: 08/23/2001 TYPE: CHECK RECEIVED: 08/28/2001 **CHECK NO: 86602** NAME: CHEMICAL LINE COMPANY BOX 985004 FORT WORTH TX 76185

REMARKS	
PHONE: SEE DOC	

		CASE SERIAL NUMBER INFORMATION
TRNS#	LINE#	CASES
385926	1	AMC327294/\$4900.00

This receipt was generated by the automated BLM Collections and Billings System and is a paper representation of a portion of the official electronic record contained therein.

Amount Received: 9800.0 Date: $5-1/-00$ (A) Transaction #: 180405	oe 8	7.00)	312579-312676-3 319667-325951-3 327294-329405-3	32672	2/	2
AMC#	Code	\$\$\$\$\$	AMC#	Code	\$\$\$\$\$	
20 + 242 - 295 245	487	16001 -	- VS CO	1/9-	. 71	

AMC#	Code	\$\$\$\$\$
395242-295245		1
299902-299903		200.
302834-302836		300 -
312579		100 -
312676 -312679		400 -
312580-312581		200,
312582		100.
318816-318817-	482	200-
318818 - 318821-	3379	300-
318829-	482	1.00,
318833		100 -
318841 - 318842 -	(p	201-
318844		100.
318846-		100.
318857	V	200

AMC#	Code	\$\$\$\$\$
318859	482	100.
318861-		100.
318872 - 318876		500.
318890-		100,
318904-		100
318915-318920-		600
318930		100.
318939-318941-		300,
319694-319704-		1100.
319722-319727-		600
325951-325956		600-
326721-326730-		1000.
326732-326743-		1200
327294-		700.
329405-		100 =
331174-	1.	100. +
33/602 Entered: 8-	25.00	100.
Da	ite	-
Verified: 10	1/6/	100
Da	ite	
Sent to Accounts: \\\ \[\]	00	

Lead # 395242 - 399902 - 302812

480\$5	AMC 318818
481\$5	Closed by deusion
482\$100	6/2/1994
396\$5	Lapurd \$100 th
635\$5	a de la companya de l
379Refund	

Total: 9800.00

Date	
12/5/00	
Date	
	12/5/00

Earned by Accounts:	
---------------------	--

Date



Margaret Flowers Geology Assistant August 9, 2000 B.L.M. AX STATE OFFICE

Z000 AUG | | P 2: 52

PHO SKIN, ARIZONA

Certified Article Number P 972 013 081 SENDERS RECORD

CERTIFIED MAIL RRR

Arizona Bureau of Land Management 2222 North Central Phoenix, AZ 85004

Attention: Records and Title Section

Courtney Davidson

Re: 2001 Maintenance Fees

Dear Courtney:

In reference to our telephone conversation earlier this week, please find enclosed Chemical Lime Company's check in the amount of \$100.00 to supplement the 2001 Maintenenca Fees previously sent. Also enclosed, are copies of all documents previously sent to the California BLM.

Please return the accounting advice confirmation for receipt and a BLM file-stamped copy of the Affidavits of Proof of Labor and/or Evidence of Payment to the undersigned. If further information is needed, please inform the undersigned so that we may comply within the time required by law.

Sincerely,

Margaret Flowers Geology Assistant

Chemical Lime Company
P.O. Box 985004, Fort Worth, Texas 76185-5004
3700 Hulen Street, Fort Worth, Texas 76107
Phone: (817) 732-8164 (800) 365-6724 Fax: (817) 732-8144



Margaret Flowers Geology Assistant July 31, 2000

Certified Article Number

P 972 013 111

SENDERS RECORD

Arizona Bureau of Land Management 2222 North Central Phoenix ,AZ 85004

Attention: Records and Title Section

Re: 2001 Maintenance Fees

CERTIFIEDMAIL RRR

To Whom it May Concern:

In accordance with the Omnibus Budget Reconciliation Act of August 10, 1993 (Public Law 103-66, 107 Stat. 312), please find enclosed **Affidavits of Proof of Labor and/or Evidence of Payment** for the 2001 assessment year.

The owner of the mining claims is Chemical Lime Company (Formerly Chemstar Lime Company) and the current mailing address is P.O. Box 985004 Fort Worth, Texas 76185-5004.

Also enclosed is our company check in the amount of \$9700.00 which represents the claim maintenance fee of \$100.00 per claim for the 2001 assessment year.

Please return the accounting advice confirmation for receipt and a BLM filestamped copy of the affidavit to the undersigned. If further information is needed, please inform the undersigned so that we may comply within the time required by law.

Sincerely,

Margaret Flowers Geology Assistant

Phone: (817) 732-8164 (800) 365-6724 Fax: (817) 732-8144

AFTER RECORDING RETURN TO:

Margaret Flowers Chemical Lime Company P.O. Box 985004 Fort Worth, TX 76185-5004



PROOF OF LABOR AND/OR EVIDENCE OF PAYMENT

Maintenance Fee for Assessment Year Beginning September 1, 2001

STATE OF TEXAS) SS. COUNTY OF TARRANT)

TO WHOM IT MAY CONCERN:

This will serve as notice that the owner or claimant of the mining claim(s) listed in Exhibit "A" has paid the claim maintenance fee of \$100.00 for each mining claim or mill site for the assessment year beginning September 1, 2001 and intends to continue to hold such claims as authorized by the General Mining Law of 1872.

Name and Address of Owner:

Chemical Lime Company

(Formerly Chemstar Lime Company)

P.O. Box 985004

Fort Worth, TX 76185-5004

Dated this 4 Change of Accepted, 2000

Jim Kelle

Vice President of Mining & Exploration for Chemical Lime Company

Subscribed and sworn to before me

this Hth day of luxust, 2000

Notary Public



Douglas Lode Claims

Sections 1 & 12, Township 24 South, Range 25 East, and Section 7, Township 24 South, Range 26 East Cochise County Arizona

Owner:

Chemical Lime Company (Formerly Chemstar Lime Company)

P.O. Box 985004

Fort Worth, Texas 75185-5004

BLM Serial Number
AMC 326721
AMC 326722*
AMC 326723
AMC 331174 +
AMC 326724+
AMC 326725
AMC 326726
AMC 326727
AMC 326728
AMC 326729⊁
AMC 326730 ∨
AMC 329405₹
AMC 326732
AMC 326733*
AMC 326734
AMC 326735

16 CLAIMS

24

ARIZUM SIMTE OFFICE PHOENIX, MILEONI Aug 7 | 159 All 1990

16)

ENTERED IN COMPUTER

Sand Sand Sand

Douglas Millsite Claims

Sections 1 & 12, Township 24 South, Range 25 East, and Section 7, Township 24 South, Range 26 East Cochise County, Arizona

Owner:

Chemical Lime Company (Formerly Chemstar Lime Company)

P.O. Box 985004

Fort Worth, Texas 75185-5004

Claim Name:	BLM Serial Number
DOUGLAS MILLSITE 1 DOUGLAS MILLSITE 2 DOUGLAS MILLSITE 3 DOUGLAS MILLSITE 4 DOUGLAS MILLSITE 5 DOUGLAS MILLSITE 6 DOUGLAS MILLSITE 7 DOUGLAS MILLSITE 8	AMC 326736 AMC 326737 AMC 326738 AMC 356739 AMC 326740 AMC 326741 AMC 326742 AMC 326742 AMC 326743
& CLAIMS	NE 7 11 59 MI 10 STATE OFFICE AUTOMA

ENTERED IN COMPUTER

Sa8-25-00

Douglas Plant Placer Claims

Sections 1 & 12, Township 24 South, Range 25 East, and Section 7, Township 24 South, Range 26 East Cochise County Arizona

Owner:

Chemical Lime Company (Formerly Chemstar Lime Company)

P.O. Box 985004

Fort Worth, Texas 75185-5004

Claim Name: BLM Serial Number	
HOWARD SIDNEY #1 AMC 312580	
HOWARD SIDNEY #2 AMC 312581	
HOWARD SIDNEY #3 AMC 299902	-
HOWARD SIDNEY #4 AMC-295242 39990	3
HS #5 AMC 295242	
HS #6 AMC 295243	
HS #7 AMC 295244	
HS #8 AMC 295245	
ALISON #1. AMC 312579	
LISA #1 AMC 312582	
MEREDITH #.1 AMC 312676	
NANCIE #1 AMC 312677	
SUSAN #1 AMC 312678	
TRACY #1. AMC 312679	

14 CLAIMS



Lime Hill Lode Claims

Section 1, Township 24, South, Range 25 East Cochise County, Arizona

Owner:

Chemical Lime Company (Formerly Chemstar Lime Company)

P.O. Box 985004

Fort Worth, Texas 75185-5004

Claim Name:	BLM Serial Number
LHL 1	AMC 331602*
LHL 2	AMC 302834
LHL 3	AMC 302835
LHL 4	AMC 302836

4 CLAIMS ok



Douglas Placer Claims

Sections 1 & 12, Township 24 South, Range 25 East Cochise County Arizona

Owner:

Chemical Lime Company (Formerly Chemstar Lime Company)

P.O. Box 985004

Fort Worth, Texas 75185-5004

Claim Name:	<u>BLM Serial Number</u>
HOWARD SIDNEY #1	AMC 325955 ^k
HOWARD SIDNEY #2	AMC 325956×
SUSAN 2	AMC 325951
SUSAN 3	AMC 325952×
SUSAN 4	AMC 325953 [×]
SUSAN 5	AMC 325954*
V.	

6 CLAIMS

NO 7 11 59 III 00 III 0

ENTERED IN COMPUTER

So 8-25-00

Stardust Project

Sections 10-15, 23 & 24, Township 3 South, Range 15 East, G. & S.R.M. Section 7, Township 24 South, Range 26 East Gila County, Arizona

Owner:

Chemical Lime Company (Formerly Chemstar Lime Company)

P.O. Box 985004

Fort Worth, Texas 75185-5004

	Claim Name:	BLM Ser	ial Number		
	SDL 15	AMC 31	318816		
	SDL 16	AMC 31	318817		
Ame 318818	SDL 17 CLOSED	AMC 31	3188 18		
	SDL 18	AMC 31	3188019		770
	SDL 19	AMC 31	3/88=30		E B B
	SDL 20	AMC 31	3 188 21		D TO
	SDL 28	AMC 31	318829	Section 1975	
	SDL 32	AMC 31	318833	59 M 100	50
	SDL 40	AMC 31	318841		SE S
	SDL 41	AMC 31	318842	-73	782
	SDL 43	AMC 31	318844	8	
	SDL 45	AMC 31	318846		
	SDL 56	AMC 31	318857		
	SDL 58	AMC 31	318859		
	SDL 60	AMC 31	318861		
	SDL 71	AMC 31	318872		
	SDL 72	AMC 31	318873		
	SDL 73	AMC 31	318874		
	SDL 74	AMC 31	218875		
	SDL 75	AMC 31	318876		
	SDL 89	AMC 31	318890		
	SDL 103	AMC 31	318904		
	SDL 114	AMC 31	318915		
	SDL 115	AMC 31	318916-		
	SDL 116	AMC 31	318917		
	SDL 117	AMC 31	.318918		
	SDL 118	AMC 31	318919		
	SDL 119	AMC 31	3189 20		
	SDL 129	AMC 31	318930		
	SDL 138	AMC 31	318939	and the second	July 15g
	SDL 139	AMC 31	318940	/30	
	SDL 140	AMC 31	318941	()	/
	31			The second second	

31 CLAIMS

10/11/00 with to person of m

ENTERED IN COMPUTER

Stardust Project

Sections 10-15, 23 & 24, Township 3 South, Range 15 East, G. & S.R.M. Section 7, Township 24 South, Range 26 East Gila County, Arizona

Owner:

Chemical Lime Company (Formerly Chemstar Lime Company)

P.O. Box 985004

SDL 139

SDL 140

32

Fort Worth, Texas 75185-5004

<u>C1</u>	laim Name:	BLM Serial Nu	<u>mber</u>		
	DL 15	AMC 31			
SI	DL 16	AMC 31			
	DL 17 CLOSE D Deusin 6/2/94	AMC 31	22	-13	
	DL 18	AMC 31 .	70	5	700
	DL 19	AMC 31	59.		5 g 3
	DL 20	AMC 31			335
SI	DL 28	AMC 31	No. 1 Telescope	Market of the	
SI	DL 32	AMC 31		Un Go	20
SI	DL 40	AMC 31	35		133
SD	DE 41	AMC 31	51.1	~	785
SE	DL 43	AMC 31		=	
SD	DL 45	AMC 31			
SE	DL 56	AMC 31			
SE	DL 58	AMC 31			
SD	DL 60	AMC 31			
SD	DL 71	AMC 31			
SD	DL 72	AMC 31			
SE	QL 73	AMC 31			
SD	DL 74	AMC 31	x Q)	
SI	DL 75	AMC 31			
SD	DL 89	AMC 31	Rox	1	
SE	DL 103	AMC 31	V V		
SD	DL 114	AMC 31	D 91		
SE	DL 115	AMC 31	Jo "		
SD	DL 116	AMC 31 (h K		
SD	DL 117	AMC 31			
SD	DL 118	AMC 31			
	DL 119	AMC 31			
	DL 129	AMC 31			
	DL 138	AMC 31			

31 CLAIMS

ENTERED IN COMPUTER

AMC 31

AMC 31

Case

Cemetary Millsite Claims

Sections 1 & 12, Township 24 South, Range 26 East Cochise County, Arizona

Owner:

Chemical Lime Company (Formerly Chemstar Lime Company)

P.O. Box 985004

Fort Worth, Texas 75185-5004

Claim Name:

BLM Serial Number

CEMETARY

AMC 327294.

1 CLAIM

RECEIVED
LAND VILLAGE AND OF
AUG 7 11 5= AN '00
PHOENING ARTZONA
PHOENING

ENTERED IN COMPUTER

Pedregosa Mountain's Claims

Sections 18, 19 & 30, Township 21 South, Range 30 East Cochise County, Arizona

Owner:

Chemical Lime Company (Formerly Chemstar Lime Company)

P.O. Box 985004

Fort Worth, Texas 75185-5004

Claim Name:		BLM Serial Number		
PML 28 PML 29 PML 30 PML 31 PML 32 PML 33 PML 34 PML 35 PML 36 PML 36 PML 37 PML 38 PML 56 PML 57 PML 58 PML 59 PML 60 PML 61		AMC 319694* AMC 319695* AMC 319696* AMC 319698* AMC 319699* AMC 319700* AMC 319701* AMC 319702* AMC 319702* AMC 319702* AMC 319722* AMC 319722* AMC 319722* AMC 319723* AMC 319724* AMC 319725* AMC 319726* AMC 319726* AMC 319727	100° 7 11 59 11 °00	RECEIVED RECEIVED
17	17 CLAIMS			

ENTERED IN COMPUTER

10/10/00

10/00

10/00

10/00

10/00

10/00

10/00

10/00

10/00

10/00

10/00

10/00

10/00

10/00

10/00

10/00

10/00

10/00

10/00

10/00

10/00

10/00

10/00

10/00

10/00

10/00

10/00

10/00

10/00

10/00

10/00

10/00

10/00

10/00

10/00

10/00

10/00

10/00

10/00

10/00

10/00

10/00

10/00

10/00

10/00

10/00

10/00

10/00

10/00

10/00

10/00

10/00

10/00

10/00

10/00

10/00

10/00

10/00

10/00

10/00

10/00

10/00

10/00

10/00

10/00

10/00

10/00

10/00

10/00

10/00

10/00

10/00

10/00

10/00

10/00

10/00

10/00

10/00

10/00

10/00

10/00

10/00

10/00

10/00

10/00

10/00

10/00

10/00

10/00

10/00

10/00

10/00

10/00

10/00

10/00

10/00

10/00

10/00

10/00

10/00

10/00

10/00

10/00

10/00

10/00

10/00

10/00

10/00

10/00

10/00

10/00

10/00

10/00

10/00

10/00

10/00

10/00

10/00

10/00

10/00

10/00

10/00

10/00

10/00

10/00

10/00

10/00

10/00

10/00

10/00

10/00

10/00

10/00

10/00

10/00

10/00

10/00

10/00

10/00

10/00

10/00

10/00

10/00

10/00

10/00

10/00

10/00

10/00

10/00

10/00

10/00

10/00

10/00

10/00

10/00

10/00

10/00

10/00

10/00

10/00

10/00

10/00

10/00

10/00

10/00

10/00

10/00

10/00

10/00

10/00

10/00

10/00

10/00

10/00

10/00

10/00

10/00

10/00

10/00

10/00

10/00

10/00

10/00

10/00

10/00

10/00

10/00

10/00

10/00

10/00

10/00

10/00

10/00

10/00

10/00

10/00

10/00

10/00

10/00

10/00

10/00

10/00

10/00

10/00

10/00

10/00

10/00

10/00

10/00

10/00

10/00

10/00

10/00

10/00

10/00

10/00

10/00

10/00

10/00

10/00

10/00

10/00

10/00

10/00

10/00

10/00

10/00

10/00

10/00

10/00

10/00

10/00

10/00

10/00

10/00

10/00

10/00

10/00

10/00

10/00

10/00

10/00

10/00

10/00

10/00

10/00

10/00

10/00

10/00

10/00

10/00

10/00

10/00

10/00

10/00

10/00

10/00

10/00

10/00

10/00

10/00

10/00

10/00

10/00

10/00

10/00

10/00

10/00

10/00

10/00

10/00

10/00

10/00

10/00

10/00

10/00

10/00

10/00

10/00

10/00

10/00

10/00

10/00

10/00

10/00

10/00

10/00

10/00

10/00

United States Department of the Interior

Bureau of Land Management
BUSINESS & SUPPORT SVCS DIV
222 N CENTRAL AVE PHOENIX, AZ 85004 -2203 Phone: (602) 417-9200

	Receipt	
No:	167343	

Transaction #: 180402 Date of Transaction: 08/11/2000 CUSTOMER: CHEMICAL LIME CO BOX 985004 FORT WORTH, TX 76185

LINE #	QTY	COMMODITY / SUBJECT / ACTION / PRODUCT	REMARKS	UNIT PRICE	TOTAL
1	1	LOCATABLE MINERALS / MINING CLAIMS-ACCOUNTS/UNADJUDICATED / MINING CLAIM MONEY RECEIVED (455)	MAINT 2001 (98)	- n/a -	\$9,800.00
			TC	ΤΔΙ.	\$9 800 00

		PAYMENT INFORMA	TION
1	AMOUNT:	\$9,700.00	POSTMARKED: 08/04/2000
TYF	TYPE:	CHECK	RECEIVED: 08/07/2000
	CHECK NO:	42279	***
		CHEMICAL LIME COMPANY BOX 985004 FORT WORTH TX 76185	
2	AMOUNT:	\$100.00	POSTMARKED: N/A
	TYPE:	CHECK	RECEIVED: 08/11/2000
	CHECK NO:	42490	
	Charles and Carlotte Control	CHEMICAL LIME COMPANY BOX 985004 FORT WORTH TX 76185	

	REMARKS	-
L		***********

CASE SERIAL NUMBER INFORMATION					
TRNS#	TRNS # LINE # CASES				
180402	1	AMC319694			

This receipt was generated by the automated BLM Collections and Billings System and is a paper representation of a portion of the official electronic record contained therein.

RUN TIME:12:31 GEO STATE:

UNITED STATES DEPARTMENT OF INTERIOR BUREAU OF LAND MANAGEMENT

PAGE: 1 RUN DATE: 08/23/00

CLAIM NAME/NUMBER INDEX

ACTIVE CLAIMS

County: GILA

	<u>Serial</u>			LEGAL	DESC			Location	Case
Claim Name/Number	No.	Claimant(s)	ME	TWN		SEC	Subdv	Date	Closed
001 100	AMO010001	OUEMON LIME OO	R	00000					<u> </u>
SDL 103	AMC318904	CHEMICAL LIME CO	14	00308	0150E	013		12/28/1991	
CDL 114	AMC318915	CHEMICAL LIME CO	4.4	00000	01505	014	SW SE	12/28/1991	
SDL 114	AMC318916	CHEMICAL LIME CO	14	0030S				12/29/1991	
SDL 115		CHEMICAL LIME CO	14	0030S	0150E		SW SE	12/29/1991	
SDL 116	AMC318917	CHEMICAL LIME CO	14	0030S			NE NW	12/29/1991	
SDL 117	AMC318918	CHEMICAL LIME CO	14	0030S	0150E		NE NW	12/29/1991	
SDL 118	AMC318919	CHEMICAL LIME CO	14	0030S	0150E		NE NW	12/29/1991	
SDL 119	AMC318920	CHEMICAL LIME CO	14	0030S	0150E		NE NW	12/29/1991	
SDL 129	AMC318930	CHEMICAL LIME CO	14	0030S	0150E	013		12/29/1991	
SDL 138	AMC318939	CHEMICAL LIME CO	14	0030S	0150E	013		12/30/1991	
					0160E	018	NW	12/30/1991	
SDL 139	AMC318940	CHEMICAL LIME CO	14	0030S	0150E	013		12/30/1991	
					0160E	018	NW	12/30/1991	
SDL 140	AMC318941	CHEMICAL LIME CO	14	0030S	0150E	013	NE	12/30/1991	
-					0160E	018	NW SW	12/30/1991	
SDL 15	AMC318816	CHEMICAL LIME CO	14	0030S	0150E	010	SW SE	12/16/1991	
SDL 16	AMC318817	CHEMICAL LIME CO	14	0030S	0150E	010	SW SE	12/16/1991	
SDL 18	AMC318819	CHEMICAL LIME CO	14	0030S	0150E	015	NE NW	12/16/1991	
SDL 19	AMC318820	CHEMICAL LIME CO	14	0030S	0150E	015	NE NW	12/16/1991	
SDL 20	AMC318821	CHEMICAL LIME CO	14	0030S	0150E	015	NE NW	12/16/1991	
SDL 28	AMC318829	CHEMICAL LIME CO	14	0030S	0150E	010	SE	12/17/1991	
SDL 32	AMC318833	CHEMICAL LIME CO	14	0030S	0150E	015	NE	12/17/1991	
SDL 40	AMC318841	CHEMICAL LIME CO	14	0030S	0150E	010	SE	12/17/1991	
						011		12/17/1991	
SDL 41	AMC318842	CHEMICAL LIME CO	14	0030S	0150E	010	SE	12/17/1991	
						011		12/17/1991	
SDL 43	AMC318844	CHEMICAL LIME CO	14	0030S	0150E	010		12/17/1991	

^{*} DISCLOSURE * ALL INFORMATION RECEIVED IN THIS OFFICE MAY NOT YET BE LISTED ON THIS REPORT. NAMES AND ADDRESSES ARE ENTERED AS THEY APPEAR ON THE LOCATION NOTICE OR ARE ABBREVIATED TO FIT LIMITED SPACE; THEREFORE THEY MAY NOT APPEAR IN THE EXPECTED SEQUENCE. A BLANK LATEST ASSESSMENT YEAR IN THIS REPORT DOES NOT CONSTITUTE AN ABANDONED CLAIM.

RUN TIME:12:31 GEO STATE:

UNITED STATES DEPARTMENT OF INTERIOR BUREAU OF LAND MANAGEMENT

PAGE: 2 RUN DATE: 08/23/00

CLAIM NAME/NUMBER INDEX

ACTIVE CLAIMS

Claim Name/Number	<u>Serial</u> <u>No.</u>	Claimant(s)	ME TWI	AL DESC RANG	SEC	Subdy	Location Date	Case Closed
					011	SW	12/17/1991	
SDL 45	AMC318846	CHEMICAL LIME CO	14 0030	S 0150E	•	NW	12/17/1991	
					015	NE	12/17/1991	
SDL 56	AMC318857	CHEMICAL LIME CO	14 0030	S 0150E	011	SW	12/18/1991	
SDL 58	AMC318859	CHEMICAL LIME CO	14 0030	S 0150E	011	SW	12/18/1991	
SDL 60	AMC318861	CHEMICAL LIME CO	14 0030	S 0150E	014	NW	12/18/1991	
SDL 71	AMC318872	CHEMICAL LIME CO	14 0030	S 0150E	011	SW SE	12/18/1991	
SDL 72	AMC318873	CHEMICAL LIME CO	14 0030	S 0150E	011	SW SE	12/18/1991	
SDL 73	AMC318874	CHEMICAL LIME CO	14 0030	S 0150E	011	SW SE	12/18/1991	
SDL 74	AMC318875	CHEMICAL LIME CO	14 0030	S 0150E	014	NE NW	12/18/1991	
SDL 75	AMC318876	CHEMICAL LIME CO	14 0030	S 0150E	014	NE NW	12/18/1991	
SDL 89	AMC318890	CHEMICAL LIME CO	14 0030	S 0150E	014	NE	12/28/1991	

^{*} DISCLOSURE * ALL INFORMATION RECEIVED IN THIS OFFICE MAY NOT YET BE LISTED ON THIS REPORT. NAMES AND ADDRESSES ARE ENTERED AS THEY APPEAR ON THE LOCATION NOTICE OR ARE ABBREVIATED TO FIT LIMITED SPACE; THEREFORE THEY MAY NOT APPEAR IN THE EXPECTED SEQUENCE. A BLANK LATEST ASSESSMENT YEAR IN THIS REPORT DOES NOT CONSTITUTE AN ABANDONED CLAIM.

RUN TIME:12:46 GEO STATE:

UNITED STATES DEPARTMENT OF INTERIOR BUREAU OF LAND MANAGEMENT

PAGE: 4 RUN DATE: 08/23/00

CLAIM NAME/NUMBER INDEX

ACTIVE, CLOSED CLAIMS

Claim Name/Number	Serial No.	Claimant(s)	 ME R	LEGAL TWN	DESC RANGE	 SEC	Subdy	Location Date	<u>Case</u> <u>Closed</u>
SDL 152	AMC318953	CHEMSTAR LIME CO	14	0030S	0160E	018	SW	12/30/1991	08/31/1993
SDL 153	AMC318954	CHEMSTAR LIME CO	14	0030S	0160E	018	SW	12/30/1991	08/31/1993
						019	NW	12/30/1991	08/31/1993
SDL 16	AMC318817	CHEMICAL LIME CO	14	0030S	0150E	010	SW SE	12/16/1991	
SDL 17	AMC318818	CHEMSTAR LIME CO	14	0030S	0150E	010	SW SE	12/16/1991	08/31/1993
SDL 18	AMC318819	CHEMICAL LIME CO	14	0030S	0150E	015	NE NW	12/16/1991	
SDL 19	AMC318820	CHEMICAL LIME CO	14	0030S	0150E	015	NE NW	12/16/1991	
SDL 2	AMC318803	CHEMSTAR LIME CO	14	0030S	0150E	010	SW	12/16/1991	08/31/1993
SDL 20	AMC318821	CHEMICAL LIME CO	14	0030S	0150E	015	NE NW	12/16/1991	
SDL 21	AMC318822	CHEMSTAR LIME CO	14	0030S	0150E	015	NE NW	12/16/1991	08/31/1993
SDL 22	AMC318823	CHEMSTAR LIME CO	14	0030S	0150E	015	NE NW SW SE	12/16/1991	08/31/1993
SDL 23	AMC318824	CHEMSTAR LIME CO	14	0030S	0150E	015	SW SE	12/16/1991	08/31/1993
SDL 24	AMC318825	CHEMSTAR LIME CO	14	0030S	0150E	015	SW SE	12/16/1991	08/31/1993
SDL 25	AMC318826	CHEMSTAR LIME CO	14	0030S	0150E	015	SW SE	12/16/1991	08/31/1993
SDL 26	AMC318827	CHEMSTAR LIME CO	14	0030S	0150E	015	SW SE	12/16/1991	08/31/1993
SDL 27	AMC318828	CHEMSTAR LIME CO	14	0030S	0150E	010	SE	12/17/1991	08/31/1993
SDL 28	AMC318829	CHEMICAL LIME CO	14	0030S	0150E	010	SE	12/17/1991	
SDL 29	AMC318830	CHEMSTAR LIME CO	14	0030S	0150E	010	SE	12/17/1991	08/31/1993
SDL 3	AMC318804	CHEMSTAR LIME CO	14	0030S	0150E	010	SW	12/16/1991	08/31/1993
SDL 30	AMC318831	CHEMSTAR LIME CO	14	0030S	0150E	010	SE	12/17/1991	08/31/1993
SDL 31	AMC318832	CHEMSTAR LIME CO	14	0030S	0150E	015	NE	12/17/1991	08/31/1993
SDL 32	AMC318833	CHEMICAL LIME CO	14	0030S	0150E	015	NE	12/17/1991	
SDL 33	AMC318834	CHEMSTAR LIME CO	14	0030S	0150E		NE	12/17/1991	08/31/1993
SDL 34	AMC318835	CHEMSTAR LIME CO	14	0030S	0150E	015		12/17/1991	08/31/1993
SDL 35	AMC318836	CHEMSTAR LIME CO	14	0030S	0150E	015	NE SE	12/17/1991	08/31/1993
SDL 36	AMC318837	CHEMSTAR LIME CO	14	0030S	0150E	015	SE	12/17/1991	08/31/1993
SDL 37	AMC318838	CHEMSTAR LIME CO	14	0030S	0150E	015	SE	12/17/1991	08/31/1993
SDL 38	AMC318839	CHEMSTAR LIME CO	14	0030S	0150E	015	SE	12/17/1991	08/31/1993
SDL 39	AMC318840	CHEMSTAR LIME CO	14	0030S	0150E	015	SE	12/17/1991	08/31/1993

^{*} DISCLOSURE * ALL INFORMATION RECEIVED IN THIS OFFICE MAY NOT YET BE LISTED ON THIS REPORT. NAMES AND ADDRESSES ARE ENTERED AS THEY APPEAR ON THE LOCATION NOTICE OR ARE ABBREVIATED TO FIT LIMITED SPACE; THEREFORE THEY MAY NOT APPEAR IN THE EXPECTED SEQUENCE. A BLANK LATEST ASSESSMENT YEAR IN THIS REPORT DOES NOT CONSTITUTE AN ABANDONED CLAIM.

RUN TIME:11:21 GEO STATE:

UNITED STATES DEPARTMENT OF INTERIOR BUREAU OF LAND MANAGEMENT

PAGE: 1 RUN DATE: 08/24/00

CLAIM NAME/NUMBER INDEX

ACTIVE, CLOSED CLAIMS

County: COCHISE

Claim Name/Number	<u>Serial</u> <u>No.</u>	Claimant(s)	<u>ме</u> Я			SEC	Subdv	<u>Location</u> <u>Date</u>	<u>Case</u> <u>Closed</u>
HOWARD SIDNEY #1	AMC278754	CAN-AM CORP	14	0240S	0250E	012	NE	01/04/1988	04/28/1992
	AMC6067	CAN-AM CORP	14	0240S	0250E	012	NE	11/06/1969	01/01/1988
HOWARD SIDNEY #2	AMC278755	CAN-AM CORP	14	0240S	0250E	012	NE	01/04/1988	04/28/1992
	AMC6068	CAN-AM CORP	14	0240S	0250E	012	NE	11/06/1969	01/01/1988
HOWARD SIDNEY #3	AMC299902	CHEMICAL LIME CO	14	0240S	0250E	001	SE	10/24/1989	
HOWARD SIDNEY #4	AMC299903	CHEMICAL LIME CO	14	0240S	0250E	001	SE	10/24/1989	

^{*} DISCLOSURE * ALL INFORMATION RECEIVED IN THIS OFFICE MAY NOT YET BE LISTED ON THIS REPORT. NAMES AND ADDRESSES ARE ENTERED AS THEY APPEAR ON THE LOCATION NOTICE OR ARE ABBREVIATED TO FIT LIMITED SPACE; THEREFORE THEY MAY NOT APPEAR IN THE EXPECTED SEQUENCE. A BLANK LATEST ASSESSMENT YEAR IN THIS REPORT DOES NOT CONSTITUTE AN ABANDONED CLAIM.



AUG 16 .0 Stu AM 199

July 29, 1999

SENT CERTIFIED: RETURN RECEIPT REQUESTED

Arizona Bureau of Land Management 2222 North Central Phoenix ,AZ 85004

Attention: Records and Title Section

Re: 2000 Maintenance Fees

To Whom it May Concern:

In accordance with the Omnibus Budget Reconciliation Act of August 10, 1993 (Public 331602) Law 103-66, 107 Stat. 312), please find enclosed **Affidavits of Proof of Labor and/or Evidence of Payment** for the 2000 assessment year.

The owner of the mining claims is Chemical Lime Company (Formerly Chemstar Lime Company) and the current mailing address is P.O. Box 985004 Fort Worth, Texas 76185-5004.

Also enclosed is our company check in the amount of \$9700.00 which represents the claim maintenance fee of \$100.00 per claim for the 2000 assessment year.

Please return the accounting advice confirmation for receipt and a BLM filestamped copy of the affidavit to the undersigned. If further information is needed, please inform the undersigned so that we may comply within the time required by law.

Sincerely,

Margaret Flowers

Geology Assistant

ENTERED INTO COMPUTE TO

Chemical Lime Company P.O. Box 985004, Fort Worth, Texas 76185-5004 3700 Hulen Street, Fort Worth, Texas 76107

Phone: (817) 732-8164 (800) 365-6724 Fax: (817) 732-8144

AFTER RECORDING RETURN TO:

Margaret Flowers Chemical Lime Company P.O. Box 985004 Fort Worth, TX 76185-5004 Aug 16 | 10 su AM °99

PROOF OF LABOR AND/OR EVIDENCE OF PAYMENT

Maintenance Fee for Assessment Year Beginning September 1, 2000

STATE OF TEXAS)
COUNTY OF TARRANT)

TO WHOM IT MAY CONCERN:

This will serve as notice that the owner or claimant of the mining claim(s) listed in Exhibit "A" has paid the claim maintenance fee of \$100.00 for each mining claim or mill site for the assessment year beginning September 1, 1999 and intends to continue to hold such claims as authorized by the General Mining Law of 1872.

Name and Address of Owner:

Chemical Lime Company

(Formerly Chemstar Lime Company)

P.O. Box 985004

Fort Worth, TX 76185-5004

Dated this

__day of _

, 1999

Margaret Flowers

Geology Assistant for Chemical Lime Company

Subscribed and sworn to before me

this <u>10</u> day of <u>August</u>, 1999

Notary Public

Stardust Project

Sections 10-15, 23 & 24, Township 3 South, Range 15 East, G. & S.R.M. Sections 18 & 19, Township 3 South, Range 16 East, G. & S.R.M. Gila County, Arizona

Owner:

Chemical Lime Company (Formerly Chemstar Lime Company)

P.O. Box 985004

Fort Worth, Texas 75185-5004

Claim Name	BLM Serial Number
SDL 15	AMC 318816
SDL 16	AMC 318817
SDL 18	AMC 318819
SDL 19	AMC 318820
SDL 20	AMC 318821
SDL 28	AMC 318829
SDL 32	AMC 318833
SDL 40	AMC 318841
SDL 41	AMC 318842
SDL 43	AMC 318844
SDL 45	AMC 318846
SDL 56	AMC 318857
SDL 58	AMC 318859
SDL 60	AMC 318861
SDL 71	AMC 318872
SDL 72	AMC 318873
SDL 73	AMC 318874
SDL 74	AMC 318875
SDL 75	AMC 318876
SDL 89	AMC 318890
SDL 103	AMC 318904
SDL 114	AMC 318915
SDL 115	AMC 318916
SDL 116	AMC 318917
SDL 117	AMC 318918
SDL 118	AMC 318919
SDL 119	AMC 318920
SDL 129	AMC 318930 AMC 318939 AMC 318940
SDL 138	AMC 318939
SDL 139	AMC 318940
SDL 140	AMC 318941

ENTERED INTO COMPUTER

SUS 119 (99

Pedregosa Mountain

Section 18, 19 & 30, Township 21 South, Range 30 East Cochise County, Arizona

Owner:

Chemical Lime Company (Formerly Chemstar Lime Company)

P.O. Box 985004

Fort Worth, Texas 75185-5004

Claim Name	BLM Serial Number
PML 28	AMC 319694
PML 29	AMC 319695
PML 30	AMC 319696
PML 31	AMC 319697
PMIL 32	AMC 319698
PML 33	AMC 319699
PML 34	AMC 319700
PML 35	AMC 319701
PML 36	AMC 319702
PML 37	AMC 319703
PML 38	AMC 319704
PML 56	AMC 319722
PML 57	AMC 319723
PML 58	AMC 319724
PML 59	AMC 319725
PML 60	AMC 319726
PML 61	AMC 319727

17 CLAIMS

ENTERED INTO COMPUTERS

17

لما

Cemetary Millsite Claim

Section 6, Township 24 South, Range 26 East Cochise County, Arizona

Owner:

Chemical Lime Company (Formerly Chemstar Lime Company)

P.O. Box 985004

Fort Worth, Texas 75185-5004

Claim Name

BLM Serial Number

CEMETARY

AMC 327294

I CLAIM

ENTERED INTO COMPUTER

Douglas Millsite Claims

Sections 12, Township 24 South, Range 25 East, and Section 7, Township 24 South, Range 26 East Cochise County, Arizona

Owner:

Chemical Lime Company (Formerly Chemstar Lime Company)

P.O. Box 985004

Fort Worth, Texas 75185-5004

Claim Name		BLM Serial Number
DOUGLAS MILLSITE	I	AMC 326736
DOUGLAS MILLSITE	2	AMC 326737
DOUGLAS MILLSITE	3	AMC 326738
DOUGLAS MILLSITE	4	AMC 326739
DOUGLAS MILLSITE	5	AMC 326740
DOUGLAS MILLSITE	6	AMC 326741
DOUGLAS MILLSITE	7	AMC 326742
DOUGLAS MILLSITE	8	AMC 326743

8 CLAIMS

ENTERED INTO COMPUTER

6119199 Je

Douglas Lode Claims

Sections 1 & 12, Township 24 South, Range 25 East, and Section 7, Township 24 South, Range 26 East Cochise County, Arizona

Owner:

Chemical Lime Company (Formerly Chemstar Lime Company)

P.O. Box 985004

Fort Worth, Texas 75185-5004

Claim Name	BLM Serial Number
DOUGLAS LODE 1	AMC 326721
DOUGLAS LODE 2	AMC 326722
DOUGLAS LODE 3	AMC 326723
DOUGLAS LODE 3A	AMC 331174
DOUGLAS LODE 4	AMC 326724
DOUGLAS LODE 5	AMC 326725
DOUGLAS LODE 6	AMC 326726
DOUGLAS LODE 7	AMC 326727
DOUGLAS LODE 8	AMC 326728
DOUGLAS LODE 9	AMC 326729
DOUGLAS LODE 10	AMC 326730
DOUGLAS LODE 11	AMC 329405
DOUGLAS LODE 12	AMC 326732
DOUGLAS LODE 13	AMC 326733
DOUGLAS LODE 14	AMC 326734
DOUGLAS LODE 15	AMC 326735

16 CLAIMS

ENTERED INTO COMPUTER

8/19/99 EKS W

Douglas Placer Claims

Sections 1 & 12, Township 24 South, Range 25 East Cochise County, Arizona

Owner:

Chemical Lime Company (Formerly Chemstar Lime Company)

P.O. Box 985004

Fort Worth, Texas 75185-5004

Claim Name	BLM Serial Number
HOWARD SIDNEY #9	AMC 325955
HOWARD SIDNEY #10	AMC 325956
SUSAN 2	AMC 325951
SUSAN 3	AMC 325952 \
SUSAN 4	AMC 325953
SUSAN 5	AMC 325954

6 CLAIMS

ENTERED INTO COMPUTER

Shalange

Douglas Plant Placer Claims

Sections 1 & 12, Township 24 South, Range 25 East, and Section 7, Township 24 South, Range 26 East Cochise County, Arizona

Owner:

Chemical Lime Company (Formerly Chemstar Lime Company)

P.O. Box 985004

Fort Worth, Texas 75185-5004

Ż

14 CLAIMS

ENTERED INTO COMPUTER

SIRS 8/19/99

Lime Hill Lode Claims

Section 1, Township 24 South, Range 25 East Cochise County, Arizona

Owner:

Chemical Lime Company (Formerly Chemstar Lime Company)

P.O. Box 985004

Fort Worth, Texas 75185-5004


Claim Name	BLM Serial Number
LHL 1	AMC 331602
LHL 2	AMC 302834
LHL 3	AMC 302835
LHL 4	AMC 302836.


4 CLAIMS

ENTERED INTO COMPUTER
8/19/99 8/5

B0508 BUREAU OF LAND MALASEMENT-AZ CHECK PAYMENT NBR. 37332 DATE08/04/9

INVOICE				3/	332 DATE	8/04/99 51
	DESCRIPTION	DATE	P.O. NO.	GROSS AMT.	DISCOUNT	NET AMOUNT
73099E		07/30/99	1 9 † 1	9700.00	0.00	9700.00
<u>:</u>						
			TOTALS	9700.00	0.00	9700.00





DEPARTMENT OF THE INTERIOR BUREAU OF LAND MANAGEMENT

9,700.00

RECEIPT AND ACCOUNTING ADVICE

CD/AZ	NO.	2	43	991	,{
w	3 July 200	100	400		•

CLAIM MAINTENANČE	FEE 2000		2 9 13
Subject:			
Applicant: CHEMICAL LIME CO			
PO BOX 985004			
FORT WORTH TX 9616	95-5004	CK 37332	

Assi	io	m	n	r	

LEASE MANAGEMENT DATA ORIGINAL SERIAL NO. ORIG	Assignor:															
AMOUNT ANV. DATE EXP. DATE BILL CYC. S.C. DISTRICT NEXT BILL MISC. DATA U of M ACTUAL UNITS ASSIGNMENT SERIAL NO. ASG. TYPE ST. CTY. FUND SYMBOL ACRES/UNITS RATE AMOUNT ANV. DATE EXP. DATE BILL CYC. S.C. DISTRICT NEXT BILL MISC. DATA U of M ACTUAL UNITS AMOUNT ANV. DATE EXP. DATE BILL CYC. S.C. DISTRICT NEXT BILL MISC. DATA U of M ACTUAL UNITS ACTION FUND SYMBOL CTY. AMOUNT FILING FEE RENTAL UNEARNED BEFUND TOTAL AMOUNT DUE Lease in Exercev? ALEASE OF Interest? Operator Governor Bond Filed? Operator Governor Bond Filed? OCODE FOR MMS USE ONLY BILL CYC. S.C. DISTRICT NEXT BILL MISC. DATA U of M ACTUAL UNITS BY: DATE: FOR MMS USE ONLY BILL CYC. S.C. DISTRICT NEXT BILL MISC. DATA U of M ACTUAL UNITS BY: DATE: FOR MMS USE ONLY BILL CYC. S.C. DISTRICT NEXT BILL MISC. DATA U of M ACTUAL UNITS BY: DATE: FOR MMS USE ONLY BILL CYC. S.C. DISTRICT NEXT BILL MISC. DATA U of M ACTUAL UNITS BY: DATE: SECTION OF MISC. DATE FOR MMS USE ONLY BILL CYC. S.C. DISTRICT NEXT BILL MISC. DATA U of M ACTUAL UNITS BILL CYC. S.C. DISTRICT NEXT BILL MISC. DATA U of M ACTUAL UNITS BY: DATE: SECTION OF MISC. DATA U of M ACTUAL UNITS BY: DATE: SECTION OF MISC. DATA U of M ACTUAL UNITS BY: DATE: SECTION OF MISC. DATA U of M ACTUAL UNITS BY: DATE: SECTION OF MISC. DATA U of M ACTUAL UNITS BY: DATE: SECTION OF MISC. DATA U of M ACTUAL UNITS BY: DATE: SECTION OF MISC. DATA U of M ACTUAL UNITS SECTION OF MISC. DATA U of M ACTUAL UNITS BY: DATE: SECTION OF MISC. DATA U of M ACTUAL UNITS SECTION OF MISC. DATA U of M ACTUAL UNITS BY: DATE: SECTION OF MISC. DATA U of M ACTUAL UNITS SECTION OF MISC. DATA U of M ACTUAL UNITS SECTION OF MISC. DATA U of M ACTUAL UNITS SECTION OF MISC. DATA U of M ACTUAL UNITS SECTION OF MISC. DATA U of M ACTUAL UNITS SECTION OF MISC. DATA U of M ACTUAL UNITS SECTION OF MISC. DATA U of M ACTUAL UNITS SECTION OF MISC. DATA U of M ACTUAL UNITS SECTION OF MISC. DATA U of M ACTUAL UNITS SECTION OF MISC. DATA U of M ACTUAL UNITS SECTION OF MISC. DATA U of M ACTUAL UNIT	LEASE MANAGEM	ENT DATA	□new	Out	PDATI	E [□PAYN	MENT							The North	
AMOUNT ANV. DATE EXP. DATE BILL CYC. S/C DISTRICT NEXT BILL MISC. DATA U of M ACTUAL UNITS ASSIGNMENT SERIAL NO. ASG. TYPE ST. CTV. PUND SYMBOL ACRES/UNITS RATE AMOUNT ANV. DATE EXP. DATE BILL CYC. S/C DISTRICT NEXT BILL MISC. DATA U of M ACTUAL UNITS ACTION FUND SYMBOL CTY. AMOUNT FILING FEE RENTAL UNEARNED REFUND TOTAL AMOUNT DUE BY: DATE: FOR MMS USE ONLY FOREST REFUGE NUMBER OCI Interest: NUMBER OUR SECTION FOREST REFUGE NUMBER OUR SECTION FOREST REFUGE NUMBER OCI DESTRICT NEXT BILL MISC. DATA U of M ACTUAL UNITS BY: FOR MMS USE ONLY FOREST REFUGE NUMBER OCI DESTRICT OCI DESTRICT NUMBER OCI DESTRICT OCI DESTRICT NUMBER OCI DESTRICT O	ORIGINAL SEF	RIAL NO.	ASG.	TYP	E	ST.	CTY	·		FUNI	SYMBO	L.		ACRES/UNITS		RATE
ASSIGNMENT SERIAL NO. ASG. TYPE ST. CTY. PUND SYMBOL ACRES/UNITS RATE AMOUNT ANV. DATE EXP. DATE BILL CYC. S.C. DISTRICT NEXT BILL MISC. DATA U of M ACTUAL UNITS APPLY REMITTANCE ACTION FUND SYMBOL CTY. AMOUNT FILING FEE RENTAL UNEARNED REFUND TOTAL AMOUNT DUE BY: DATE: FOR MMS USE ONLY BILLER NUMBER NUMBER FOREST REPUGE NUMBER NUMBER NUMBER OPERAGE OPERAGE	AMC 318816	S ET AL	(97)											<u> </u>		
ASSIGNMENT SERIAL NO. ASG. TYPE ST. CTY. PUND SYMBOL ACRES/UNITS RATE AMOUNT ANV. DATE EXP. DATE BILL CYC. S.C. DISTRICT NEXT BILL MISC. DATA U of M ACTUAL UNITS APPLY REMITTANCE ACTION FUND SYMBOL CTY. AMOUNT FILING FEE RENTAL UNEARNED REFUND TOTAL AMOUNT DUE BY: DATE: FOR MMS USE ONLY BILLER NUMBER NUMBER FOREST REPUGE NUMBER NUMBER NUMBER OPERAGE OPERAGE										1						4
ASSIGNMENT SERIAL NO. ASG. TYPE ST. CTY. PUND SYMBOL ACRES/UNITS RATE AMOUNT ANV. DATE EXP. DATE BILL CYC. S.C. DISTRICT NEXT BILL MISC. DATA U of M ACTUAL UNITS APPLY REMITTANCE ACTION FUND SYMBOL CTY. AMOUNT FILING FEE RENTAL UNEARNED REFUND TOTAL AMOUNT DUE BY: DATE: FOR MMS USE ONLY BILLER NUMBER NUMBER FOREST REPUGE NUMBER NUMBER NUMBER OPERAGE OPERAGE																
AMOUNT ANV. DATE EXP. DATE BILL CYC. S/C DISTRICT NEXT BILL MISC. DATA U of M ACTUAL UNITS APPLY REMITTANCE ACTION FUND SYMBOL CTY. AMOUNT FILING FEE RENTAL UNEARNED REFUND TOTAL AMOUNT DUE BY: FOR MMS USE ONLY RESULT NEXT BILL MISC. DATA U of M ACTUAL UNITS BY: FOR MMS USE ONLY BILLEE NUMBER AULO Excelater? Operator Bond Filet? OCS SECTION CODE	AMOUNT	ANV. DATE	EXP. I	ATE	BIL	L CYC.	S/C	DIS	TRICT	NE	XT BILL	MISC. DA	TA	U of M	ACT	UAL UNITS
AMOUNT ANV. DATE EXP. DATE BILL CYC. S/C DISTRICT NEXT BILL MISC. DATA U of M ACTUAL UNITS APPLY REMITTANCE ACTION FUND SYMBOL CTY. AMOUNT FILING FEE RENTAL UNEARNED REFUND TOTAL AMOUNT DUE BY: FOR MMS USE ONLY RESULT NEXT BILL MISC. DATA U of M ACTUAL UNITS BY: FOR MMS USE ONLY BILLEE NUMBER AULO Excelater? Operator Bond Filet? OCS SECTION CODE												1.0				
AMOUNT ANV. DATE EXP. DATE BILL CYC. S/C DISTRICT NEXT BILL MISC. DATA U of M ACTUAL UNITS APPLY REMITTANCE ACTION FUND SYMBOL CTY. AMOUNT FILING FEE RENTAL UNEARNED REFUND TOTAL AMOUNT DUE BY: FOR MMS USE ONLY RESULT NEXT BILL MISC. DATA U of M ACTUAL UNITS BY: FOR MMS USE ONLY BILLEE NUMBER AULO Excelater? Operator Bond Filet? OCS SECTION CODE					,											
AMOUNT ANV. DATE EXP. DATE BILL CYC. S/C DISTRICT NEXT BILL MISC. DATA U of M ACTUAL UNITS APPLY REMITTANCE ACTION FUND SYMBOL CTY. AMOUNT FILING FEE RENTAL UNEARNED REFUND TOTAL AMOUNT DUE BY: FOR MMS USE ONLY RESULT NEXT BILL MISC. DATA U of M ACTUAL UNITS BY: FOR MMS USE ONLY BILLEE NUMBER AULO Excelater? Operator Bond Filet? OCS SECTION CODE																
AMOUNT ANV. DATE EXP. DATE BILL CYC. S/C DISTRICT NEXT BILL MISC. DATA U of M ACTUAL UNITS APPLY REMITTANCE ACTION FUND SYMBOL CTY. AMOUNT FILING FEE RENTAL UNEARNED REFUND TOTAL AMOUNT DUE By: FOR MMS USE ONLY BILLER NUMBER NUMBER FOREST REFUGE NUMBER OCCODE	ASSIGNMENT SE	RIAL NO.	ASG.	TYI	PE	ST.	CTY	. [FUND	SYMBOL		-	ACRES/UNITS		RATE
AMOUNT ANY. DATE EXP. DATE BILL CYC. S/C DISTRICT NEXT BILL MISC. DATA U of M ACTUAL UNITS APPLY REMITTANCE ACTION FUND SYMBOL CTY. AMOUNT FILING FEE RENTAL UNEARNED TOTAL AMOUNT DUE BY: DATE: FOR MMS USE ONLY BILLEE NUMBER Operating Rights? OLOBE POREST REPUGE NUMBER OUT ALSO AND ACTUAL UNITS AULO FOR MASS USE ONLY FOR EMMS USE ONLY OUT ALSO AND ACTUAL UNITS AULO Renew? OUT AMOUNT DUE OCS SECTION OCS SECTION OCS SECTION CODE					П											w. *
APPLY REMITTANCE ACTION FUND SYMBOL CTY. AMOUNT FILING FEE RENTAL UNEARNED REFUND TOTAL AMOUNT DUE BY: DATE: FOR MMS USE ONLY BILLEE RESCROW? RKISS? Of Interest? Operating Rights? Operating Rights? Operator Bond Filed? OCS SECTION CODE	•				11											
APPLY REMITTANCE ACTION FUND SYMBOL CTY. AMOUNT FILING FEE RENTAL UNEARNED REFUND TOTAL AMOUNT DUE BY: DATE: FOR MMS USE ONLY BILLEE RESCROW? RKISS? Of Interest? Operating Rights? Operating Rights? Operator Bond Filed? OCS SECTION CODE					-			.		1					1	
APPLY REMITTANCE ACTION FUND SYMBOL CTY. AMOUNT FILING FEE RENTAL UNEARNED REFUND TOTAL AMOUNT DUE BY: DATE: FOR MMS USE ONLY BILLEE RESCROW? RKISS? Of Interest? Operating Rights? Operator Bond Filed? OCS SECTION CODE	AMOUNT	ANV DATE	EXP.	DATE	BILI	CYC.	S/C	DIST	RICT	NE	(T BILL	MISC. DA	ΛTΑ	U of M	ACT	UAL UNITS
ACTION FUND SYMBOL CTY. AMOUNT FILING FEE RENTAL UNEARNED REFUND TOTAL AMOUNT DUE BY: DATE: FOR MMS USE ONLY BILLEE FOREST REFUGE NUMBER Auto Escalates? Operating Rights? Operator Bond Filed? OCS SECTION CODE	AMOONI	ANTIBILIE			1			-				*				1
ACTION FUND SYMBOL CTY. AMOUNT FILING FEE RENTAL UNEARNED REFUND TOTAL AMOUNT DUE BY: DATE: FOR MMS USE ONLY BILLEE FOREST REFUGE NUMBER Auto Escalates? Operating Rights? Operator Bond Filed? OCS SECTION CODE			1													** 4
ACTION FUND SYMBOL CTY. AMOUNT FILING FEE RENTAL UNEARNED REFUND TOTAL AMOUNT DUE BY: DATE: FOR MMS USE ONLY BILLEE FOREST REFUGE NUMBER Auto Escalates? Operating Rights? Operator Bond Filed? OCS SECTION CODE		1 .					i I									
ACTION FUNDSYMBOL CTY. AMOUNT FILING FEE RENTAL UNEARNED REFUND TOTAL AMOUNT DUE BY: DATE: FOR MMS USE ONLY KGS? Of Interest? Auto Escalates? Operating Rights? Operator Bond Filed? OCS SECTION CODE		APPLY R	<u>I</u> EMITTAN	CE			<u> </u>			<u> </u>		<u> </u>				
RENTAL UNEARNED REFUND TOTAL AMOUNT DUE BY; DATE: FOR MMS USE ONLY BILLEE FOREST REFUGE NUMBER Auto Escalates? Operator Operator Bond Filed? CODE	ACTION	FUND SYM	BOL	C	TY.	A	MOUN	r	Remar	ks:					•	
UNEARNED REFUND TOTAL AMOUNT DUE BY: DATE: FOR MMS USE ONLY BILLEE FOREST REFUGE NUMBER Operator Bond Filed? CODE	FILING FEE						•									
UNEARNED REFUND TOTAL AMOUNT DUE BY: DATE: FOR MMS USE ONLY BILLEE FOREST REFUGE NUMBER Operator Bond Filed? CODE	RENTAL							-				•				
UNEARNED REFUND TOTAL AMOUNT DUE BY; DATE: FOR MMS USE ONLY FOR MMS USE ONLY BILLEE FOREST REFUGE NUMBER Operator Auto Renew? Operator Bond Filed? CODE		· · · · · · · · · · · · · · · · · · ·	· ·						<u> </u>							
UNEARNED REFUND TOTAL AMOUNT DUE BY; DATE: FOR MMS USE ONLY FOR MMS USE ONLY BILLEE FOREST REFUGE NUMBER Operator Auto Renew? Operator Bond Filed? CODE										. :						
REFUND TOTAL AMOUNT DUE BY: BY: POR MMS USE ONLY FOR MMS USE ONLY BILLEE FOREST REFUGE NUMBER Operator Auto Renew? Operator Bond Filed? CODE																
TOTAL AMOUNT DUE BY: DATE: FOR MMS USE ONLY BILLEE FOREST REFUGE NUMBER Operator Operator Bond Filed? CODE	UNEARNED		4 4 4				- 1 1 1 1 1 1 1 1 1 1 1 1 1 1 1 1 1 1 1	<u> </u>		:					6.5	
TOTAL AMOUNT DUE BY; DATE: FOR MMS USE ONLY BILLEE FOREST REFUGE NUMBER Operator Operator Bond Filed? CODE	REFUND	•								* 2						
AMOUNT DUE Lease in Escrow? FOR MMS USE ONLY KGS? Of Interest? BILLEE FOREST REFUGE Auto Escalates? Operating Rights? OCS SECTION Auto Renew? Operator OCS SECTION Bond Filed? CODE					•	+			1							
Lease in Escrow? KGS? Of Interest? BILLEE FOR MMS USE ONLY BILLEE FOREST REFUGE NUMBER Operating Rights? Operator Bond Filed? CODE	TOTAL															
KGS? Of Interest? BILLEE FOREST REFUGE Auto Escalates? Operating Rights? NUMBER Operator OCS SECTION Bond Filed? CODE	AMOUNT DUE				** · · ·				BY:						DATE:	
KGS? Of Interest? BILLEE FOREST REFUGE Auto Escalates? Operating Rights? NUMBER Operator OCS SECTION Bond Filed? CODE	Lease in Escrow	ď.									FOR 1	MMS US	SE (ONLY		
Auto Renew? Operator OCS SECTION OCS SECTION CODE	!		Of Inter	est?					BILLI					FOREST R	EFUGE	
Bond Filed? CODE			-		ts?								[
The state of the s	Auto Renew?	* * *									ON		<u> </u>	· · · · · · · · · · · · · · · · · · ·		
		2000), 1215-1-1520 (4431-15	Bond Fi	ied:		14/2/05/88	North Sept.	Marik	I CC	DE				**************************************	ar Xa	49.46.29



July 1, 1998

315 74 - 331602 325951 - 312579 326721 - 399902 331174 - 295242 329405 - 295242 327294 - 5 319667 - 5 ESTED 318632 - 5

SENT CERTIFIED: RETURN RECEIPT REQUESTED

Bureau of Land Management 222 North Central Phoenix, AZ 85004

Attention: Records and Title Section

Re: 1999 Maintenance Fees

To Whom it May Concern:

In accordance with the Omnibus Budget Reconciliation Act of August 10, 1993 (Public Law 103-66, 107 Stat. 312), please find enclosed **Affidavits of Proof of Labor and/or Evidence of Payment** for the 1999 assessment year.

The owner of the mining claims is Chemical Lime Company (Formerly Chemstar Lime Company) and the current mailing address is P.O. Box 985004 Fort Worth, Texas 76185-5004.

Also enclosed is our company check in the amount of \$12,900.00 which represents the claim maintenance fee of \$100.00 per claim for the 1999 assessment year.

Please return the accounting advice confirmation for receipt and a BLM file-stamped copy of the affidavit to the undersigned. If further information is needed, please inform the undersigned so that we may comply within the time required by law.

Sincerely,

Margaret Flowers Geology Assistant

AFTER RECORDING RETURN TO:

Jill Fochesato Chemical Lime Company P.O. Box 985004 Fort Worth, TX 76185-5004

PROOF OF LABOR AND/OR EVIDENCE OF PAYMENT

Maintenance Fee for Assessment Year Beginning September 1, 1999

STATE OF TEXAS)
) SS
COUNTY OF TARRANT)
	•

TO WHOM IT MAY CONCERN:

This will serve as notice that the owner or claimant of the mining claim(s) listed in Exhibit "A" has paid the claim maintenance fee of \$100.00 for each mining claim or mill site for the assessment year beginning September 1, 1998, and intends to continue to hold such claims as authorized by the General Mining Law of 1872.

Name and Address of Owner:

Chemical Lime Company

(Formerly Chemstar Lime Company)

P.O. Box 985004

Fort Worth, TX 76185-5004


Dated this 3 day of August 1998

Jill Fochesato

Geology Assistant for Chemical Lime Company

Subscribed and sworn to before me this 3 day of August, 1998

Kitty L. Borkout Notary Public



Lime Hill Lode Claims

Section 1, Township 24 South, Range 25 East Cochise County, Arizona

Owner:

Chemical Lime Company (Formerly Chemstar Lime Company)

P.O. Box 985004

Fort Worth, Texas 75185-5004

Claim Name	BLM Serial Number
LHL 1	AMC 331602
LHL 2	AMC 302834
LHL 3	AMC 302835
LHIL 4	AMC 302836

(4)CLAIMS

ARIZONA STATE 9111/28 ap. Mil on 6 11 any

VERIFIED

L 8/24/98

Douglas Plant Placer Claims

Sections 1 & 12, Township 24 South, Range 25 East, and Section 7, Township 24 South, Range 26 East Cochise County, Arizona

Owner:

Chemical Lime Company (Formerly Chemstar Lime Company)

P.O. Box 985004

Fort Worth, Texas 75185-5004

Claim Name	BLM Serial Number
HOWARD SIDNEY #1	AMC 312580
HOWARD SIDNEY #2	AMC 312581
HOWARD SIDNEY #3	AMC 299902
HOWARD SIDNEY #4	AMC 299903
HS #5	AMC 295242
HS #6	AMC 295243
HS #7	AMC 295244
HS#8	AMC 295245
ALISON #1	AMC 312579
LISA #1	AMC 312582
MEREDITH #1	AMC 312676
NANCIE #1	AMC 312677
SUSAN #1	AMC 312678
TRACY #1	AMC 312679

14 CLAIMS

Aug 17 9 up AN 19

ENTERED INTO COMPUTER

AUG 2 1 1998 、



Douglas Placer Claims

Sections 1 & 12, Township 24 South, Range 25 East Cochise County, Arizona

Owner:

Chemical Lime Company (Formerly Chemstar Lime Company)

P.O. Box 985004

Fort Worth, Texas 75185-5004

Claim Name	BLM Serial Number
HOWARD SIDNEY #9	AMC 325955
HOWARD SIDNEY #10	AMC 325956
SUSAN 2	AMC 325951
SUSAN 3	AMC 325952
SUSAN 4	AMC 325953
SUSAN 5	AMC 325954

6 CLAIMS



ENTERED INTO COMPUTER

AUG 2 1 1998 DC

VERIFIED 7 8/24/98

Douglas Lode Claims

Sections 1 & 12, Township 24 South, Range 25 East, and Section 7, Township 24 South, Range 26 East Cochise County, Arizona

Owner:

Chemical Lime Company (Formerly Chemstar Lime Company)

P.O. Box 985004

Fort Worth, Texas 75185-5004

Claim Name	BLM Serial Number
DOUGLAS LODE 1	AMC 326721
DOUGLAS LODE 2	AMC 326722
DOUGLAS LODE 3	AMC 326723
DOUGLAS LODE 3A	AMC 331174
DOUGLAS LODE 4	AMC 326724
DOUGLAS LODE 5	AMC 326725
DOUGLAS LODE 6	AMC 326726
DOUGLAS LODE 7	AMC 326727
DOUGLAS LODE 8	AMC 326728
DOUGLAS LODE 9	AMC 326729
DOUGLAS LODE 10	AMC 326730
DOUGLAS LODE 11	AMC 329405
DOUGLAS LODE 12	AMC 326732
DOUGLAS LODE 13	AMC 326733
DOUGLAS LODE 14	AMC 326734
DOUGLAS LODE 15	AMC 326735
7	

16 CLAIMS

Aug 17 9 41 AM.

HE IT S II WE THE STATE OF THE

ENTERED INTO COMPUTER

ANG 2 I was

VERIFIED 8 8/24/98

Douglas Millsite Claims

Sections 12, Township 24 South, Range 25 East, and Section 7, Township 24 South, Range 26 East Cochise County, Arizona

Owner:

Chemical Lime Company (Formerly Chemstar Lime Company)

P.O. Box 985004

Fort Worth, Texas 75185-5004

Claim Name		BLM Serial Number
DOUGLAS MILLSITE	1	AMC 326736
DOUGLAS MILLSITE	2	AMC 326737
DOUGLAS MILLSITE	3	AMC 326738
DOUGLAS MILLSITE	4	AMC 326739
DOUGLAS MILLSITE	5	AMC 326740
DOUGLAS MILLSITE	6	AMC 326741
DOUGLAS MILLSITE	7	AMC 326742
DOUGLAS MILLSITE	8	AMC 326743

/8 CLAIMS

S. HW Th G. 11 any

RECEIVES

ENTERED INTO COMPUTER

AUG 2 1 1998

VERIFIED

18/24/98

Cemetary Millsite Claim

Section 6, Township 24 South, Range 26 East Cochise County, Arizona

Owner:

Chemical Lime Company (Formerly Chemstar Lime Company)

P.O. Box 985004

Fort Worth, Texas 75185-5004

Claim Name

BLM Serial Number

CEMETARY

AMC 327294

(1)CLAIM

F. W. Ch. S. Links.

INTERED INTO COMPUTER

AUG 2 1 1996 J

Pedregosa Mountain

Section 18, 19 & 30, Township 21 South, Range 30 East Cochise County, Arizona

Owner:

Chemical Lime Company (Formerly Chemstar Lime Company)

P.O. Box 985004

Fort Worth, Texas 75185-5004

Claim Name	BLM Serial Number
PML 28	AMC 319694
PML 29	AMC 319695
PML 30	AMC 319696
PML 31	AMC 319697
PML 32	AMC 319698
PML 33	AMC 319699
PML 34	AMC 319700
PML 35	AMC 319701
PML 36	AMC 319702
PML 37	AMC 319703
PML 38	AMC 319704
PML 56	AMC 319722
PML 57	AMC 319723
PML 58	AMC 319724
PML 59	AMC 319725
PML 60	AMC 319726
PML 61	AMC 319727
2	

(17) CLAIMS

ENTERED INTO COMPUTER

AUG 2 1 1998 \



age. My th S. 11 any



Ray-Superior Project

Sections 23, 24, 26, & 35, Township 2 South, Range 12 East Sections 19, 20, 29, 30, 31 & 32, Township 2 South, Range 13 East, Section 1, Township 3 South, Range 12 East, and Sections 5 & 6, Township 3 South, Range 13 East Pinal County, Arizona

Owner:

Chemical Lime Company (Formerly Chemstar Lime Company)

P.O. Box 985004

Fort Worth, Texas 75185-5004	
Claim Name	BLM Serial Number
AC 70	AMC 318701
AC 71	AMC 318702
AC 72	AMC 318703 🔁
AC 73	AMC 318704 ≦ 🛎
AC 79	AMC 318710 三言
AC 80	AMC 318711 💢 🗟
AC 81	AMC 318712
AC 82	AMC 318713
AC 89	AMC 318720
AC 92	AMC 318723
AC 93	AMC 318724
AC 94	AMC 318725
AC 95	AMC 318726
AC 96	AMC 318727
AC 97	AMC 318728
AC 98	AMC 318729
AC 99	AMC 318730
AC 100	AMC 318731
AC 101	AMC 318732
AC 102	AMC 318733
AC 109	AMC 318740
AC 110 ·	AMC 318741
AC 111	AMC 318742
AC 112	AMC 318743
AC 113	AMC 318744
AC 114	AMC 318745
AC 124	AMC 318755
AC 125	AMC 318756
AC 130	AMC 318761
AC 136	AMC 318767
AC 137	AMC 318768
AC 142	AMC 318773
(32 CLAIMS	

ENTERED INTO COMPUTER

AUG 2 1 1998 V

Stardust Project

Sections 10-15, 23 & 24, Township 3 South, Range 15 East, G. & S.R.M. Sections 18 & 19, Township 3 South, Range 16 East, G. & S.R.M.

Gila County, Arizona

Owner:

Chemical Lime Company (Formerly Chemstar Lime Company)

P.O. Box 985004

Fort Worth, Texas 75185-5004

5	
_	
=	
3	
9	

Claim Name	BLM Serial Numl
SDL 15	AMC 318816
SDL 16	AMC 318817
SDL 18	AMC 318819
SDL 19	AMC 318820
SDL 20	AMC 318821
SDL 28	AMC 318829
SDL 32	AMC 318833
SDL 40	AMC 318841
SDL 41	AMC 318842
SDL 43	AMC 318844
SDL 45	AMC 318846
SDL 56	AMC 318857
SDL 58	AMC 318859
SDL 60	AMC 318861
SDL 71	AMC 318872
SDL 72	AMC 318873
SDL 73	AMC 318874
SDL 74	AMC 318875
SDL 75	AMC 318876
SDL 89	AMC 318890
SDL 103	AMC 318904
SDL 114	AMC 318915
SDL 115	AMC 318916
SDL 116	AMC 318917
SDL 117	AMC 318918
SDL 118	AMC 318919
SDL 119	AMC 318920
SDL 129	AMC 318930
SDL 138	AMC 318939
SDL 139	AMC 318940
SDL 140	AMC 318941

31 CLAIMS

ENTERED INTO COMPUTER

Form 1370-41 (March 1984)

UNITED STATES ARTMENT OF THE INTERIOR BUREAU OF LAND MANAGEMENT

RECEIPT AND ACCOUNTING ADVICE

NO.2389400

LM/AZ

08/18/98

CLAIM MAINTENANCE FEE 1999 - 129 Subject:

1 13

12,900.00 Y

Applicant:

JILL FOCHESATO CHEMICAL LIME COMPANY PO BOX 985004 FORT WORTH TX 76185-5004

Remitter: CK 32714

(817) 732-8164

Assignor:

LEASE MANAG	EMENT DATA	□NEW	□UF	PDATE] [□PAYM	IENT	11.3							
ORIGINAL	SERIAL NO.	ASG.	TYPI	E	ST.	CTY			FUND SYM	BOL	07.04 774.0		ACRES/UNITS		RATE
										1					
AMC 3.31	602, ET AL														
												44			
AMOUNT	ANV. DATE	EXP.	DATE	BILL	CYC.	S/C	DISTR	ICT	NEXT BIL	L	MISC. DA	ATA	U of M	A(CTUAL UNITS
ASSIGNMEN'	C SERIAL NO	ASG.	TYP	E	ST.	CTY.			FUND SYMB	ROL			CRES/UNITS	1	RATE
,,,,,,,,,,,,,,,,,,,,,,,,,,,,,,,,,,,,,,	Common No.	no.	1						1 01111			The state of	CRES/UNITS	+	KAIL
														+	***
														+	
														1	
AMOUNT	ANV. DATE	EXP.	DATE	BILL	CYC.	S/C	DISTR	ICT	NEXT BILI	L	MISC. DA	ATA	U of M	A(CTUAL UNITS
				47.6											
		Section 18													
	APPLY RI				govern.			lemark							
ACTION	FUNDSYMI	BOL	СТ	Y.	Al	TOUNT	"	emark.	5.						
FILINGFEE															
		A STATE OF													
RENTAL															
UNEARNED															
REFUND															
TOTAL															
AMOUNT DUE															
								BY:		11 m			Г	DATE	
Lease in Esc	erow?								FOR	R M	MS US	E O	NLY		
KGS?		Of Inter					E	ILLEE					FOREST RE	FUG	E
Auto Escala Auto Renew			ng Rights	?				0.00	NUMBER						
		Operato Bond Fi					(SECTION			-			
		Bond F1	red:					COD	E						

Chemical Lime

A Lhoist Group Company 319667 299902

August 18, 1997

318632 295242 303812 312579 312579 32724 326721 312676 325951 318802 331602

SENT CERTIFIED RETURN RECEIPT REQUESTED

Bureau of Land Management Arizona State Office P.O. Box 16563 Phoenix, Arizona 85011

Attention: Records and Title Section

Re: 1998 Maintenance Fees

To Whom It May Concern:

In accordance with the Omnibus Budget Reconciliation Act of August 10, 1993 (Public Law 103-66, 107 Stat. 312), please find enclosed Affidavits of Proof of Labor and/or Evidence of Payment for the 1998 assessment year.

The owner of the mining claims is Chemical Lime Company (Formerly Chemstar Lime Company) and the current mailing address is P.O.Box 985004, Fort Worth, Texas 76185-5004.

(Please note: There is a change in the address.)

Also enclosed is our company check in the amount of \$12,900.00 which represents the claim maintenance fee of \$100.00 per claim for the 1998 assessment year.

Please return the accounting advice confirmation for receipt and a BLM file-stamped copy of the affidavit to the undersigned. If any further information is needed, please inform the undersigned so that we may comply within the time required by law within which to file.

ENTERED IN COMPUTER

Sincerely,

Jill Fochesato

Geology Assistant

Fochesa

al17/97.

Chemical Lime Company

P.O. Box 985004, Fort Worth, Texas 76185-5004

3700 Hulen Street, Fort Worth, Texas 76107

Phone: (817) 732-8164 (800) 365-6724 Fax: (817) 732-8144

129 ch

AFTER RECORDING RETURN TO:

Jill Fochesato Chemical Lime Company P.O. Box 985004 Fort Worth, Texas 76185-5004 Recorded copy will be sent when received.

AFFIDAVIT EVIDENCE OF PAYMENT OF ANNUAL MAINTENANCE FEE FOR 1998 IN LIEU OF ASSESSMENT WORK

This will serve as a notice that the owner of the mining claims/or mill sites listed on Exhibit "A" attached, intends to continue to hold the claims and/or mill sites located in the County of Gila, State of Arizona, in the mining year ending Sept. 1,1998.

The annual maintenance fee of \$100.00 for each mining claim and mill site, as required under the Omnibus Budget Reconciliation Act of 1993 will be mailed to the Arizona State Office of the BLM on August 25, 1997, in the form of a check in the amount of \$3100.00 for the 31 claims/mill sites listed in the attached exhibit.

The owner of the mining claims/mill sites is:

Chemical Lime Company (Formerly Chemstar Lime Company) P.O. Box 985004 Fort Worth, Texas 76185-5004

The claims listed are held and claimed by the owner for the valuable mineral contained therein.

State of Texas County of Tarrant

Subscribed and sworn to before me this _34 _ day of _\u03c4_\u03c4, 1997

Notary Public

KITTY L. BOOKOUT
MY COMMISSION EXPIRES
December 21, 2000

ARIZONA STATE OFFICE PHOENIX, ARIZONA LAND MANAGEMENT

Exhibit A

StarJust Project

Sections 10 - 15, 23, & 24, Township 3 South, Range 15 East, G.&S.R.M. Sections 18 & 19, Township 3 South, Range 16 East, G.&S.R.M. Gila County, Arizona

Owner: Chemical Lime Company (Formerly Chemstar Lime Company)

P.O. Box 985004

Fort Worth, Texas 75185=5004

Claim Name	BLM Serial Number	
SDL 15	AMC 318816	. ·
SDL 16	AMC 318817	
SDL 18	AMC 318819	
SDL 19	AMC 318820	
SDL 20	AMC 318821	
SDL 28	AMC 318829	
SDL 32	AMC 318833	
SDL 40	AMC 318841	
SDL 41	AMC 318842	
SDL 43	AMC 318844	
SDL 45	AMC 318846	
SDL 56	AMC 318857 🔒 .	
SDL 58	AMC 318859 👼	LAND Aug 25
SDL 60	AMC 318861	25
SDL 71	AMC 318872 💢 🛱 💆	BURE BURE MAN
SDL 72	AMC 318873 NG	AAG AAG
SDL 73	AMC 318873 NG AMC 318874	₹ EOF
SDL 74	AMC 318875	49
SDL 75	AMC 318876	-
SDL 89	AMC 318890	
SDL 103	AMC 318904	
SDL 114	AMC 318915	
SDL 115	AMC 318916	
SDL 116	AMC 31891.7	
SDL 117	AMC 318918	
SDL 118	AMC 318919	
SDL 119	AMC 318920	
SDL 129	AMC 318930	
SDL 138	AMC 318939	
SDL 139	AMC 318940	
SDL 140	AMC 318941	
	(2 0	
·		/

AFTER RECORDING RETURN TO:

Jill Fochesato Chemical Lime Company P.O. Box 985004 Fort Worth, Texas 76185-5004 Recorded copy will be sent when received.

AFFIDAVIT EVIDENCE OF PAYMENT OF ANNUAL MAINTENANCE FEE FOR 1998 IN LIEU OF ASSESSMENT WORK

This will serve as a notice that the owner of the mining claims/or mill sites listed on Exhibit "A" attached, intends to continue to hold the claims and/or mill sites located in the County of Pinal, State of Arizona, in the mining year ending Sept. 1,1998.

The annual maintenence fee of \$100.00 for each mining claim and mill site, as required under the Omnibus Budget Reconciliation Act of 1993 will be mailed to the Arizona State Office of the BLM on August 25, 1997, in the form of a check in the amount of \$3200.00 for the 32 claims/mill sites listed in the attached exhibit.

The owner of the mining claims/mill sites is:

Chemical Lime Company (Formerly Chemstar Lime Company) P.O. Box 985004 Fort Worth, Texas 76185-5004

The claims listed are held and claimed by the owner for the valuable mineral contained therein.

MY COMMISSION EXPIRES December 21, 2000 RECEIVED BUREAU OF ANAMAGEMENT

AUG 25 10 08 AN '97

ARIZONA STATE OFFICE PHOENIX, ARIZONA ARIZONA

Ray-Superior Project

Sections 23, 24, 26, & 35, Township 2 South, Range 12 East, Sections 19, 20, 29, 30, 31, & 32, Township 2 South, Range 13 East, Section 1, Township 3 South, Range 12 East, and Sections 5 & 6, Township 3 South, Range 13 East Pinal County, Arizona

Owner:

Chemical Lime Company (Formerly Chemstar Lime Company)

P.O. Box 985004

Fort Worth, Texas 76185-5004

	Claim Name	BLM Serial Number
· ea,	AC 70 AC 71 AC 72 AC 73 AC 79	AMC 318701 AMC 318702 AMC 318703 AMC 318704 AMC 318710
	AC 80 AC 81 AC 82 AC 89 AC 92	AMC 318711 AMC 318712 AMC 318713 AMC 318720 AMC 318723
	AC 93 AC 94 AC 95 AC 96 AC 97	AMC 318724 AMC 318725 AMC 318726 AMC 318727 AMC 318728
	AC 98 AC 99 AC 100 AC 101 AC 102	AMC 318729 AMC 318730 AMC 318731 AMC 318732 AMC 318733
	AC 109 AC 110 AC 111 AC 112 AC 113	AMC 318740 AMC 318741 AMC 318742 AMC 318743 AMC 318744
ANG 25 IU 08 MM 51 SING NA STATE OFFICE PHOENIX, ARIZONA	AC 114 AC 124 AC 125 AC 130 AC 136	AMC 318745 AMC 318755 AMC 318756 AMC 318761 AMC 318767
RECEIVED BUREAU OF LAND MANAGEMENT ILAND MANAGEMENT RECEIVED BUR 25 10 08 MM *91	AC 137 AC 142	AMC 318768 AMC 318773



FEE # 970819586 DATE 8/01/97

8

AFTER RECORDING RETURN TO:

Jill Fochesato Chemical Lime Company P.O. Box 985004 Fort Worth, Texas 76185-5004

REQUEST OF CHEMICAL LIME CO CHRISTINE RHODES-RECORDER FEE : 13.00

PAGES :

AFFIDAVIT EVIDENCE OF PAYMENT OF ANNUAL MAINTENANCE FEE FOR 1998 IN LIEU OF ASSESSMENT WORK

This will serve as a notice that the owner of the mining claims/or mill sites listed on Exhibit "A" attached, intends to continue to hold the claims and/or mill sites located in the County of Cochise, State of Arizona, in the mining year ending Sept. 1,1998.

The annual maintenance fee of \$100.00 for each mining claim and mill site, as required under the Omnibus Budget Reconciliation Act of 1993 will be mailed to the Arizona State Office of the BLM on August 25, 1997, in the form of a check in the amount of \$6600.00 for the 66 claims/mill sites listed in the attached exhibit.

The owner of the mining claims/mill sites is:

Chemical Lime Company (Formerly Chemstar Lime Company) P.O. Box 985004 Fort Worth, Texas 76185-5004

The claims listed are held and claimed by the owner for the valuable mineral contained therein.

Jill Rochesato Geology Assistant for Chemical Lime Company

State of Texas County of Tarrant

Subscribed and sworn to before me day of 1997

Notary Public

KITTY L. 800KOUT *** MMISSION EXPIRES adember 21, 2000

Exhibit "A"

Douglas Plant Placer Claims Sections 1 & 12, Township 24 South, Range 25 East, and Section 7, Township 24 South, Range 26 East Cochise County, Arizona

Owner:

Chemical Lime Company (Formerly Chemstar Lime Company)

P.O. Box 985004

Fort Worth, Texas 76185-5004

Claim Name	BLM Serial Number
Howard Sidney # 1 Howard Sidney # 2 Howard Sidney # 3 Howard Sidney # 4 HS # 5	AMC 312580 AMC 312581 AMC 299902 AMC 299903 AMC 295242
HS # 6 HS # 7 HS # 8 Alison #1 Lisa #1	AMC 295243 AMC 295244 AMC 295245 - AMC 312579 AMC 312582 ~
Meredith #1 Nancie #1 Susan #1 Tracy #1	AMC 312676 AMC 312677 AMC 312678 AMC 312679

ARIZONA
PHOENIX, ARIZONA

RECEIVED
BUREAU OF
MANAGEMENT
OF 10 07 MM '97

ARIZONA
PHOENIX, ARIZONA

Douglas Millsite Claims Section 12, Township 24 South, Range 25 East, and Section 7, Township 24 South, Range 26 East Cochise County, Arizona

Owner:

Chemical Lime Company (Formerly Chemstar Lime Company)

P.O. Box 985004

Fort Worth, Texas 76185-5004

Claim Name	BLM Serial Number
Douglas Millsite 1 Douglas Millsite 2 Douglas Millsite 3	AMC 326736 AMC 326737 AMC 326738
Douglas Millsite 4 Douglas Millsite 5	AMC 326739 AMC 326740
Douglas Millsite 6 Douglas Millsite 7 Douglas Millsite 8	AMC 326741 AMC 326742 AMC 326743
	8 Claims

ARIZONA STATE OFFICE PHOENIX, ARIZONA

Douglas Placer Claims Sections 1 & 12, Township 24 South, Range 25 East Cochise County, Arizona

Owner:

Chemical Lime Company (Formerly Chemstar Lime Company)

P.O. Box 985004

Fort Worth, Texas 76185-5004

Claim Name	BLM Serial Number
Susan 2	325951
Susan 3	325952
Susan 4	325953
Susan 5	325954
Howard Sidney #9	325955
Howard Sidney #10	325956
	6 Claims

ARIZONA STATE OFFICE PHOENIX, ARIZONA Aug 25 | 10 or AM 197

Lime Hill Lode Claims Section 1, Township 24 South, Range 25 East Cochise County, Arizona

Owner:

Chemical Lime Company (Formerly Chemstar Lime Company)

P.O. Box 985004

Fort Worth, Texas 76185-5004

Claim Name	BLM Serial Number
LHL 1	AMC 331602
LHL 2	AMC 302834
LHL 3	AMC 302835
LHL 4	AMC 302836
	4 Claims

ARIZONA STATE OFFICE PHOENIX, ARIZONA

Douglas Lode Claims Sections 1 & 12, Township 24 South, Range 25 East, and Section 7, Township 24 South, Range 26 East Cochise County, Arizona

Chemical Lime Company (Formerly Chemstar Lime Company) Owner:

P.O. Box 985004

Fort Worth, Texas 76185-5004

Claim Name	BLM Serial Number
Douglas Lode 1	AMC 326721
Douglas Lode 2	AMC 326722
Douglas Lode 3	AMC 326723
Douglas Lode 3A	AMC 331174
Douglas Lode 4	AMC 326724
Douglas Lode 5	AMC 326725
Douglas Lode 6	AMC 326726
Douglas Lode 7	AMC 326727
Douglas Lode 8	AMC 326728
Douglas Lode 9	AMC 326729
Douglas Lode 10	AMC 326730
Douglas Lode 11	AMC 329405
Douglas Lode 12	AMC 326732
Douglas Lode 13	AMC 326733
Douglas Lode 14	AMC 326734
Douglas Lode 15	AMC 326735
	16 Claims

Cemetery Millsite Claim

Section 6, Township 24 South, Range 26 East Cochise County, Arizona

Owner:

Chemical Lime Company (Formerly Chemstar Lime Company)

P. O. Box 985004

Fort Worth, TX 76185-5004

Claim Name

BLM Serial Number

Cemetery

AMC 327294

1 Claim,

STATE OFFICE PHOENIX, ARIZONA

970819586

RECEIVED BUREAU OF LAND HANAGEMENT

Pedregosa Mountain PML Lode Claims Sections 18, 19, & 30, Township 21 South, Range 30 East Cochise County, Arizona

Owner:

Chemical Lime Company (Formerly Chemstar Lime Company)

P.O. Box 985004

Fort Worth, Texas 76185-5004

Claim Name	BLM Serial Number
PML 28	AMC 319694
PML 29	AMC 319695
PML 30	AMC 319696
PML 31	AMC 319697
PML 32	AMC 319698
PML 33	AMC 319699
PML 34	AMC 319700
PML 35	AMC 319701
PML 36	AMC 319702
PML 37	AMC 319703
PML 38	AMC 319704
PML 56	AMC 319722
PML 57	AMC 319723
PML 58	AMC 319724
PML 59	AMC 319725
PML 60	AMC 319726
PML 61	AMC 319727

17 Claims

ARIZONA STATE OFFICE LAND MANAGEMENT

Form 1370-41. (March 1984)

DEPARTMENT OF THE INTERIOR BUREAU OF LAND MANAGEMENT

RECEIPT AND ACCOUNTING ADVICE NO. 2372611

TC/AZ 08/26/97

Subject:

CLAIM MAINTENANCE FEE 1998 - 129

50 13 12,900.00

Applicant:

CHEMICAL LIME CO BOX 985004 3700 HULEN ST FORT WORTH TX 76107

CK 28652 - \$6300.00

Remitter: CK 28497 - \$6600.00

Assignor:					<u> </u>						
LEASE MANAGEM		NEW	□UPDA TYPE	ST.	PAYM CTY.			FUND SYMBOL		ACRES/UNITS	RATE
ORIGINAL SEI	RIAL NO.	ASG.	TIPE	1 51.	<u> </u>	+-					
				1 }	<u> </u>	+	+-				
AMC 31258	a, er AL			1 }		+-					
					م م			NEXT BILL	MISC. DATA	U of M	ACTUAL UNITS
AMOUNT	ANV. DATE	EXP. DA	TE B	ILL CYC.	S/C	DIST	RICT	NEXI BILL	MISC. DATA	001.01	
					j						
	1.										
											RATE
ASSIGNMENT SE	ERIAL NO.	ASG.	TYPE	ST.	CTY.			FUND SYMBOL		ACRES/UNITS	RAIL
]									・ 日本の
	. Horizon					:				<u> </u>	
AMOUNT	ANV. DATE	EXP. D.	ATE B	BILL CYC.	S/C	DIST	RICT	NEXT BILL	MISC. DATA	U of M	ACTUAL UNITS
	1.) 1.00
	1										
					1 1					1 1	
	APPLY R	EMITTANC	E		<u> </u>						. स्टब्स् २०११
ACTION	FUNDSYM	BOL	СТҮ	. A	MOUNT	Γ	Remark	s:			
FULINGFEE	****										
FILINGFEE											(* 1445) 1446) 1446)
R RENTAL	•	•				,					
			+-								
		•									
		4.1									
UNEARNED						·					
R REFUND				. *	41.						
			\dashv				1				i di
TOTAL	t		•	. [٠.					
AN AMOUNT DUE]				DATE:
ANOUNT DUE		_					BY:				
Lease in Escre	ow?								MMS USE	ONLY FOREST H	
└── KGS?		Of Intere	st?	•			BILLE			FORESTR	EFUGE
Auto Escalate	s?	Operating		?	* .		000	NUMBER			
Auto Renew?		Operator						SECTION DE			and the second
		Bond File	ea:				1	יטני	The section of the section of the section of	Name over mende en statistische State (Normalis einer v. A. 180)	and the property of the second



July 25, 1996

SENT CERTIFIED RETURN RECEIPT REQUESTED

Bureau of Land Management Arizona State Office P.O. Box 16563 Phoenix, Arizona 85011

Attention: Records and Title Section

Re: 1997 Maintenance Fees

To Whom It May Concern:

In accordance with the Omnibus Budget Reconciliation Act of August 10, 1993 (Public Law 103-66, 107 Stat. 312), please find enclosed Affidavits of **Proof of Labor and/or Evidence of Payment** for the 1997 assessment year.

The owner of the mining claims is Chemical Lime Company (Formerly Chemstar Lime Company) and the current mailing address is P.O. Box 121874, Fort Worth, Texas 76121-1874.

Also enclosed is our company check in the amount of \$12,900.00 which represents the claim maintenance fee of \$100.00 per claim for the 1997 assessment year.

Please return the accounting advice confirmation for receipt and a BLM file-stamped copy of the affidavit to the undersigned. If any further information is needed, please inform the undersigned so that we may comply within the time required by law within which to file.

Sincerely,

Cheryl Dickinson Geology Assistant

ENTERED IN COMPUTER

SEP 0 3 1995

CHEMICAL LIME COMPANY

AFTER RECORDING RETURN TO:

Cheryl Dickinson Chemical Lime Company P.O. Box 121874 Fort Worth, TX 76121



PROOF OF LABOR AND/OR EVIDENCE OF PAYMENT Maintenance Fee for Assessment Year Beginning September 1, 1996

STATE OF TEXAS))	
COUNTY OF TARRANT)	
TO ALL WHOM IT MAY CONC	CERN:	
Exhibit "A" has paid the claim ma	intenanc g Septen	owner or claimant of the mining claim(s) listed in e fee of \$100.00 for each mining claim or mill site, aber 1, 1996, and intends to continue to hold such ag Law of 1872.
Name and Address of Owner:		Chemical Lime Company (Formerly Chemstar Lime Company) P.O. Box 121874 Fort Worth, Texas 76121-1874
Dated this day of Cheryl Dickinson Geology Assistant for Chemical L		_
Subscribed and sworn to before methis day of	ne <u>f</u> , 1996	
riomi, a while		ENTERED IN COMPUTER
KITTY L. BOOKOUT MY COMMISSION EXPIRES		
December 21, 1996		B

Douglas Plant Placer Claims Sections 1 & 12, Township 24 South, Range 25 East, and Section 7, Township 24 South, Range 26 East Cochise County, Arizona

Owner:Chemical Lime Company (Formerly Chemstar Lime Company)
P.O. Box 121874
Fort Worth, Texas 76121-1874

Claim Name BLM Serial Number Howard Sidney # AMC 312580 AMC 312581 AMC 299902 Howard Sidney # Howard Sidney # AMC 299903 Howard Sidney # HS # 5 AMC 295242 HS # 6 AMC 295243 HS # 7 AMC 295244 HS # 8 AMC 295245 Alison #1 AMC 312579 Lisa #1 AMC 312582, Meredith #1 AMC 312676 Nancie #1 AMC 312677 Susan #1 AMC 312678

AMC 312679

Total claims: 14

Tracy #1

EUREAU OF LAND HANGEMENT
LAND HANGGEMENT
ARICONA
STATE OFFICE

DIFFERED IN COMPUTER

SEP 03 PAGAB 9B

Stardust Project
Sections 10 - 15, 23, & 24, Township 3 South, Range 15 East, G.&S.R.M.
Sections 18 & 19, Township 3 South, Range 16 East, G.&S.R.M. Gila County, Arizona

Owner:

Chemical Lime Company (Formerly Chemstar Lime Company)

P.O. Box 121874

Fort Worth, Texas 76121-1874

Claim Name	BLM Serial Number
SDL 15	AMC 318816
SDL 16	AMC 318817
SDL 18	AMC 318819
SDL 19	AMC 318820
SDL 20	AMC 318821
SDL 28	AMC 318829
SDL 32	AMC 318833
SDL 40	AMC 318841
SDL 41	AMC 318842
SDL 43	AMC 318844
SDL 45	AMC 318846
SDL 56	AMC 318857
SDL 58	AMC 318859
SDL 60	AMC 318861
SDL 71	AMC 318872
SDL 72	AMC 318873
SDL 73	AMC 318874
SDL 74	AMC 318875
SDL 75	AMC 318876
SDL 89	AMC 318890
SDL 103	AMC 318904
SDL 114	AMC 318915
SDL 115	AMC 318916 \
SDL 116	AMC 318917 \
SDL 117	AMC 318918
SDL 118	AMC 318919
SDL 119	AMC 318920
SDL 129	AMC 318930
SDL 138	AMC 318939 _\
SDL 139	AMC 318940 \
SDL 140	AMC 318941

ENTERED IN COMPUTER



Ray-Superior Project AC Lode Claims

Sections 23, 24, 26, & 35, Township 2 South, Range 12 East, Sections 19, 20, 29, 30, 31, & 32, Township 2 South, Range 13 East, Section 1, Township 3 South, Range 12 East, and Sections 5 & 6, Township 3 South, Range 13 East Pinal County, Arizona

Owner: Chemical Lime Company (Formerly Chemstar Lime Company)

P.O. Box 121874

Fort Worth, Texas 76121-1874

Claim Name	BLM Serial Number
AC 70	AMC 318701
AC 71	AMC 318702 \
AC 72	AMC 318703
AC 73	AMC 318704
AC 79	AMC 318710\
AC 80	AMC 318711
AC 81	AMC 318712
AC 82	AMC 318713
AC 89	AMC 318720
AC 92	AMC 318723\
	\
AC 93	AMC 318724 \
AC 94	AMC 318725 \
AC 95	AMC 318726
AC 96	AMC 318727
AC 97	AMC 318728
A G . 00	
AC 98	AMC 318729
AC 99	AMC 318730
AC 100	AMC 318731
AC 101 AC 102	AMC 318732
AC 102	AMC 318733
AC 109	AMC 318740\
AC 110	AMC 318741 \
AC 111	AMC 318742 \
AC 112	AMC 318743
AC 113	AMC 318744
)
AC 114	AMC 3187 <u>45</u>
AC 124	AMC 318755\
AC 125	AMC 318756)
AC 130	AMC 318761
AC 136	AMC 318767
AC 137	A3.6G 010GC0
AC 142	AMC 318768
AC 142	AMC 318773

ENTERED IN COMPUTED

Pedregosa Mountain PML Lode Claims Sections 18, 19, & 30, Township 21 South, Range 30 East Cochise County, Arizona

Owner: Chemical Lime Company (Formerly Chemstar Lime Company)

P.O. Box 121874

Fort Worth, Texas 76121-1874

Claim Name	BLM Serial Number
PML 28	AMC 319694
PML 29	AMC 319695 \
PML 30	AMC 319696 \
PML 31	AMC 319697 \
PML 32	AMC 319698
PML 33	AMC 319699
PML 34	AMC 319700
PML 35	AMC 319701
PML 36	AMC 319702
PML 37	AMC 319703
PML 38	AMC 319704
PML 56	AMC 319722
PML 57	AMC 319723
PML 58	AMC 319724
PML 59	AMC 319725
	111120 017,23
PML 60	AMC 319726
PML 61	AMC 319727

ARIZONA STATE OFFICE PHOENIK, ARIZONA So. N. 10 O O. N. 198

ENTERED IN COMPUTER

SEP 0 3 1909 0 75 3

Douglas Millsite Claims Section 12, Township 24 South, Range 25 East, and Section 7, Township 24 South, Range 26 East Cochise County, Arizona

Owner:

Chemical Lime Company (Formerly Chemstar Lime Company)

P.O. Box 121874

Fort Worth, Texas 76121-1874

Claim Name		BLM Serial Number
Douglas Millsite	1	AMC 326736
Douglas Millsite	2	AMC 326737
Douglas Millsite	3	AMC 326738
Douglas Millsite Douglas Millsite	4 5	AMC 326739 AMC 326740
Douglas Millsite	6	AMC 326741
Douglas Millsite	7	AMC 326742
Douglas Millsite	8	AMC 326743

Total claims: 8

Nu 9 9 34 AN 'S

ENTERED IN COMPUNE

SEP 0 3 1995 M

Exhibit "A"

Douglas Lode Claims
Sections 1 & 12, Township 24 South, Range 25 East, and
Section 7, Township 24 South, Range 26 East
Cochise County, Arizona

Owner: Chemical Lime Company (Formerly Chemstar Lime Company)

P.O. Box 121874

Fort Worth, Texas 76121-1874

Claim Name	BLM Serial Number
Douglas Lode 1	AMC 326721
Douglas Lode 2	AMC 326722 \
Douglas Lode 3	AMC 326723
Douglas Lode 3A	AMC 331174
Douglas Lode 4	AMC 326724√
	\
Douglas Lode 5	AMC 326725 \
Douglas Lode 6	AMC 326726
Douglas Lode 7	AMC 326727
Douglas Lode 8	AMC 326728
Douglas Lode 9	AMC 326729
Douglas Lode 10	AMC 326730
•	AMC 329405
Douglas Lode 11	***
Douglas Lode 12	AMC 326732
Douglas Lode 13	AMC 326733
Douglas Lode 14	AMC 326734
Douglas Lode 15	AMC 326735

ARIZONA STATE OFFICE PHOENIX, ARIZONA P. Hy 12 b July

Jl,

ENTERED IN COMPANIE

SEP 0 3 1985

Mr M

Douglas Placer Claims Sections 1 & 12, Township 24 South, Range 25 East Cochise County, Arizona

Owner: Chemical Lime Company (Formerly Chemstar Lime Company)
P.O. Box 121874
Fort Worth, Texas 76121-1874

Claim Name	BLM Serial Number			
Susan 2	325951			
Susan 3	325952			
Susan 4	325953			
Susan 5	325954			
Howard Sidney #9	325955			
Howard Sidney #10	325956			

Total claims: 6

RECEIVED
BUREAU OF
LAND HANACEHENT
ARIZONA
STATE OFFICE
ARIZONA
STATE OFFICE

ENTERED IN COMPUTER

SEP 0 3 1996 973

Cemetery Millsite Claim

Section 6, Township 24 South, Range 26 East Cochise County, Arizona

Owner:

Chemical Lime Company (Formerly Chemstar Lime Company)

P. O. Box 121874 Fort Worth, TX 76121

Claim Name

BLM Serial Number

Cemetery

AMC 327294

ARIZONA STATE OFFICE S. MY he 6 6 any

1

ENTERED IN CO.

SEP 0 3 1995 Of Off

Exhibit "A"

Lime Hill Lode Claims
Section 1, Township 24 South, Range 25 East
Cochise County, Arizona

Owner: Chemical Lime Company (Formerly Chemstar Lime Company)

P.O. Box 121874

ى ئەرىكىيى ئەرىكىيىڭ ئەرىكى ئەرىكى ئەرىكى ئەرىكىيى ئەرىكىيى ئالىرىكىيىلىنىڭ ئايىلىدى ئايىلىدى ئايىلىدى ئايىلىك ئايىلىدى ئايىلىكىيىڭ ئايىلىدى ئايىلىدى ئايىلىدى ئايىلىدى ئايىلىدى ئايىلىدى ئايىلىدى ئايىلىدى ئايىلىدى ئايىلىدى

Fort Worth, Texas 76121-1874

Claim Name	BLM Serial Number
LHL 1 LHL 2 LHL 3 LHL 4	AMC 331602 AMC 302834 AMC 302835 AMC 302836

Total claims: 4

ARIZONA STATE OFFICE

ENTERED IN COMPLETE.

SEP 0 3 1998

9kg

UNITED STATES DEPARTMENT OF THE INTERIOR UREAU OF LAND MANAGEMENT

RECEIPT AND ACCOUNTING ADVICE

NO.2228512

BFZAZ

00/12/96

214

Subject:

CLAIM MAINTENANCE FEE 1997 (129)

2 3 13

12,900.20

Applicant:

CHEMICAL LIME COMPANY

PO BGX 181674

FORT WORTH, TX 76121-1874

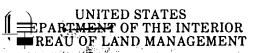
SAME - DK \$24205

Remitter: 817 732-8164

ssignor:

AMOUNT ANV. DATE EXP. DATE BILL CYC. S/C DISTRICT NEXT BILL MISC. DATA U of M ACTUAL 3/89/5-3/89/50 3/	UNITS)
AMOUNT ANV. DATE EXP. DATE BILL CYC. S/C DISTRICT NEXT BILL MISC. DATA U of M ACTUAL AM. C 3/89/3-3/89/4 Q 32/39/4 Q	АТЕ
AMOUNT ANV. DATE EXP. DATE BILL CYC. S/C DISTRICT NEXT BILL MISC. DATA U of M ACTUAL AMC 3/8/9/3/3/8/9/0 3/8/9	АТЕ
AMOUNT ANV. DATE EXP. DATE BILL CYC. S/C DISTRICT NEXT BILL MISC. DATA U of M ACTUAL A	АТЕ
AMC 325951-956 C 318890,318904 D 327294 331602 D ASSIGNMENT SERIAL NO. ASG. TYPE ST. CTY. FUND SYMBOL ACRES/UNITS R. 318900 940 D 318904 D	АТЕ
3/89/5-3/89/50 33/602 0 ASSIGNMENT SERIAL NO. ASG. TYPE ST. CTY. FUND SYMBOL ACRES/UNITS R. 3/89/0-9/0 3/8720 0 308/39-830 0 AMOUNT ANV. DATE EXP. DATE BILL CYC. S/C DISTRICT NEXT BILL MISC. DATA U of M ACTUAL 3/87/23-3/87/33-0 3/87/23-3/87/33-0 ADDITUDE MIST. NO.	
3/870/3/870/3/870/3/870/3/870/3/870/99/00 AMOUNT ANV. DATE EXP. DATE BILL CYC. S/C DISTRICT NEXT BILL MISC. DATA U of M ACTUAL 3/8723 - 3/8723 - 3/8723 0	
3/870/3/870/3/8700 3/870/7/00 3/870/7/00 AMOUNT ANV. DATE EXP. DATE BILL CYC. S/C DISTRICT NEXT BILL MISC. DATA U of M ACTUAL 3/8723 - 3/8723 0 3/8723 - 3/8723 0	
3/8707 - 707 0 AMOUNT ANV. DATE EXP. DATE BILL CYC. S/C DISTRICT NEXT BILL MISC. DATA U of M ACTUAL 3/8723 - 3/8723 - 3/8723 0 AUDI V DEMITTANCE	3)
3/8707 - 707 (D) AMOUNT ANV. DATE EXP. DATE BILL CYC. S/C DISTRICT NEXT BILL MISC. DATA U of M ACTUAL 3/8723 - 3/87330 3/8723 - 3/87330	
3/8///-1/3 -3/ 3/8/233 - 3/8/3330 3/8/20-3/8/3330	
3/8///- 1/3 - 3 3/8/23 - 3/8/33 0 3/8/80 - 3/8/33 0	
3/8723 - 3/87330 3/8780 - 785	UNITS
3/8723 - 3/87330 3/8720 - 3/87330 APPLY REMITTANCE APPLY REMITTANCE Remarks: Amc 299902 - 903 ©	
APPLY REMITTANCE ACTION FILIND SYMBOL CTY AMOUNT Remarks: AMC 299902-903	
APPLY REMITTANCE ACTION Remarks: AMC 299902-903	
	<u></u>
195242-245-9	⁹ \
TLINGFEE 3/1755-756 D 3/2579-5820	(4)
ENTAL 3/8 76/, 3/87730 3/2676-679	(4)
3/8/67+188 D 1 2/8/16-821 E	
5 C. A 79 7/1/1/1	' D
1 3 2 0 136 - 1/9 4 (8) 1 3/8 841 - 1/9 3	
UTAL 326721-730 (1) 318851	20
OTAL 326721-730 (1) MOUNT DUE 33/174, 329405 @ BY: 3/8859, 3/8859	<u> </u>
Lease in Escrow? $224732-735-\Theta$ FOR MMS USE ONLY	
J KGS? Of Interest? BILLEE FOREST REFUGE	
Auto Escalates? Operating Rights? NUMBER Oberator OCS SECTION	
Bund Filed? CODE	

Form 1370-41 (March 1984)r 🕏



RECEIPT AND ACCOUNTING ADVICE

BF/AZ

Subject:

CLAIM MAINTENANCE FEE 1997 (129)

3 13

12,900.00

Applicant:

"CHEMICAL LIME COMPANY 🗟

PO BOX 121874

FORT WORTH, TX 76121-1874 SAME - CK #24205

Remitter: 817 732-8164

ssignof:

EASE MANAG	EMENT DATA	□new	□UPD	АТЕ	□РАҮМ	ENT				
ORIGINAL	SERIAL NO.	ASG.	TYPE	ST.	CTY.	100	FUND SYMBO		ACRES/UNITS	RATE
AMC										
AMOUNT	ANV. DATE	EXP. D	ATE I	BILL CYC	. S/C	DISTRICT	NEXT BILL	MISC. D	ATA U of M	ACTUAL UNITS
ASSIGNMEN'	r serial no.	ASG.	TYPE	ST.	CTY.	I	FUND SYMBOL		ACRES/UNITS	RATE
AMOUNT	ANV. DATE	EXP. D	ATE E	ILL CYC.	S/C	DISTRICT	NEXT BILL	MISC. D	ATA U of M	ACTUAL UNITS
		EMITTANO				Remarks				
CTION	FUNDSYM	BOL	CTY	<u> </u>	MOUNT		·•			
ILING FEE				;						
ENTAL.										
UNEARNED										
REFUND										
OTAL										
MOUNT DUE		Valetje				BY:				DATE:
Lease in Es KGS? Auto Escala Auto Renew	ites?	Of Interes Operating Operator Bond File	r Rights?			OCS S	NUMBER ECTION E		SE ONLY FOREST RE	

CASE FOLDER COPY

3 19667 Se CHEMICAL LIME





July 17, 1995

SENT CERTIFIED RETURN RECEIPT REQUESTED

Bureau of Land Management Arizona State Office P.O. Box 16563 Phoenix, Arizona 85011

Attention: Records and Title Section

Re: 1996 Maintenance Fees

To Whom It May Concern:

In accordance with the Omnibus Budget Reconciliation Act of August 10, 1993 (Public Law 103-66, 107 Stat. 312), please find enclosed Affidavits of Proof of Labor and/or Evidence of Payment for the 1996 assessment year.

The owner of the mining claims is Chemical Lime Company (Formerly Chemstar Lime Company) and the current mailing address is P.O. Box 121874, Fort Worth, Texas 76121-1874.

Also enclosed is our company check in the amount of \$13,400.00 which represents the claim maintenance fee of \$100.00 per claim for the 1996 assessment year.

Please return the accounting advice confirmation for receipt and a BLM file-stamped copy of the affidavit to the undersigned. If any further information is needed, please inform the undersigned so that we may comply within the time required by law within which to file.

Sincerely,

Danna Webber Geology Assistant

> ENTERED IN COMPUTER 1996 Maintenance fee Skivas

AFTER RECORDING RETURN TO:

Danna Webber Chemical Lime Company P.O. Box 121874 Fort Worth, TX 76121

PROOF OF LABOR AND/OR EVIDENCE OF PAYMENT

Maintenance Fee for Assessment Year Beginning September 1, 1995

STATE OF TEXAS)	
)	SS
COUNTY OF TARRANT)	

TO ALL WHOM IT MAY CONCERN:

This will serve as notice that the owner or claimant of the mining claim(s) listed in Exhibit "A" has paid the claim maintenance fee of \$100.00 for each mining claim or mill site, for the assessment year beginning September 1, 1995, and intends to continue to hold such claims as authorized by the General Mining Law of 1872.

Name and Address of Owner:

Chemical Lime Company

(Formerly Chemstar Lime Company)

P.O. Box 121874

Fort Worth, Texas 76121-1874

Danna Webber

Geology Assistant for Chemical Lime Company

Subscribed and sworn to before me

KITTY L. BOOKOUT MY COMMISSION EXPIRES December 21, 1996

Glance Creek Lode Mining Claims Section 3, Township 24 South, Range 25 East Cochise County, Arizona

Owner:

Chemical Lime Company (Formerly Chemstar Lime Company)
P.O. Box 121874

Fort Worth, Texas 76121-1874

Claim Name	BLM Serial Number		
/GCL 17	~ AMC 302853 ~		
GCL 18	- AMC 302854		
/ GCL 19	AMC 302855 (
GCL 20	- AMC 302856 }		
GCL 21 Amended	→ AMC 302857		

Total claims: 5

Douglas Plant Placer Claims Sections 1 & 12, Township 24 South, Range 25 East, and Section 7, Township 24 South, Range 26 East Cochise County, Arizona

Owner:

Chemical Lime Company (Formerly Chemstar Lime Company)

P.O. Box 121874

Fort Worth, Texas 76121-1874

AMC 312580 AMC 312581
AMC 299902 \
AMC 299903
~ AMC 295242 \
AMC 295243 AMC 295244 AMC 295245 AMC 312579 AMC 312582
AMC 312676
AMC 312677 (
—AMC 312678
—AMC 312679

Total claims: 14

SHOENIX. ARIZON

BLH. AZ STATE OFFICE

(14) 5

Ray-Superior Project AC Lode Claims

Sections 23, 24, 26, & 35, Township 2 South, Range 12 East, Sections 19, 20, 29, 30, 31, & 32, Township 2 South, Range 13 East, Section 1, Township 3 South, Range 12 East, and Sections 5 & 6, Township 3 South, Range 13 East Pinal County, Arizona

Chemical Lime Company (Formerly Chemstar Lime Company) Owner: P.O. Box 121874

Fort Worth, Texas 76121-1874

Claim Name	BLM Serial Number
AC 70 AC 71 AC 72 AC 73 AC 79	AMC 318701 -AMC 318702 AMC 318703 AMC 318704 AMC 318710
AC 80 AC 81 AC 82 AC 89 AC 92	AMC 318711 AMC 318712 AMC 318713 AMC 318720 AMC 318723
AC 93 AC 94 AC 95 AC 96 AC 97	AMC 318724 AMC 318725 AMC 318726 AMC 318727 AMC 318728
AC 98 AC 99 AC 100 AC 101 AC 102	AMC 318729 AMC 318730 AMC 318731 AMC 318732 AMC 318733
AC 109 AC 110 AC 111 AC 112 AC 113	AMC 318740 AMC 318741 AMC 318742 AMC 318743 AMC 318744
AC 114 / AC 124 / AC 125 AC 130 / AC 136 /	AMC 318745 AMC 318755 AMC 318756 AMC 318761 AMC 318767
AC 137 AC 142	AMC 318768 AMC 318773

Stardust Project

Sections 10 - 15, 23, & 24, Township 3 South, Range 15 East, G.&S.R.M.
Sections 18 & 19, Township 3 South, Range 16 East, G.&S.R.M.
Gila County, Arizona

Owner:

Chemical Lime Company (Formerly Chemstar Lime Company)

P.O. Box 121874

Fort Worth, Texas 76121-1874

Claim Name	BLM Serial Number
SDL 15\	➤ AMC 318816 \
SDL 16	AMC 318817
SDL 18\	AMC 318819 \
SDL 19	AMC 318820
SDL 20	AMC 318821 /
SDL 28 —	~AMC 318829 —
SDL 32 —	AMC 318833 —
SDL 40	~AMC 318841 \
SDL 41)	→ AMC 318842)
SDL 43 —	AMC 318844
	_
SDL 45 —	AMC 318846 ——
SDL 56—	→ AMC 318857 —
SDL 58 —	AMC 318859 —
SDL 60 —	AMC 318861 —
SDL 71)	AMC 318872
SDL 72	AMC 318873
SDL 73	AMC 318874
SDL 74	AMC 318875
SDL 75 J	AMC 318876
SDL 89 —	AMC 318890 —
SDL 103 —	→ AMC 318904 —
SDL 114 \	AMC 318915
SDL 115	- AMC 318916)
SDL 116	~ AMC 318917
SDL 117 \	\rightarrow AMC 318918 \rangle
({
SDL 118	AMC 318919
SDL 119 ^J	→ AMC 318920 J
SDL 129 —	→ AMC 318930 <i>─</i>
SDL 138)	— AMC 318939)
SDL 139 (AMC 318940 \
SDL 140 \(\)	— AMC 318941 ∫

BHOENIX, ARIZONA

BHOENIX, ARIZONA

Pedregosa Mountain PML Lode Claims Sections 18, 19, & 30, Township 21 South, Range 30 East Cochise County, Arizona

Owner: Chemical Lime Company (Formerly Chemstar Lime Company)

P.O. Box 121874

Fort Worth, Texas 76121-1874

Claim Name	BLM Serial Number
PML 28 \	~AMC 319694 ~
PML 29)	~AMC 319695 \
PML 30	~AMC 319696
PML 31	AMC 319697
PMIL 32	~AMC 319698
PML 33	—AMC 319699
PML 34	-AMC 319700
PML 35	-AMC 319701
PML 36	—AMC 319702
PML 37	→AMC 319703
PML 38)	—AMC 319704
PML 56 \	→ AMC 319722 →
PML 57	AMC 319723
PML 58	AMC 319724 /
PML 59	→ AMC 319725 (
PML 60	←AMC 319726
	AMC 319720)
PML 61	AIVIC 319/2/

SION A.M.
SION A.M.

BECENED SUPERING



Douglas Placer Claims Sections 1 & 12, Township 24 South, Range 25 East Cochise County, Arizona

Owner: Chemical Lime Company (Formerly Chemstar Lime Company)

P.O. Box 121874

Fort Worth, Texas 76121-1874

Claim Name	BLM Serial Number
Susan 2	325951
Susan 3	325952
Susan 4 >	_325953 /
Susan 5 ^J	325954
Howard Sidney #9	~ 325955
Howard Sidney #10 /	325956

Total claims: 6

38.00 551. 30.7.30 551. 31.00 551.

600

Douglas Lode Claims
Sections 1 & 12, Township 24 South, Range 25 East, and
Section 7, Township 24 South, Range 26 East
Cochise County, Arizona

Owner:

Chemical Lime Company (Formerly Chemstar Lime Company)

P.O. Box 121874

Fort Worth, Texas 76121-1874

Claim Name	BLM Serial Number
Douglas Lode 1)	~ AMC 326721)
Douglas Lode 1 Douglas Lode 2	~AMC 326722 }
Douglas Lode 3 J	~AMC 326723 ^J
Douglas Lode 3A	~AMC 331174 ~
Douglas Lode 4	~AMC 326724 ∕
Douglas Lode 5	AMC 326725
Douglas Lode 6	AMC 326726
Douglas Lode 7	—AMC 326727 /
Douglas Lode 8	—AMC 326728 (
Douglas Lode 9	—AMC 326729
Douglas Lode 10	—AMC 326730 J
Douglas Lode 11	AMC 329405
Douglas Lode 12 \	~AMC 326732 \
Douglas Lode 13	AMC 326733
Douglas Lode 14	-AMC 326734 }
Douglas Lode 15	AMC 326735

JUL 21 195

9:00 A.A.
BHOENIX, ARIZONA

(16)

Douglas Millsite Claims Section 12, Township 24 South, Range 25 East, and Section 7, Township 24 South, Range 26 East Cochise County, Arizona

Owner:

Chemical Lime Company (Formerly Chemstar Lime Company)

P.O. Box 121874

Fort Worth, Texas 76121-1874

Claim Name		BLM Serial Number
Douglas Millsite	1 \	~AMC 326736 \
Douglas Millsite	2	AMC 326737
Douglas Millsite	3	AMC 326738 /
Douglas Millsite	4	AMC 326739
Douglas Millsite	5 (AMC 326740 \
	>	(
Douglas Millsite	6	AMC 326741 \
Douglas Millsite	7	AMC 326742
Douglas Millsite	8 /	AMC 326743 J

Total claims: 8

JUL 21 '95



Cemetery Millsite Claim

Section 6, Township 24 South, Range 26 East Cochise County, Arizona

Owner:

Chemical Lime Company (Formerly Chemstar Lime Company)

P. O. Box 121874

Fort Worth, TX 76121

Claim Name

BLM Serial Number

Cemetery /

AMC 327294

PHOENIX. ARIZONA

ELECTIVED

04

Lime Hill Lode Claims
Section 1, Township 24 South, Range 25 East
Cochise County, Arizona

9:00 A.H.

RECEIVED

Owner:

Chemical Lime Company (Formerly Chemstar Lime Company)

P.O. Box 121874

Fort Worth, Texas 76121-1874

Claim Name	BLM Serial Number	
LHL 1	~ AMC 331602 ✓	
LHL 2)	~ AMC 302834 ↑	
L H L 2 L H L 3 L H L 4	AMC 302834 AMC 302835 AMC 302836	
LHL 4)	∠ AMC 302836 √	

Total claims: 4

9%

CHEMICAL LIME COMPANY FORT WORTH, TEXAS

NO. 020319

B0508	BUREAU OF LAND	MANAGEMENT-AZ	7/20/95	20319
DATE	INVOICE NO.	DESCRIPTION	AMOUNT	DISCOUNT NET AMOUNT
7/17/95	ASSESSMENT	AZ CLAIMS ASSESSME	13400.00	0.00 13400.00
		1		20 20 20 20 20 20 20 20 20 20 20 20 20 2
• • •				RECE SI M. AZ ST JUL 2 9:00 PHOENIX.
				ACT OFFICE
		TOTALS	13400.00	0.00 13400.00

: :	Complete items 1 and/or 2 for additional services. Complete items 3, and 4a & b. Print your name and address on the reverse of this form so that verturn this card to you. Attach this form to the front of the mailpiece, or on the back if signs does not permit. Write "Return Receipt Requested" on the mailpiecebelow the article The Return Receipt will show to whom the article was delivered and delivered. Article Addressed to: Bureau of Land Mymt Arizona State Office P. O. Box 10563	number: 2 Restricted Delivery	
	6. Signature (Agent)	3. Addressee's Address (Only if requested and fee is paid)	
	PS Form 3811 , December 1991 &U.S. 6PO: 1993—352-7	DOMESTIC RETURN RECEIPT	

•

.

1



TECHNICAL DEVELOPMENT CENTER
P.O. Box 121874
Fort Worth, TX 76121-1874





Chemical Lime Company P. O. Box 121874 Fort Worth, TX 76121

Bureau of Land Management Arizona State Office P. O. Box 16563 Phoenix, AZ 85011

BILM. AZ STATE OFFICE JUL ZI '95 PHOENIX, ARIZONA

UNITED STATES DEPARTMENT OF THE INTERIOR
BUREAU OF LAND MANAGEMENT Form 1370-41 (March 1984) RECEIPT AND ACCOUNTING ADVICE WG/AZ 07/27/95 Subject: CLAIM MAINTENANCE FEE 1996 13,400.00 Applicant: CHEMICAL LIME CO. PO BOX 121874 FORTWORTH TX. 76121-1874 Remitter: SAME CK. # 020319 817-732-8164 LEASE MANAGEMENT DATA □new □UPDATE □PAYMENT FUND SYMBOL ORIGINAL SERIAL NO. ASG. TYPE ST. CTY. ACRES/UNITS RATE AMC 331602, ET AL AMOUNT ANV. DATE EXP. DATE BILL CYC. DISTRICT MISC. DATA ASSIGNMENT SERIAL NO. ASG. TYPE ST. CTY FUND SYMBOL ACRES/UNITS AMOUNT BILL CYC. S/C NEXT BILL ANV. DATE EXP. DATE DISTRICT MISC. DATA APPLY REMITTANCE 318844 318857-Remarks: ACTION FUND SYMBOL CTY. AMOUNT 318846/ 318859 FILING FEE 295242-45 318740-45 318861-318872-76 318755-56 299902-03 RENTAL 318890-30 2834-*3*6 318761-318904-318767-68 302853-57 318915-20 312579-82 318773-318930 -UNEARNED 318701-04 318816-17-318939-41 REFUND 318710-13 318819-21 319694-704 319722-27 318720 318829 -TOTAL 318123-33 325951-56 318833 -AMOUNT DUE 318841-42 BY:

FOR MMS USE ONLY

NUMBER

OCS SECTION

FOREST REFUGE

Lease in Escrow?

Auto Escalates?

Auto Renew?

Of Interest?

Operator

Bond Filed?

Operating Rights?

KGS?

Owner: Chemical Lime Company (Formerly Chemstar Lime Company) P.O. Box 121874

Fort Worth, Texas 76121-1874

9:00 A.M. PHOENIX, ARIZONA	Aug 23 '94	RECEIVED	
AM er	30 3/	952 9990 28, 25	12796

3/8632

3/8 803

319667

	/
Claim Name	BLM Serial Number
HS # 5	AMC 295242
HS # 6	AMC 295243
HS # 7	AMC 295244
	/
HS # 8	AMC 295245
Howard Sidney # 3	AMC 299902
Howard Sidney # 4	AMC 299903
LHL 2	AMC 302834
LHL 3	AMC 302835
LHL 4	AMC 302836
GCL 17	AMC 302853
GCL 18	AMC 302854
GCL 19	AMC 302855
GCL 20	AMC 302856
GCL 21 Amended	AMC 302857
Alison #1	AMC 312579
Harrand Cidner # 1	ANG 212500
Howard Sidney # 1	AMC 312580
Howard Sidney # 2	AMC 312581
Lisa #1	AMC 312582
Meredith #1	AMC 312676
Nancie #1	AMC 312677
	\
Susan #1	AMC 312678
Tracy #1	AMC 312679
AC 70	AMC 318701
AC 71	AMC 318702
AC 72	AMC 318703
AC 73	AMC 318704
AC 79	AMC 318710
AC 80	AMC 318711
AC 81	AMC 318712
AC 82	AMC 318713
110 02	Advice 510/15
AC 89	AMC 318720
AC 92	AMC 318723
AC 93	AMC 318724
AC 94	AMC 318725
AC 95	AMC 318726
A.C. 06	ANG 210727
AC 96	AMC 318727
AC 97	AMC 318728
AC 98	AMC 318729
AC 99	AMC 318730
AC 100	AMC 318731

9-7-94-95 ENTERED IN COMPUTER 95 Maintenance

To the sunt	RECEIVED
	T O

AC 101 AC 102 AC 109 AC 110 AC 111		AMC 318732 AMC 318733 AMC 318740 AMC 318741 AMC 318741 AMC 318742	Aug 23 94
AC 112 AC 113 AC 114 AC 124 AC 125		AMC 318743 AMC 318744 AMC 318745 AMC 318755 AMC 318756	
AC 130 AC 136 AC 137 AC 142 SDL 15		AMC 318761 AMC 318767 AMC 318768 AMC 318773 AMC 318816	
SDL 16 SDL 18 SDL 19 SDL 20 SDL 28		AMC 318817 AMC 318819 AMC 318820 AMC 318821 AMC 318829	
SDL 32 SDL 40 SDL 41 SDL 43 SDL 45		AMC 318833 AMC 318841 AMC 318842 AMC 318844 AMC 318846	
SDL 56 SDL 58 SDL 60 SDL 71 SDL 72	•	AMC 318857 AMC 318859 AMC 318861 AMC 318872 AMC 318873	
SDL 73 SDL 74 SDL 75 SDL 89 SDL 103		AMC 318874 AMC 318875 AMC 318876 AMC 318890 AMC 318904	
SDL 114 SDL 115 SDL 116 SDL 117 SDL 118		AMC 318915 AMC 318916 AMC 318917 AMC 318918 AMC 318919	
SDL 119 SDL 129 SDL 133 SDL 139 SDL 140		AMC 318920 AMC 318930 AMC 318939 AMC 318940 AMC 318941	
PML 28 PML 29 PML 30 PML 31 PML 32		AMC 319694 AMC 319695 AMC 319696 AMC 319697 AMC 319698	

PML 33	AMC 319699
PML 34	AMC 319700
PML 35	AMC 319701
PML 36	AMC 319702 /₽
PML 37	AMC 319703 $\sqrt{8}$
	AMC 319702 AMC 319703
PML 38	AMC 319704
PML 56	AMC 319722
PML 57	AMC 319704 AMC 319722 AMC 319723 AMC 319724
PML 58	AMC 319724
PML 59	AMC 319725
PML 60	AMC 319726
PML 61	AMC 319727
Susan 2	AMC 325951
Susan 3	AMC 325952
Susan 4	AMC 325953
Susan 5	AMC 325954
Howard Sidney #9	AMC 325955
Howard Sidney #10	AMC 325956
Douglas Lode 1	AMC 325750 AMC 326721
Douglas Lode 2	AMC 326722
Douglas Loue 2	AIVIC 320722
Douglas Lode 3	AMC 326723
Douglas Lode 4	AMC 326724
Douglas Lode 5	AMC 326725
Douglas Lode 6	AMC 326726
Douglas Lode 7	AMC 326727
Douglas Lode 8	AMC 326728
Douglas Lode 9	AMC 326729
Douglas Lode 10	AMC 326730
Douglas Lode 11	AMC 326731
Douglas Lode 12	AMC 326732
Douglas Lode 13	AMC 326733
Douglas Lode 14	AMC 326734
Douglas Lode 15	AMC 326735
Douglas Millsite 1	AMC 326736
Douglas Millsite 2	AMC 326737
_ 0.05.00 1.1.1.0.00 2	11110 320131
Douglas Millsite 3	AMC 326738
Douglas Millsite 4	AMC 326739
Douglas Millsite 5	AMC 326740
Douglas Millsite 6	AMC 326741
Douglas Millsite 7	AMC 326742
D 1 2011 1 2	
Douglas Millsite 8	AMC 326743
Cemetery	AMC 327294
Douglas Lada 2 A	ANGO 221174
Douglas Lode 3A	AMC 331174



CHEMICAL LIME

August 23, 1994

SENT CERTIFIED RETURN RECEIPT REQUESTED

Bureau of Land Management Arizona State Office P.O. Box 16563 Phoenix, Arizona 85011

Attention: Records and Title Section

Re: 1995 Maintenance Fees

To Whom It May Concern:

In accordance with the Omnibus Budget Reconciliation Act of August 10, 1993 (Public Law 103-66, 107 Stat. 312), please find enclosed Affidavits of Proof of Labor and/or Evidence of Payment for the 1995 assessment year.

The owner of the mining claims is Chemical Lime Company (Formerly Chemstar Lime Company) and the current mailing address is P.O. Box 121874, Fort Worth, Texas 76121-1874.

Also enclosed is our company check in the amount of \$13,300.00 which represents the claim maintenance fee of \$100.00 per claim for the 1995 assessment year.

Please return the accounting advice confirmation for receipt and a BLM filestamped copy of the affidavit to the undersigned. If any further information is needed, please inform the undersigned so that we may comply within the time required by law within which to file.

Sincerely,

Michael W. Bonnell Geotechnician

Michael W. Bonnell Chemical Lime Company P.O. Box 121874 Fort Worth, TX 76121 RECEIVED

81.M. AZ STATE OFFICE

AUG 23 '94

9:00 A.M.

PROOF OF LABOR AND/OR EVIDENCE OF PAYMENT

Maintenance Fee for Assessment Year Beginning September 1, 1994

)	
)	SS.
)

TO ALL WHOM IT MAY CONCERN:

This will serve as notice that the owner or claimant of the mining claim(s) listed in Exhibit "A" has paid the claim maintenance fee of \$100.00 for each mining claim or mill site, for the assessment year beginning September 1, 1994, and intends to continue to hold such claims as authorized by the General Mining Law of 1872.

Name and Address of Owner:

Chemical Lime Company

(Formerly Chemstar Lime Company)

P.O. Box 121874

Fort Worth, Texas 76121-1874


Dated this 27th day of July, 1994

Michael W. Bonnell

Geotechnician for Chemical Lime Company

Subscribed and sworn to before me this 27 day of July, 1994

Kitty & Bookout Notary Public



326721 325951 302812 312579 31267 31267 318632 318632 318632

August 17, 1993

SENT CERTIFIED RETURN RECEIPT REQUESTED

Bureau of Land Management Arizona State Office Post Office Box 16563 Phoenix, Arizona 85011

Attention: Records and Title Section

Re: Filing 1993 and 1994 Rental Fees

To Whom It May Concern:

In accordance with Public Law 102-381 of October 5, 1992, 106 Stat. 1374, 1378-79, please find enclosed for filing Affidavits of Evidence of Payment for the 1993 and 1994 annual rental fees, together with copies to be certified and returned to this office.

The owner of the mining claims is Chemstar Lime Company and the current mailing address is P.O. Box 121874, Fort Worth, Texas 76121-1874.

Also enclosed will be found a check in the amount of \$23,300.00 which represents the annual rental fee of \$100.00 for the 1993 and 1994 fiscal years.

Please return the accounting advice confirmation for receipt and a BLM filestamped copy of the affidavits to this office. If any further information is needed to comply, please inform the undersigned so that we may supply same within the time required by law within which to file.

Sincerely,

Michael W. Bonnell Geotechnician

HEMICAL MANAGEMENT CO., INC.

13184

BLM - Arizona State Office 1993/1994 Rental Fees 7306-286-330 \$ 23,300.00

9:00 A.M. HDENIX. ARIZON/

H. AZ STATE OFFIC

Michael W. Bonnell Chemical Lime Company P.O. Box 121874 Fort Worth, TX 76121

EVIDENCE OF PAYMENT

Advanced Rental Fee for Assessment Year beginning September 1, 1993

STATE OF TEXAS) SS. COUNTY OF TARRANT)

TO ALL WHOM IT MAY CONCERN:

This will serve as notice that the owner or claimant of the mining claim(s) listed in Exhibit "A" has paid the advanced rental fee of \$100.00 for each mining claim or mill site, for the assessment year beginning September 1, 1993, as required under Public Law 102-381 of October 5, 1992, 106 Stat. 1374, 1378-79, and intends to continue to hold such claims as authorized by the General Mining Law of 1872. No annual rental fee for fiscal year 1993 is required for those claims listed in Exhibit "A" inasmuch as these claims/sites were located subsequent to October 5, 1992 and prior to September 1, 1993, and a \$100.00 holding fee was paid at the time the claims/sites were filed with the BLM.

Name and Address of Client or Owner:

Chemstar Lime Company P.O. Box 121874 Fort Worth, Texas 76121-1874

Dated this 16th day of August, 1993

Muhaef W. Bonnell

Michael W. Bonnell Geotechnician for Chemical Lime Company

.

* * * :

Subscribed and sworn to before me this 12 day of August, 1993

Notary Public

KITTY L. BOOKOUT
MY COMMISSION EXPIRES
December 21, 1996

RECORDER'S STAMP

Douglas Lode Claims

Sections 1 & 12, Township 24 South, Range 25 East, and
Section 7, Township 24 South, Range 26 East
Cochise County, Arizona

Owner: Chemstar L

Chemstar Lime Company

P.O. Box 121874

Fort Worth, Texas 76121-1874

Claim Name	BLM Serial Number
Douglas Lode 1	AMC 326721
Douglas Lode 2	AMC 326722 '
Douglas Lode 3	AMC 326723 '
Douglas Lode 4	AMC 326724
Douglas Lode 5	AMC 326725
Douglas Lode 6	AMC 326726
Douglas Lode 7	AMC 326727 · \
Douglas Lode 8	AMC 326728 ·)
Douglas Lode 9	AMC 326729 · /
Douglas Lode 10	AMC 326730
Douglas Lode 11	AMC 326731
Douglas Lode 12	AMC 326732
Douglas Lode 13	AMC 326733
Douglas Lode 14	AMC 326734 /
Douglas Lode 15 /	AMC 326735 \(\)

AUG 19 193

AUG 19 193

OENIX, ARIZONA

94 Rental ENTERED IN COMPUTER 8/30/93 SRives

Michael W. Bonnell Chemical Lime Company P.O. Box 121874 Fort Worth, TX 76121

EVIDENCE OF PAYMENT

Advanced Rental Fee for Assessment Year beginning September 1, 1993

STATE OF TEXAS) SS. COUNTY OF TARRANT)	
TO ALL WHOM IT MAY CONCERN:	
This will serve as notice that the owner exhibit "A" has paid the advanced rental fee of \$1 the assessment year beginning September 1, 1993 October 5, 1992, 106 Stat. 1374, 1378-79, and authorized by the General Mining Law of 1872. required for those claims listed in Exhibit "A" subsequent to October 5, 1992 and prior to Septempaid at the time the claims/sites were filed with the	3, as required under Public Law 102-381 of intends to continue to hold such claims as No annual rental fee for fiscal year 1993 is inasmuch as these claims/sites were located ber 1, 1993, and a \$100.00 holding fee was
Name and Address of Client or Owner:	Chemstar Lime Company P.O. Box 121874 Fort Worth, Texas 76121-1874
Dated this 16th day of August Michael W. Bonnell Geotechnician for Chemical Lime Company	PHOENIX, ARIZONA 1993
Subscribed and sworn to before me this _/3 _ day ofAugust_, 1993 **Mary Public** KITTY L. BOOKOUT MY COMMISSION EXPIRES December 21, 1998	* * * * * * * * * * * * * * * * * * *

Douglas Millsite Claims
Section 12, Township 24 South, Range 25 East, and
Section 7, Township 24 South, Range 26 East
Cochise County, Arizona

Owner:

Chemstar Lime Company

P.O. Box 121874

Fort Worth, Texas 76121-1874

Claim Name		BLM Serial Number
Douglas Millsite	1 \	AMC 326736 \
Douglas Millsite	2	AMC 326737)
Douglas Millsite	3	AMC 326738 /
_	4	AMC 326739
	5	AMC 326740
Douglas Millsite	6	AMC 326741
Douglas Millsite	7	AMC 326742
Douglas Millsite	8 /	AMC 326743

Total claims: 8

RECEIVED
ALM AZ STATE OFFICE

AUG 19 93
PHOENIX, ARIZONA

94 Rental ENTERED IN COMPUTER 8/30/93

Michael W. Bonnell Chemical Lime Company P.O. Box 121874 Fort Worth, TX 76121

EVIDENCE OF PAYMENT

Advanced Rental Fee for Assessment Year beginning September 1, 1993

STATE OF TEXAS) SS. COUNTY OF TARRANT)			,
TO ALL WHOM IT MAY CONCERN:			
This will serve as notice that the owner Exhibit "A" has paid the advanced rental fee of 3 the assessment year beginning September 1, 199 October 5, 1992, 106 Stat. 1374, 1378-79, and authorized by the General Mining Law of 1872 required for those claims listed in Exhibit "A" subsequent to October 5, 1992 and prior to September 1, 1992 and prior to September 2, 1992 and prior to September 3, 1992 and 199	\$100.00 for each minings, as required under intends to continue. No annual rental fee inasmuch as these clember 1, 1993, and a \$	g claim or mill a Public Law 102 to hold such control year for fiscal year laims/sites were	site, for 2-381 of laims as 1993 is located
Name and Address of Client or Owner:	Chemstar Lime Con P.O. Box 121874 Fort Worth, Texas	•	
Dated this 16th day of August Michael W. Bonnell Geotechnician for Chemical Lime Company	_, 1993	AUG 19 '93 9:00 A.M. ARIZONA	BI.H. AZ STATE OFFICE
Subscribed and sworn to before me this _/2 day of _August, 1993	* * * * * * * * * * * * * * * * * * *	* * * * * * * * DER'S STAMP	* *

Kitty X. Bookout
Notary Public

KITTY L. BOOKOUT
MY COMMISSION EXPIRES
December 21, 1998

Douglas Placer Claims Sections 1 & 12, Township 24 South, Range 25 East Cochise County, Arizona

Owner:

Chemstar Lime Company

P.O. Box 121874

Fort Worth, Texas 76121-1874

Claim Name	BLM Serial Number		
Susan 2 \	325951		
Susan 3	325952		
Susan 4	325953		
Susan 5	325954 >		
Howard Sidney #9	325955		
Howard Sidney #10 /	325956 ⁾		

Total claims: 6

AUG 19 93
PHOENIX. ARIZONA

94 Rental ENTERED IN COMPUTER

thurs

1.

Michael W. Bonnell Chemical Lime Company P.O. Box 121874 Fort Worth, TX 76121

EVIDENCE OF PAYMENT

Annual Rental Fee for Fiscal Years 1993 and 1994

STATE OF TEXAS) SS. COUNTY OF TARRANT)				
TO ALL WHOM IT MAY CONCERN:				
This will serve as a notice that the owner Exhibit "A" has paid the annual rental fee of \$100.0 of the assessment years beginning on September under Public Law 102-381 of October 5, 1992, 100 to hold such claims as authorized by the General 3	00 for each mining clair 1, 1992 and Septembe 5 Stat. 1374, 1378-79, a	m or mill r 1, 1993	l site, f 3, as r	or each equired
Name and Address of Client or Owner:	Chemstar Lime Comp P.O. Box 121874 Fort Worth, Texas 76	-	74	
Dated this 16th day of August Michael W. Bonnell Geotechnician for Chemical Lime Company	. 1993	PHOENIX, ARIZONA	EG. 61 any	BIL M. AZ STATE OFFICE
Subscribed and sworn to before me this/2 day ofAugust, 1993 **Market Land Land Land Land Land Land Land Land	* * * * * * * * * * * * * * * * * * *	: * * * * R'S STA	* * * MP	*

Glance Creek Lode Mining Claims
Section 3, Township 24 South, Range 25 East
Cochise County, Arizona

Owner:

Chemstar Lime Company

P.O. Box 121874

Fort Worth, Texas 76121-1874

Claim Name	BLM Serial Number
G C L 17 G C L 18 G C L 19 G C L 20 G C L 21 Amended	AMC 302853 AMC 302854 AMC 302855 AMC 302856 AMC 302857
0 0 1 1 1 1 1 1 1 1 1 1 1 1 1 1 1 1 1 1	

Total claims: 5

ALM. AZ STATE OFFICE

AUG 19:93

PHOENIX. ARIZONA

93 + 94 Rental ENTERED IN COMPUTE 8/30/93 Serves

Michael W. Bonnell Chemical Lime Company P.O. Box 121874 Fort Worth, TX 76121

EVIDENCE OF PAYMENT

Annual Rental Fee for Fiscal Years 1993 and 1994

STATE OF TEXAS COUNTY OF TARRANT)	SS.				
TO ALL WHOM IT MAY CO	NCERN:					
This will serve as a not Exhibit "A" has paid the annual of the assessment years beginning under Public Law 102-381 of O to hold such claims as authorized	rental feing on S ctober 5,	e of \$100.0 September 1 , 1992, 106	 for each mining c 1992 and Septem Stat. 1374, 1378-79 	laim or mill ber 1, 1993), and inten	site, for 3, as rec	r each quired
Name and Address of Client or	Owner:		Chemstar Lime Co P.O. Box 121874 Fort Worth, Texas		/ 4	
Dated this day of day of Michael W. Bonnell Geotechnician for Chemical Lin			1993	PHOENIX. ARIZONA	for 19 '93	RECEIVED
		·,				
Subscribed and sworn to before this/2_ day ofAugustinestate Kitty & Book of Notary Public	: me 15£, 19	93	* * * * * * * * * * * * * * * * * * *	* * * * * * DER'S STA	* * * * MP	
KITTY L. BOOKOUT MY COMMISSION EXPIRES December 21, 1996			*			

ENTERED IN COMPUTE.

Douglas Plant Placer Claims
Sections 1 & 12, Township 24 South, Range 25 East, and
Section 7, Township 24 South, Range 26 East
Cochise County, Arizona

Owner:

Chemstar Lime Company

P.O. Box 121874

Fort Worth, Texas 76121-1874

Claim Name	BLM Serial Number
Howard Sidney # 1\	AMC 312580 \
Howard Sidney # 2	AMC 312581
Howard Sidney # 3	AMC 299902 \
Howard Sidney # 4	AMC 299903 /
HS # 5 \	AMC 295242)
HS # 6	AMC 295243 >
HS # 7)	AMC 295244
HS # 8 /	AMC 295245 ¹
Alison #1	AMC 312579
Lisa #1 🗸	AMC 312582
Meredith #1	AMC 312676
Nancie #1	AMC 312677
Susan #1	AMC 312678
Tracy #1	AMC 312679'

Total claims: 14

AUG 19 93
HOENIX A.M.

93 + 94 Rental
ENTERED IN COMPUTER
8/30/93 Seures

Michael W. Bonnell Chemical Lime Company P.O. Box 121874 Fort Worth, TX 76121

EVIDENCE OF PAYMENT

Annual Rental Fee for Fiscal Years 1993 and 1994

·		
STATE OF TEXAS) SS. COUNTY OF TARRANT)		
TO ALL WHOM IT MAY CONCERN:		
This will serve as a notice that the own Exhibit "A" has paid the annual rental fee of \$10 of the assessment years beginning on September under Public Law 102-381 of October 5, 1992, 1 to hold such claims as authorized by the General	0.00 for each mining claimer 1, 1992 and September 06 Stat. 1374, 1378-79, and	or mill site, for each 1, 1993, as required
Name and Address of Client or Owner:	Chemstar Lime Compar P.O. Box 121874 Fort Worth, Texas 761	
Dated this 16th day of August Michael W. Bonnell Geotechnician for Chemical Lime Company	, 1993	AUG 19 93 PHOENIX. ARIZONA
Subscribed and sworn to before me this day of	* * * * * * * * * * * * * * * * * * *	* * * * * * * * * * S STAMP

Para conserva conner e un e e e e e enacidado como espaçondidado de escaca

Pedregosa Mountain PML Lode Claims Sections 18, 19, & 30, Township 21 South, Range 30 East Cochise County, Arizona

Owner:

Chemstar Lime Company

P.O. Box 121874

Fort Worth, Texas 76121-1874

Claim Name	BLM Serial Number				
PML 28	AMC 319694 \				
PML 29	AMC 319695				
PML 30	AMC 319696				
PML 31	AMC 319697				
PMIL 32	AMC 319698				
PML 33 \rangle	AMC 319699 /				
PML 34 /	AMC 319700 /				
PML 35	AMC 319701				
PML 36	AMC 319702				
PML 37	AMC 319703				
PML 38	AMC 319704 [/]				
PML 56	AMC 319722				
PML 57	AMC 319723				
PML 58	AMC 319724				
PML 59	AMC 319725				
PML 60 \	AMC 319726				
PML 61)	AMC 319727				

RECEIVED

AUG 19 93

PHOENIX. ARIZONA

93 & 94 Rental ENTERED IN COMPUTER 8/30/93 Seums

Michael W. Bonnell Chemical Lime Company P.O. Box 121874 Fort Worth, TX 76121

EVIDENCE OF PAYMENT

Annual Rental Fee for Fiscal Years 1993 and 1994

			*				
STATE OF TEXAS COUNTY OF TARRANT)	SS.					
TO ALL WHOM IT MAY CONC	ERN	:					
This will serve as a notice Exhibit "A" has paid the annual rer of the assessment years beginning under Public Law 102-381 of Octo to hold such claims as authorized	ntal fe on Sober 5	ee of \$100.0 September , 1992, 100	00 for each min 1, 1992 and S 5 Stat. 1374, 13	ning claim September 378-79, and	or mill 1, 1993	site, for	r each
Name and Address of Client or O	wner:		Chemstar Lir P.O. Box 121 Fort Worth,	1874		4	
Dated this 16th day of 18th day of 18th Michael W. Bonnell Geotechnician for Chemical Lime			1993		9:00 A.M. PHOENIX, ARIZONA	15 19 193 19 193	RECEIVED
Subscribed and sworn to before methis _/2_ day of _August		993	* * * * * * * * * * * * * * * * * * *	* * * * * * ECORDER'	* * * * S STAI	* * * * MIP	£
Notary Public KITTY L. BOOKOUT MY COMMISSION EXPIRES	¥		* * * * *				

Lime Hill Lode Claims
Section 1, Township 24 South, Range 25 East
Cochise County, Arizona

Owner:

Chemstar Lime Company

P.O. Box 121874

Fort Worth, Texas 76121-1874

BLM Serial Number				
AMC 302834 AMC 302835 AMC 302836				

Total claims: 3

AL MAZSTATE OFFICE

AUG 19 193

PHOENIX, ARIZONA

93 + 94 Rental

ENTERED IN 17017 17 17 18 | 30 | 93 Spuns

Michael W. Bonnell Chemical Lime Company P.O. Box 121874 Fort Worth, TX 76121

EVIDENCE OF PAYMENT

Annual Rental Fee for Fiscal Years 1993 and 1994

STATE OF TEXAS)) SS.	
COUNTY OF TARRANT)	
TO ALL WHOM IT MAY CONCERN:	
This will serve as a notice that the owner Exhibit "A" has paid the annual rental fee of \$100. of the assessment years beginning on September under Public Law 102-381 of October 5, 1992, 100 to hold such claims as authorized by the General	1, 1992 and September 1, 1993, as required 5 Stat. 1374, 1378-79, and intends to continu
Name and Address of Client or Owner:	Chemstar Lime Company P.O. Box 121874 Fort Worth, Texas 76121-1874
Dated this day of	Aug 19 93 PHOENIX. ARIZONA 1993
Subscribed and sworn to before me this _/2 day of _August_, 1993 Litty L. Bookout Notary Public KITTY L. BOOKOUT MY COMMISSION EXPIRES December 21, 1998	* * * * * * * * * * * * * * * * * * *

Ray-Superior Project AC Lode Claims

Sections 23, 24, 26, & 35, Township 2 South, Range 12 East, Sections 19, 20, 29, 30, 31, & 32, Township 2 South, Range 13 East, Section 1, Township 3 South, Range 12 East, and Sections 5 & 6, Township 3 South, Range 13 East Pinal County, Arizona

Owner:

Chemstar Lime Company

P.O. Box 121874

Fort Worth, Texas 76121-1874

Claim Name	BLM Serial Number
AC 70 \	AMC 318701
AC 71)	AMC 318702
AC 72/	AMC 318703
AC 73/	AMC 318704
AC 79 \	AMC 318710
AC 13	
AC 80 }	AMC 318711 (
AC 81	AMC 318712
AC 82	AMC 318713)
AC 89	AMC 318720 -
AC 92 \	AMC 318723
)
AC 93	AMC 318724
AC 94	AMC 318725
AC 95	AMC 318726
AC 96	AMC 318727
AC 97	AMC 318728 \
	(
AC 98	AMC 318729
AC 99	AMC 318730
AC 100	AMC 318731
AC 101	AMC 318732
AC 102	AMC 318733 '
AC 109 \	AMC 318740
AC 110	AMC 318741
AC 111	AMC 318742
AC 112 \	AMC 318743 \
AC 113 (AMC 318744 (
AC 114)	AMC 318745
AC 124'	AMC 318755
AC 125	AMC 318756
AC 130	AMC 318761
AC 136 \	AMC 318767
\\	12.50.010500
AC 137	AMC 318768
AC 142	AMC 318773

93 + 94 Rental
ENTERED IN COMPUTER

8/30/93 Spires

Aug. 19 '93

HECEIVED

2. 1

Michael W. Bonnell Chemical Lime Company P.O. Box 121874 Fort Worth, TX 76121

EVIDENCE OF PAYMENT
Annual Rental Fee for Fiscal Years 1993 and 1994

STATE OF TEXAS)	SS	!					
COUNTY OF TARRANT	j		•					
TO ALL WHOM IT MAY CON	CERI	V :						
This will serve as a notice Exhibit "A" has paid the annual resort the assessment years beginning under Public Law 102-381 of Oct to hold such claims as authorized	ental f ng on tober	fee o Sep 5, 1	of \$100. otember 992, 10	00 for ead 1, 1992 a 6 Stat. 13	ch mining cla and Septemb 74, 1378-79,	aim or mill per 1, 1993 and intend	site, for	r eacl quire
Name and Address of Client or C	Owne	r:	•	P.O. Bo	ar Lime Com x 121874 orth, Texas	- •	1	
Dated this day of Michael W. Bonnell Geotechnician for Chemical Lim	را		_	, 1993		9:00 A.M. PHOENIX, ARIZONA	ff. 61 any	B.L.M. AZ STATE OFFICE
Subscribed and sworn to before this/2 _ day ofAugust **Lity	5£, 1	993		* * * * * * * * * * * * * * * * * * * *	* * * * * * RECORD	* * * * * ER'S STAN	* * * * ⁄IP	r

Exhibit "A"

Stardust Project

Sections 10 - 15, 23, & 24, Township 3 South, Range 15 East, G.&S.R.M. Sections 18 & 19, Township 3 South, Range 16 East, G.&S.R.M. Gila County, Arizona

Owner:

Chemstar Lime Company

P.O. Box 121874

Fort Worth, Texas 76121-1874

Claim Name	BLM Serial Number
SDL 15\	AMC 318816 \
SDL 16	AMC 318817 /
SDL 18	AMC 318819 \
SDL 19	AMC 318820)
SDL 20	AMC 318821
6DE 20	1
SDL 28	AMC 318829
SDL 32	AMC 318833
SDL 40\	AMC 318841 \
SDL 41	AMC 318842 ^{x8}
SDL 43	AMC 318844
SDL 45	AMC 318846
SDL 56	AMC 318857
SDL 58	AMC 318859
SDL 60	AMC 318861 /
SDL 71	AMC 318872
SDL 72	AMC 318873
SDL 73	AMC 318874
SDL 74)	AMC 318875 /
SDL 75 /	AMC 318876'
SDL 89	AMC 318890
SDL 103	AMC 318904
SDL 114 (AMC 318915 \
SDL 115 \	AMC 318916 \
SDL 116 \	AMC 318917
SDL 117	AMC 318918
SDL 118 /	AMC 318919 /
SDL 119 /	AMC 318920
SDL 129	AMC 318930
SDL 138 \	AMC 318939\
SDL 139 \	AMC 318940
)	
SDL 140 /	AMC 318941

93 L 94 Rental ENTERED IN COMPUTER

8/30/93 Seins

H. AZ STATE OFFICE

	1-27
Form 1370-4 (March 1984)	
	LAIM REN
C	LAIM REN
Applicant:	

UNITED STATES PARTMENT OF THE INTERIOR BEREAU OF LAND MANAGEMENT

RECEIPT AND ACCOUNTING ADVICE

NO. 1901017

WG/AZ

08/19/93

TAL FEE 1993 &1994 (102)

TAL FEE 1994 (29)

CHEMICAL MANAGEMENT CO. INC

34 13

23, 300.00

BOX 121874 FORT WORTH TX.76121-1874 SAME CK.# 13184 Remitter: 817-732-8164

LEASE MANAG	EMENT DATA	□new	□ui	PDATE]PAY	MENT	1					
ORIGINAL	SERIAL NO.	ASG.	TYP		Т.	CT.		;	FUND SYMBO	Lo	ACRES/UNITS		RATE
/SWC 2100	NAC TOT ON				ļ		<u> </u>						
HMC 3180	316, ET AL	:									A- 1	1	
			·										
AMOUNT	ANV. DATE	EXP.	DATE	BILLO	CYC.	S/C	DIS	TRICT	NEXT BILL	MISC. DA	ATA	U of M	ACTUAL UNITS
· · · · · · · · · · · · · · · · · · ·	_			ļ.				11 11 11 1	i				
· · · · · · · · · · · · · · · · · · ·													
ASSIGNMENT	r SERIAL NO.	ASG.	TYI	PE S	T.	CTY	·		I FUND SYMBOL	1	A	CRES/UNITS	RATE
	:												
		4		11.						: .			
•			,			-							
AMOUNT	ANV. DATE	EXP.	DATE	BILL C	YC.	S/C	DIS	TRICT	NEXT BILL	MISC. D	АТА	U of M	ACTUAL UNITS
								.•					
·			•					•			·		
			· 				L	,					
ACTION	APPLY R			TY.	· A1	MOUN	T	Remark	s:				
!	101.001.	502	+		9		·		• • • • • • • • • • • • • • • • • • • •				
FILING FEE										•			
RENTAL					٠.								
UNEARNED						j.							
REFUND													
TOTAL		ş parit				ŲM.							
AMOUNT DUE								BY:		ie A			DATE:
Lease in Es	crow?									MMS U	SE O	NLY	
KGS?		Of Inter					4	BILLE	E NUMBER		-	FOREST RI	
Auto Renew		Operato Operato Bond F		ıs:				ocs	SECTION				
	.	Annu P				A-27		CO	<u>JE</u>				
The state of the s		7.00	VΓ	CV 1175 \$865 \$765	NOTE BY	CAS	E FOL	DER CO)PY				
	to the second se	7 TO THE STATE OF T	NEL SANS							1 7583	Medicibilities.	Con Various Landscon Straight	derive a 2 miles divine a marie as I control and the En-

302812

After Recording Return To:

Earl W. Abbott 3841 Amador Way Reno, Nevada 89502

AFFIDAVIT OF PERFORMANCE OF ANNUAL LABOR

STATE OF NEVADA))ss. County of Washoe)

Earl W. Abbott, being duly sworn, deposes and says that he is a citizen of the United States and more than eighteen years of age, resides at 3841 Amador Way, in Reno, Washoe County, Nevada, is personally acquainted with the unpatented placer mining claims listed below and located in Section 1, Township 24 South, Range 25 East, Cochise County, Arizona.

Claim Name	Cochise Book	Page	BLM Serial Number
Howard Sidney No. 3	9102	1889	AMC 299902
Howard Sidney No. 4	9102	1890	AMC 299903
HS #5	9040	7204	AMC 295242
HS #6	9040	7205	AMC 295243
HS #7	9040	7206	AMC 295244
HS #8	9040	7207	AMC 295245
LHP 1	9002	3323	AMC 302812
LHP 2	9002	3324	AMC 302813
LHP 3	9002	3325	AMC 302814

That between the 1st day of September, 1991, A.D. and 31st day of August, 1992, A.D., at least Nine Hundred Dollars (\$900.00) worth of work and improvements were done and performed upon said group of contiguous claims, not including the location of said claims. Such work and improvements were made by and at the expense of Chemstar Lime Company, owner of said claims, for the purpose of complying with the laws of the United States pertaining to assessment or annual work, and Steve Bell, Quarry Superintendent was the person employed by the owner and who labored upon said group of claims, did said work and improvements, the same being as follows, to wit: Drilling, blasting, mining, and processing rock upon the Howard Sidney No. 3 and Howard Sidney No. 4 claims, for the benefit of all of the claims in the group.

Earl W. Abbott,

Agent for Chemstar Lime Company

Subscribed and sworn before me

___ day of December, 1992

Notary

Vicky Brough-Burron POTARY PUBLIC STATE OF NEVADA VASSOE COUNTY

AFTER RECORDING RETURN TO: STANLEY T. KRUKOWSKI CHEMSTAR LIME COMPANY BMI COMPLEX, P.O. BOX 127 HENDERSON, NV 89015

SS.

AFFIDAVIT OF ANNUAL ASSESSMENT WORK

312676 299902

302812

312579

29524

SR

STATE OF NEVADA

COUNTY OF CLARK

I, Stanley T. Krukowski, on behalf of Chemstar Lime Company, do hereby certify the following:


- I. That, as required and authorized by 30 U.S.C. Sec. 28, A.R.S. Sec. 27-208 and C.F.R. Secs. 3833.2-1 (b) and 3833.2-2, labor was performed, improvements were made, or expenditures for labor or improvements were made having a value in excess of One Thousand Eight Hundred Dollars (U.S. \$1,800.00) on the contiguous unpatented Mining Claims listed in Exhibit "A" and situated in Sections 1 and 12, Township 24 South, Range 25 East and Sections 6 and 7, Township 24 South, Range 26 East, Cochise County, Arizona.
- II. That such expenditures, work, or improvements were made in the amount of at least One Hundred Dollars per claim, by or at the expense of Chemstar Lime Company, whose current mailing address is BMI Complex, P.O. Box 127, Henderson, Nevada 89015, for the assessment year ending September 1, 1991.
- III. That such labor or improvements were performed or supervised by Mike Eliasen, Plant Manager, Chemstar Lime Company, Route 1, Box 110, Douglas, Arizona 85607 on behalf of Chemstar Lime Company, BMI Complex, P.O. Box 127, Henderson, Nevada 89015.
- IV. That said labor and improvements consisted of drilling, blasting, mining and processing rock. Such work was performed on unpatented mining claims LHP1 through LHP3, HS 3 and 4, Lisa No. 1, Susan No. 1, Meredith No. 1, Tracy No. 1, Nanci No. 1 and Alison No. 1 amended for the benefit of the group of contiguous mining claims listed in Exhibit "A" facilitating the development of the claims as a mine and the extraction of ore therefrom.
- V. That each claim herein described is held and claimed by the owner for the valuable minerals contained therein, and the owner intends to continue development of each such claim, and that, as authorized and permitted by 43 U.S.C. Sec. 1744 (a), A.R.S. Sec. 27-208, and 43 C.F.R. Secs. 3833.2-1(b), 3833.2-3(a), and for each mining claim described above, NOTICE OF INTENTION TO HOLD THE MINING CLAIM is hereby given, and that, without reference to the performance of labor and making of improvements annually or the filing of this Affidavit as evidence thereof, the owner intends to hold and develop each such claim as authorized by the General Mining Law of 1872, as amended. 30 U.S.C. Secs. 22 et. seq.

Stanley T. Krukowski

Stanley T. Kurkoushi

Geologist for Chemstar Lime Company

Subscribed and sworn before me this ______, 1991.



Calhen E. Harris Notary Public

EXHIBIT "A"

MINING CLAIM

AMC #

295243 \.

302812): 302814

312676 312677 312677 312679 312678 312676 312679 312676 Alison No. 1 Amended Nanci No. 1 Tracy No. 1 Meredith No. 1 312579 312678 Susan No. 1 Lisa No. 1 312580 312581 Howard Sidney No. 1 > Howard Sidney No. 2 299902 299903 HS #3 HS #4 HS #5 \ HS #6 HS #7 295242 295244 295245 HS #8 LHP -1 \
LHP -2 LHP -3

312676 - 70-200 in No.1 312677 - 702/10 #11 312678 - 2000 #1 212679 - 2000 #1





FEE # 911225068 OFFICIAL RECORDS COCHISE COUNTY HOUR DATE 12/12/91

REQUEST OF CHEMSTAR LIME CO CHRISTINE RHODES-RECORDER 15.00 PAGES: 2

CHEMSTAR LIME CO BOX 127

HENDERSON , NV. 89015

911225068

AFTER RECORDING RETURN TO: STANLEY T. KRUKOWSKI CHEMSTAR LIME COMPANY BMI COMPLEX, P.O. BOX 127 HENDERSON, NV 89015

AFFIDAVIT OF ANNUAL ASSESSMENT WORK

STATE OF NEVADA

ss.

COUNTY OF CLARK

- I, Stanley T. Krukowski, on behalf of Chemstar Lime Company, do hereby certify the following:
- I. That, as required and authorized by 30 U.S.C. Sec. 28, A.R.S. Sec. 27-208 and C.F.R. Secs. 3833.2-1 (b) and 3833.2-2, labor was performed, improvements were made, or expenditures for labor or improvements were made having a value in excess of One Thousand Six Hundred Dollars (U.S. \$1,600.00) on the contiguous unpatented GCP Placer Claims listed in Exhibit "A" and situated in Sections 33 and 34, Township 23 South, Range 25 East, Cochise County, Arizona.
- II. That such expenditures, work, or improvements were made in the amount of at least One Hundred Dollars per claim, by or at the expense of Chemstar Lime Company, whose current mailing address is BMI Complex, P.O. Box 127, Henderson, Nevada 89015, for the assessment year ending September 1, 1991.
- III. That such labor or improvements were performed or supervised by Steve Bell, Chemstar Lime Company, Route 1, Box 110, Douglas, Arizona 85607 on behalf of Chemstar Lime Company, BMI Complex, P.O. Box 127, Henderson, Nevada 89015.
- IV. That said labor and improvements consisted of a drilling program and related activities performed on placer claims GCP 1 through GCP 4, GCP 9, GCP 12 and 13, for the benefit of the group facilitating the development of the claims as a mine and the extraction of ore therefrom.
- V. That each claim herein described is held and claimed by the owner for the valuable minerals contained therein, and the owner intends to continue development of each such claim, and that, as authorized and permitted by 43 U.S.C. Sec. 1744 (a), A.R.S. Sec. 27-208, and 43 C.F.R. Secs. 3833.2-1(b), 3833.2-3(a), and for each mining claim described above, NOTICE OF INTENTION TO HOLD THE MINING CLAIM is hereby given, and that, without reference to the performance of labor and making of improvements annually or the filing of this Affidavit as evidence thereof, the owner intends to hold and develop each such claim as authorized by the General Mining Law of 1872, as amended. 30 U.S.C. Secs. 22 et. seq.

Stanley T. Krukowski Geologist for Chemstar Lime Company

Subscribed and sworn before me this day of Decimber, 1991

Calhlen & Chris Notary Public




EXHIBIT "A"

MINING CLAIM	AMC #
GCP -1 \	302815 🔨
GCP -2	302816
GCP -3	302817 • /
GCP -4	302818
GCP -5	302819 -
GCP -6	302820 .
GCP -7	302821.
GCP -8 >	302822
GCP -9 /	302823.
GCP-10	302824.
GCP-11	302825
GCP-12	302826
GCP-13	302827 •
GCP-14)	302828



FEE # 911225065 OFFICIAL RECORDS COCHISE COUNTY DATE HOUR 12/12/91 4

REQUEST OF
CHEMSTAR LIME CO
CHRISTINE RHODES-RECORDER
FEE: 15.00 PAGES: 2

CHEMSTAR LIME CO BOX 127 HENDERSON , NV. 89015

911225065

AFTER RECORDING RETURN TO: STANLEY T. KRUKOWSKI CHEMSTAR LIME COMPANY BMI COMPLEX, P.O. BOX 127 HENDERSON, NV 89015

AFFIDAVIT OF ANNUAL ASSESSMENT WORK

STATE OF NEVADA

ss.

COUNTY OF CLARK

- I, Stanley T. Krukowski, on behalf of Chemstar Lime Company, do hereby certify the following:
- I. That, as required and authorized by 30 U.S.C. Sec. 28, A.R.S. Sec. 27-208 and C.F.R. Secs. 3833.2-1 (b) and 3833.2-2, labor was performed, improvements were made, or expenditures for labor or improvements were made having a value in excess of Five Hundred Dollars (U.S. \$500.00) on the contiguous unpatented GCP Placer Claims listed in Exhibit "A" and situated in Section 3, Township 24 South, Range 25 East, Cochise County, Arizona.
- II. That such expenditures, work, or improvements were made in the amount of at least One Hundred Dollars per claim, by or at the expense of Chemstar Lime Company, whose current mailing address is BMI Complex, P.O. Box 127, Henderson, Nevada 89015, for the assessment year ending September 1, 1991.
- III. That such labor or improvements were performed or supervised by Steve Bell, Chemstar Lime Company, Route 1, Box 110, Douglas, Arizona 85607 on behalf of Chemstar Lime Company, BMI Complex, P.O. Box 127, Henderson, Nevada 89015.
- IV. That said labor and improvements consisted of a drilling program and related activities performed on placer claims GCP 15 and GCP 18 for the benefit of the group facilitating the development of the claims as a mine and the extraction of ore therefrom.
- V. That each claim herein described is held and claimed by the owner for the valuable minerals contained therein, and the owner intends to continue development of each such claim, and that, as authorized and permitted by 43 U.S.C. Sec. 1744 (a), A.R.S. Sec. 27-208, and 43 C.F.R. Secs. 3833.2-1(b), 3833.2-3(a), and for each mining claim described above, NOTICE OF INTENTION TO HOLD THE MINING CLAIM is hereby given, and that, without reference to the performance of labor and making of improvements annually or the filing of this Affidavit as evidence thereof, the owner intends to hold and develop each such claim as authorized by the General Mining Law of 1872, as amended. 30 U.S.C. Secs. 22 et. seq.

Stanley T. Krukowski Geologist for Chemstar Lime Company

Subscribed and sworn before me this ______, 1991

Callen E. Harris Notary Public Notary Public-State Of Nevada GOUNTY OF CLARK CATHLEEN E. HARRIS My Commission Expires May 29, 1995

EXHIBIT "A"

MINING CLAIM	<u>AMC #</u>
GCP -15	302829
GCP -16	302830
GCP -17	302831
GCP -18	302832

BE CENTED BLIK AZ STATE OFFICE BLIK AZ STATE OFFICE OFFICE BLIKE B



FEE # 911225067
OFFICIAL RECORDS
COCHISE COUNTY
DATE HOUR
12/12/91 4

REQUEST OF
CHEMSTAR LIME CO
CHRISTINE RHODES-RECORDER
FEE: 15.00 PAGES: 2

911225067 CHEMSTAR LIME CO

BOX 127 HENDERSON , NV. 89015 AFTER RECORDING RETURN TO: STANLEY T. KRUKOWSKI CHEMSTAR LIME COMPANY BMI COMPLEX, P.O. BOX 127 HENDERSON, NV 89015

AFFIDAVIT OF ANNUAL ASSESSMENT WORK

STATE OF NEVADA

ss.

COUNTY OF CLARK

- I, Stanley T. Krukowski, on behalf of Chemstar Lime Company, do hereby certify the following:
- I. That, as required and authorized by 30 U.S.C. Sec. 28, A.R.S. Sec. 27-208 and C.F.R. Secs. 3833.2-1 (b) and 3833.2-2, labor was performed, improvements were made, or expenditures for labor or improvements were made having a value in excess of One Thousand Eight Hundred Dollars (U.S. \$1,800.00) on the contiguous unpatented Mining Claims listed in Exhibit "A" and situated in Sections 1 and 12, Township 24 South, Range 25 East and Sections 6 and 7, Township 24 South, Range 26 East, Cochise County, Arizona.
- II. That such expenditures, work, or improvements were made in the amount of at least One Hundred Dollars per claim, by or at the expense of Chemstar Lime Company, whose current mailing address is BMI Complex, P.O. Box 127, Henderson, Nevada 89015, for the assessment year ending September 1, 1991.
- III. That such labor or improvements were performed or supervised by Mike Eliasen, Plant Manager, Chemstar Lime Company, Route 1, Box 110, Douglas, Arizona 85607 on behalf of Chemstar Lime Company, BMI Complex, P.O. Box 127, Henderson, Nevada 89015.
- IV. That said labor and improvements consisted of drilling, blasting, mining and processing rock. Such work was performed on unpatented mining claims LHL 1 through LHL 4, HS 3 and 4, Lisa No. 1, Susan No. 1, Meredith No. 1, Tracy No. 1, Nanci No. 1 and Alison No. 1 amended for the benefit of the group of contiguous unpatented mining claims listed in Exhibit "A" facilitating the development of the claims as a mine and the extraction of ore therefrom.
- V. That each claim herein described is held and claimed by the owner for the valuable minerals contained therein, and the owner intends to continue development of each such claim, and that, as authorized and permitted by 43 U.S.C. Sec. 1744 (a), A.R.S. Sec. 27-208, and 43 C.F.R. Secs. 3833.2-1(b), 3833.2-3(a), and for each mining claim described above, NOTICE OF INTENTION TO HOLD THE MINING CLAIM is hereby given, and that, without reference to the performance of labor and making of improvements annually or the filing of this Affidavit as evidence thereof, the owner intends to hold and develop each such claim as authorized by the General Mining Law of 1872, as amended. 30 U.S.C. Secs. 22 et. seq.

Stanley T. Krukowski

Geologist for Chemstar Lime Company

RECEIVED
BLIS AZ STATE OFFICE
SLUG AGENTS

Subscribed and sworn before me this day of been 1991.

Collens, dans Notary Public



EXHIBIT "A"

MINING CLAIM	AMC #
√ Alison No. 1 Amended	312579 \
√ Nanci No. 1	312676
/ Tracy No. 1	312677
/ Meredith No. 1	312678
Susan No. 1	312679
Lisa No. 1	312582
√ Howard Sidney No. 1	312580
/ Howard Sidney No. 2	312581 \ \ \ \ \ \ \ \ \ \ \ \ \ \ \ \ \ \ \
√ HS #3	299902 \ duffinite
✓ HS #4	299903 \
√ HS #5	295242
√ HS #6	295243
√ HS #7	295244
√HS #8	295245
LHL -1 Amended \	302833 √∙
LHL -2	203834
LHL -3	302835 /•
LHL -4	302836





FEE # 911225069
OFFICIAL RECORDS
COCHISE COUNTY
DATE HOUR
12/12/91 4

REQUEST OF
CHEMSTAR LIME CO
CHRISTINE RHODES-RECORDER
FEE: 15.00 PAGES: 2

CHEMSTAR LIME CO BOX 127

BOX 127 HENDERSON , NV. 89015

911225069

1

AFTER RECORDING RETURN TO: STANLEY T. KRUKOWSKI CHEMSTAR LIME COMPANY BMI COMPLEX, P.O. BOX 127 HENDERSON, NV 89015

AFFIDAVIT OF ANNUAL ASSESSMENT WORK

STATE OF NEVADA

COUNTY OF CLARK

312579 312676 299902 ss. 295242

SR

I, Stanley T. Krukowski, on behalf of Chemstar Lime Company, do hereby certify the following:

- That, as required and authorized by 30 U.S.C. Sec. 28, A.R.S. Sec. 27-208 and C.F.R. Secs. 3833.2-1 (b) and 3833.2-2, labor was performed, improvements were made, or expenditures for labor or improvements were made having a value in excess of One Thousand Six Hundred Dollars (U.S. \$1,600.00) on the contiguous unpatented GCL Lode Claims listed in Exhibit "A" and situated in Sections 33 and 34, Township 23 South, Range 25 East, Cochise County, Arizona.
- II. That such expenditures, work, or improvements were made in the amount of at least One Hundred Dollars per claim, by or at the expense of Chemstar Lime Company, whose current mailing address is BMI Complex, P.O. Box 127, Henderson, Nevada 89015, for the assessment year ending September 1, 1991.
- That such labor or improvements were performed or supervised by Steve Bell, Chemstar Lime Company, Route 1, Box 110, Douglas, Arizona 85607 on behalf of Chemstar Lime Company, BMI Complex, P.O. Box 127, Henderson, Nevada 89015.
- That said labor and improvements consisted of a drilling program and related activities performed on lode claims GCL 1 through GCL 4, GCL 10 and GCL 11, and GCL 14 and GCL 15 for the benefit of the group facilitating the development of the claims as a mine and the extraction of ore therefrom.
- That each claim herein described is held and claimed by the owner for the valuable minerals contained therein, and the owner intends to continue development of each such claim, and that, as authorized and permitted by 43 U.S.C. Sec. 1744 (a), A.R.S. Sec. 27-208, and 43 C.F.R. Secs. 3833.2-1(b), 3833.2-3(a), and for each mining claim described above, NOTICE OF INTENTION TO HOLD THE MINING CLAIM is hereby given, and that, without reference to the performance of labor and making of improvements annually or the filing of this Affidavit as evidence thereof, the owner intends to hold and develop each such claim as authorized by the General hold and develop each such claim as authorized by the General Mining Law of 1872, as amended. 30 U.S.C. Secs. 22 et. seq.

Stanley T. Krukowski

Geologist for Chemstar Lime Company

Subscribed and sworn before me this day of December, 1991.

Calhleen & Alow Notary Public




EXHIBIT "A"

MINING CLAIM	AMC #
GCL -1 \	302837 ∕ •
GCL -2)	302838
GCL -3	302839
GCL -4	302840
GCL -5	302841
GCL -6	302842
GCL -7	302843
GCL -8	302844
GCL -9	302845
GCL-10 /	302846 🦫
GCL-11	302847 ∮
GCL-12	302848
GCL-13	302849
GCL-14	302850
GCL-15	302851 √
GCL-16	302852 🐍





FEE # 911225064
OFFICIAL RECORDS
COCHISE COUNTY
DATE HOUR
12/12/91 4

REQUEST OF
CHEMSTAR LIME CO
CHRISTINE RHODES-RECORDER
FEE: 15.00 PAGES:

AFTER RECORDING RETURN TO: STANLEY T. KRUKOWSKI CHEMSTAR LIME COMPANY BMI COMPLEX, P.O. BOX 127 HENDERSON, NV 89015

AFFIDAVIT OF ANNUAL ASSESSMENT WORK

STATE OF NEVADA

ss.

COUNTY OF CLARK

- I, Stanley T. Krukowski, on behalf of Chemstar Lime Company, do hereby certify the following:
- I. That, as required and authorized by 30 U.S.C. Sec. 28, A.R.S. Sec. 27-208 and C.F.R. Secs. 3833.2-1 (b) and 3833.2-2, labor was performed, improvements were made, or expenditures for labor or improvements were made having a value in excess of Five Hundred Dollars (U.S. \$500.00) on the contiguous unpatented GCL Lode Claims listed in Exhibit "A" and situated in Section 3, Township 24 South, Range 25 East, Cochise County, Arizona.
- II. That such expenditures, work, or improvements were made in the amount of at least One Hundred Dollars per claim, by or at the expense of Chemstar Lime Company, whose current mailing address is BMI Complex, P.O. Box 127, Henderson, Nevada 89015, for the assessment year ending September 1, 1991.
- III. That such labor or improvements were performed or supervised by Steve Bell, Chemstar Lime Company, Route 1, Box 110, Douglas, Arizona 85607 on behalf of Chemstar Lime Company, BMI Complex, P.O. Box 127, Henderson, Nevada 89015.
- IV. That said labor and improvements consisted of a drilling program and related activities performed on lode claims GCL 17 and GCL 21 for the benefit of the group facilitating the development of the claims as a mine and the extraction of ore therefrom.
- V. That each claim herein described is held and claimed by the owner for the valuable minerals contained therein, and the owner intends to continue development of each such claim, and that, as authorized and permitted by 43 U.S.C. Sec. 1744 (a), A.R.S. Sec. 27-208, and 43 C.F.R. Secs. 3833.2-1(b), 3833.2-3(a), and for each mining claim described above, NOTICE OF INTENTION TO HOLD THE MINING CLAIM is hereby given, and that, without reference to the performance of labor and making of improvements annually or the filing of this Affidavit as evidence thereof, the owner intends to hold and develop each such claim as authorized by the General Mining Law of 1872, as amended. 30 U.S.C. Secs. 22 et. seq.

Stanley T. Kukowski

Stanley T. Krukowski Geologist for Chemstar Lime Company

Subscribed and sworn before me this _______, 1991.

Caller E. Claris Notary Public




EXHIBIT "A"

MINING CLAIM	AMC #	
GCL -17 GCL -18 GCL -19 GCL -20 GCL -21	302853 302854 302855 302856 302857	• •





FEE # 911225066
OFFICIAL RECORDS
COCHISE COUNTY
DATE HOUR
12/12/91 4

REQUEST C

OF

CHEMSTAR LIME CO CHRISTINE RHODES-RECORDER

FEE: 15.

15.00

PAGES :

2

CHEMSTAR LIME CO

BOX 127

HENDERSON

, NV. 89015

911225066

911225066

CHEMSTAR LIME

CHEMSTAR, Inc. P.O. Box 127 BMI Complex Henderson, NV 89015 702-565-3833 FAX 702-565-7473

December 20, 1991

Bureau of Land Management Arizona State Office 3707 North 7th Street Public Room, Third Floor Phoenix, Arizona 85014

Attention: Chief, Lands and Minerals Offices

Re: Affidavit of Annual Assessment Work

Enclosed please find our check in the amount of \$370.00 to cover the cost to record the enclosed Affidavits of Annual Assessment. There is a total of 74 claims.

Please return the recorded copies to our office at the address listed on the documents.

If there are any questions please contact me at (702) 565-3833. Thank you for your assistance.

Sincerely,

Pamela S. Villareal CHEMSTAR LIME COMPANY

Enclosures

cc: file

Form 1370-41 (March 1984)

UNITED STATES DEPARTMENT OF THE INTERIOR BUREAU OF LAND MANAGEMENT

RECEIPT AND ACCOUNTING ADVICE

No. 1718483

SM/AZ

Subject:

AFFIDAVITS OF ASSESSMENT WORK (60)

89015

11 12 ä. 819 11

300.00 70.00

Applicant:

CHEMSTAR INC. BM1 COMPLEX P. O. BOX 127 HENDERSON, NV

SAME - CK #1832

Remitter: 565-3833

Assignor:

LEASE MANAGE	MENT DATA	□NEW	Dυ	PDA7	re l	□ PAY	MENT						
ORIGINAL S	ERIAL NO.	ASG.	TYP	E	ST.	CT	Υ.		FUND SYMB	OL		ACRES/UNITS	RATE
AMC 3028	37, ET AL		<u> </u>			ļ							
	,						\dashv		†				
AMOUNT	ANV. DATE	EXP.	DATE	BII	LL CYC.	S/C	DIS	TRICT	NEXT BIL	L MISC. DA	ATA	U of M	ACTUAL UNIT
	_					l							
													- ·
ASSIGNMENT	SERIAL NO.	ASG.	TYF	Έ	ST.	CTY	·		FUND SYMBO	OL		CRES/UNITS	RATE
				П								CRES, CHIIS	KAID
										·			
	<u> </u>						\perp						
AMOUNT	ANV. DATE	EXP.	DATE	BIL	L CYC.	S/C	DIST	TRICT	NEXT BILL	MISC. DA	ATA	U of M	ACTUAL UNIT
	=												
	APPLY R			<u></u>				Damani					
ACTION	FUNDSYM	BOL	CT	ΓY.	A1	MOUN	Remarks: Overpayment Ouptiones				4		
FILING FEE									OUS	rpayu	ei	Y	
RENTAL										, , ,	-	-	
					1	····			in	upter	ع) م	S	
	·				<u> </u>			i					
UNEARNED													
REFUND	•				1 2	0,0							
7077.4.1					 	<i>D</i> , 0							
TOTAL		-			<u> </u>			Ac	W. sam				
AMOUNT DUE								BY: 🕳	w.sgm	Rutur	ey o	۱ د	DATE: 12-26
Lease in Escre	ow?								FOR	MMS US	ÉΟ	NLY	
Auto Escalate	s?	Of Intere		.,				BILLE	E NUMBER		_	FOREST RE	FUGE
Auto Renew?	,	Operator		•				ocs	SECTION	ļ	\dashv		- ,
		Bond Fil	ed?					cor	Dk		\bot		

CASE FOLDER COPY

UCT 30 1989 9AM

AFFIDAVIT OF PERFORMANCE OF ANNUAL WORK

State of Arizona } ss County of Cochise } 278728 295262

Michael Eliasen, Plant Manager and Agent for Can-Am Corporation/CHEMSTAR, INC., P.O. Drawer T, Douglas, Arizona 85608, being duly sworn according to law deposes and says that he is a citizen of the United States, more than eighteen years of age and that all of the facts set forth in this affidavit are true and correct according to the best of their knowledge, information and belief.

That he is personally acquainted with the mining claims named:

Claim Name	AMC No. County Book No.	Page #
Six Cousins No. 1	278757 . 305	184
Six Cousins No. 2	278758 , 305	185
Six Cousins No. 3	278759 305	186
Six Cousins No. 4	278760 305	187
Six Cousins No. 5	278761 305	188
Six. Cousins No. 6	278762 305	189
Six Cousins No. 7	278763 305	190
Six Cousins No. 8	278764 305	191

And that they are situated in the Glance Creek
Mining District, Cochise County, Arizona, the location of
which is recorded in the office of the County Recorder in
the Books listed above.

That between the dates of <u>September 1, 1988</u> and <u>September 1, 1989</u> at least Eight Hundred (\$800.00) dollars worth of work and improvements were done and performed upon these claims, not including location work.

The work and improvements were made by and at the expense of Can-Am Corporation and/or Chemstar, Inc., owners of the mine for the purpose of complying with the laws of the United States pertaining to assessments of annual work.

Dean Vaughn, Dean Lemon, Raymundo Luzania, Edmundo Moran, and Clayton Lemon were the names of the persons employed by the owner who labored to do the work and improvements.

BLM. AZ STATE OFFICE

NOV 27 1989

The work consisted of removal of overburden, mining of limestone, exploration drilling and access road improvement on these or contiguous claims.

DATED:

October 30, 1989

Signature

Subscribed to and sworn before me, a Notary Public, this

30THday of OCTUBER, 1989, by L. KATHLEEN DYLER

My Commission expires August 1, 1991.

Notary Public

Similar mining

RECEIVED

B.L.M. AZ STATE OFFICE

NOV-27 1989

7:45 A.M.
FEE # 891021891 PHOENIX, ARIZONA
OFFICIAL RECORDS
COCHISE COUNTY
DATE HOUR

10/30/89

REQUEST OF
CHEMSTAR INC DOUGLAS PLANT
CHRISTINE RHODES-RECORDER
FEE: 15.00 PAGES:

891021891 CHEMSTAR INC DOUGLAS PLANT RT 1 BOX 110 DOUGLAS , AZ. 85607

AFFIDAVIT OF PERFORMANCE OF ANNUAL WORK

State of Arizona } County of Cochise)

Michael Eliasen, Plant Manager and Agent for .Can-Am Corporation/Chemstar, Inc., P.O. Drawer T, Douglas, Arizona 85608, being duly sworn according to law deposes and says that he is a citizen of the United States more than eighteen years of age and that all of the facts set forth in this affidavit are true and correct according to the best of their knowledge, information and belief.

That he is personally acquainted with the mining claims named:

Claim Name	AMC No. Cour	nty Book No	. Page #	
Lime Hill	278756,	692	174	
Howard Sidney No. 1	278754	614	408	
Howard Sidney No. 2	278755 •	614	409	RECEIVED
HS #5	295242	89040	7204 B.L.	M. AZ STATE OFFIC
HS #6	295243	89040	7205	NOV 27 1989
HS #7	295244	89040		7:45 A.M.
HS #8	295245	89040	7207	HOENIX, ARIZONA
Susan No. 1	278732	312	226	
Lisa No. 1	278728	312	227	
Alison No. 1	278729 🗸	312	222	
Nanci No. 1	278730	312	223	
Tracy No. 1	278733	312	224	
Meredith No. 1	278731	312	225	

And that they are situated in the Paul Mining District, Cochise County, Arizona, the location of which is recorded in the office of the County Recorder in the Books listed above.

That between the dates of September 1, 1988 and September 1, 1989 at least One Thousand (\$1,000.00) dollars worth of work and improvements were done and performed upon these claims, not including location work.

The work and improvements were made by and at the expense of Can-Am Corporation and/or Chemstar, Inc., owners of the mine for the purpose of complying with the laws of the United States pertaining to assessments of annual work.

Dean Vaughn, Dean Lemon, Raymundo Luzania, Edmundo Moran, and Crayton Lemon were the names of the persons employed by the owner who labored to do the work and improvements.

The work consisted of removal of overburden, mining of limestone, exploration drilling and access road improvement on these or contiguous claims.

Subscribed to and sworn before me, a Notary Public, this 30+4 day of OCTOBER, 1989, by MICHAEL ELIASEN

My Comission expires 8 - 1 - 91

Santanine Maria

RECEIVED B.L.M. AZ STATE OFFICE

NOV 27 1989

7:45 A.M. PHOENIX. ARIZONA



FEE # 891021892 OFFICIAL RECORDS DATE 10/30/89

REQUEST OF CHEMSTAR INC DOUGLAS PLANT CHRISTINE RHODES-RECORDER 15.00 PAGES: :

891021892

CHEMSTAR INC DOUGLAS PLANT RT 1 BOX 110 DOUGLAS

AZ. 85607

NOTICE!!

These documents have been scanned!

Do not place un-scanned documents beneath this notice!

Do not remove this notice from this file!

GPO Jacket No. 560-102 Print Order 61540 Rise Business Services, LLC Job=AZ15 8/2/2019



Box Number= AZ15196



Claim Begin-End: AMC295242-AMC295245

5 Miscellaneous



CHEMICAL LIME

TECHNICAL DEVELOPMENT CENTER

P.O. Box 121874 Fort Worth, TX 76121-1874 3732 Hulen Street Fort Worth, TX 76107-6816 817-732-8164 FAX 817-732-8144

June 21, 1993

Tom Reitmyer Bureau of Land Management P. O. Box 16563 Phoenix, AZ 85011

Dear Mr. Reitmyer,

Enclosed you will find a list of the claims that need to be amended with a change of company name. We have previously sent to you the documentation of the company name change from Chemstar, Inc. to Chemstar Lime Company.

Also, please find our check for \$105.00 to cover the \$5.00 per claim amendment fee.

If you need any additional information please contact me at the above number.

Sincerely,

Keith Vickers

Geologist

(See 295242 For Complete package)

295242-2952451 299903V 302833-302836 V 312579-31258/V 312676, 312677, 3/2679 V 325951-325956

ENTERED IN COMPUTER



Claims for Chemstar Lime (Company
Claim Name	AMC#
L H L - 1 Amended	302833 -
L H L - 2	302834 -
L H L - 3	302835 _
L H L - 4	302836_
Howard Sydney #1	312580 -
Howard Sydney #2	312581
Howard Sydney #4	299903 ~
HS #5	295242 -
HS #6	295243 /
HS #7	295244_
HS #8	295245 -
HS #9	325955 ~
HS #10	325956
Alison #1	312579 -
Nancie #1	312677~
Tracy #1	312679
Susan #2	325951 -
Susan #3	325952 /
Susan #4	325953~
Susan #5	325954 ~
Meredith #1	312676

The State of the S

RECEIVED



TECHNICAL DEVELOPMENT CENTER

P.O. Box 121874
Fort Worth, TX 76121-1874
3732 Hulen Street
Fort Worth, TX 76107-6816
817-732-8164 FAX 817-732-8144

May 17, 1993

Bureau of Land Management P. O. Box 16563 Phoenix, AZ 85011

To whom it may concern,

Enclosed you will find documentation on the change of name for CANAM LIME, INC. to CHEMSTAR LIME COMPANY. We wish to have this information placed in our records to show that all of CANAM LIME, INC claims are now property of CHEMSTAR LIME COMPANY.

If you need any additional information please contact me at the address above.

Sincerely,

Keith Vickers

Kurlo U-Vilus

Geologist

PHOENIX, AMIZONA

EG. DZ ATH

BI.M. AZ STATE SPRISE





OFFICE OF THE

CORPORATION COMMISSION

I, THE EXECUTIVE SECRETARY OF THE ARIZONA CORPORATION

COMMISSION DO HEREBY CERTIFY that the following listed documents for CHEMSTAR LIME COMPANY are on file in this office.

- (1) Articles of Incorporation and Certificate of disclosure for CANAM LIME, INC. filed April 7th, 1985.
- (2) Publication of Articles filed March 22nd, 1975.
- (3) Certificate of Amendment of Articles of Incorporation of CANAM LIME, INC. changing its name to CAN-AM CORPORATION filed January 9th, 1976.
- (4) Publication of Amendment filed February 2nd, 1976.
- (5) Annual Report for year ending March 31st, 1976 filed August 16th, 1976.




IN WITNESS WHEREOF, I have hereunto set my hand and affixed the official seal of the Arizona Corporation Commission. Done at Phoenix, the Capital, this

21st day of August

19<u>91</u>, A.D.

Executive Secretary

By



OFFICE OF THE

CORPORATION COMMISSION

- (6) Annual Report for year ending March 31st, 1977 filed July 19th, 1977.
- (7) Annual Report for year ending March 31st, 1978 filed November 2nd, 1978.
- (8) Annual Report for year ending March 31st, 1979 filed August 8th, 1979.
- (9) Annual Report for year ending March 31st, 1980 filed September 11th, 1980.
- (10) Annual Report for Year ending Spetember 30th, 1980 filed March 20th, 1981.
- (11) Articles of Amendment to the Articles of Incorporation of CAN-AM CORPORATION filed November 18th, 1981
- (12) Publication of Amendment filed December 24th, 1981.
- (13) Annual Report for year ending September 30th, 1982 filed March 16th, 1983.



IN WITNESS WHEREOF, I have hereunto set my hand and affixed the official seal of the Arizona Corporation Commission. Done at Phoenix, the Capital, this

21st day of <u>August</u>

19_91___,

James Matthews

<u>ALALAHARIA BARIA BARIA</u>

xecutive Secretary

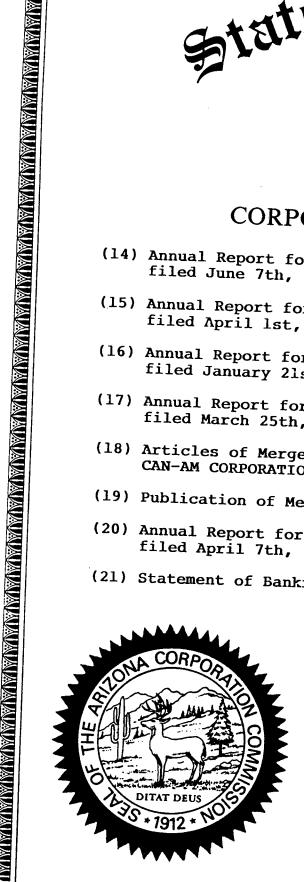
Ву

THE THE THE TRANSPORT OF THE TRANSPORT O

OFFICE OF THE

CORPORATION COMMISSION

- (14) Annual Report for year ending September 30th, 1983 filed June 7th, 1984.
- (15) Annual Report for year ending September 30th, 1984 filed April 1st, 1985.
- (16) Annual Report for year ending September 30th, 1985 filed January 21st, 1986.
- (17) Annual Report for year ending September 30th, 1986 filed March 25th, 1987.
- (18) Articles of Merger of THERMA CAL CORPORATION into CAN-AM CORPORATION effective November 9th, 1987.
- (19) Publication of Merger filed December 28th, 1987.
- (20) Annual Report for year ending September 30th, 1987 filed April 7th, 1988.
- (21) Statement of Bankruptcy filed May 9th, 1988.



THE THE PARTY OF T

Į,

IN WITNESS WHEREOF, I have hereunto set my hand and affixed the official seal of the Arizona Corporation Commission. Done at Phoenix, the Capital, this 21st day ofAugust
19_91, A.D.
Executive Secretary
Y AAAAAAAAAAAAAAAAAAAAAAAAAAAAAAAAAAAA

state of Arizon

OFFICE OF THE

CORPORATION COMMISSION

- (22) Articles of Amendment to the Articles of Incorporation for CAN-AM CORPORATION filed July 22nd, 1988.
- (23) Publication of Amendment filed September 22nd, 1988.
- (24) Articles of Amendment to the Articles of Incorporation for CAN-AM CORPORATION filed September 29th, 1988.
- (25) Articles of Merger of CHEMSTAR, INC. merging into CAN-AM CORPORATION. CAN-AM CORPORATION changed name to CHEMSTAR, INC. effective October 21st, 1988.
- (26) Publication of Amendment/Merger filed December 2nd, 1988.
- (27) Publication of Amendment filed December 9th, 1988.
- (28) Annual Report for year ending September 30th, 1988 filed February 15th, 1989.
- (29) Statement of Shares SEC 10-067 filed September 29th, 1989.



. Y IMMINIMANIMANANA AMARAMANA

IN WITNESS WHEREOF, I have hereunto set my hand and affixed the official seal of the Arizona Corporation Commission. Done at Phoenix, the Capital, this


21st day of August

19 91

James Matter

Executive Secretary

ВУ



OFFICE OF THE

CORPORATION COMMISSION

- (30) Annual Report for year ending September 30th, 1989 filed January 12th, 1990.
- (31) Annual Report for year ending December 31st, 1989 filed April 4th, 1990.
- (32) Articles of Amendment to Articles of Incorporation for CHEMSTAR, INC. changing its name to CHEMSTAR LIME COMPANY filed October 22nd, 1990.
- (33) Publication of Amendment filed December 6th, 1990.
- (34) Annual Report for year ending December 31st, 1990 filed April 17th, 1991.



IN WITNESS WHEREOF, I have hereunto set my hand and affixed the official seal of the Arizona Corporation Commission. Done at Phoenix, the Capital, this 21st day of August

19<u>91</u>, A.D.

Executive Secretary

By A/A

51 1995 9911

ARTICLES OF AMENDMENT OF ARTICLES OF INCORPORATION OF CHEMSTAR, INC.

AZ SORP COMMISSION FOR THE STATE OF AZ. FILED

Oct 22 10 49 M 3

TATE AFFING 1240-20
TERM
DATE 100277-0

To the Arizona Corporation Commission State of Arizona

Pursuant to the provisions of the General Corporation Law of the State of Arizona, the domestic corporation hereinafter named does hereby adopt the following articles of amendment:

- 1. The name of the corporation is Chemstar, Inc.
- 2. The amendments of the Articles of Incorporation of the corporation which have been adopted are as follows: Article one of the Articles of Incorporation, relating to the name of the corporation, the purposes of the corporation, and the authorized shares of the corporation, are hereby amended so as to read as follows:

"ONE: The name of this corporation is as follows: Chemstar Lime Company."

- 3. The shareholders entitled to vote of the corporation adopted the aforesaid amendments on August 1, 1990.
- 4. The number of shares which were outstanding at the time of the adoption of the aforesaid amendment is 600 common shares and 200 preferred shares, all of which are entitled to vote.
- 5. The number of the outstanding shares which were voted for the aforesaid amendments is 600 common shares and 200 preferred shares.


Executed on October 18, 1990.

CHEMSTAR, INC.

By: / / ///

By: The Assistant Segretar

DOC21 D4 \D1\USR\LISA\CHEMSTAR



OFFICE OF THE

CORPORATION COMMISSION

To all to Whom these Presents shall Come, Greeting:

I, the Executive Secretary of the Arizona Corporation Commission, DO HEREBY CERTIFY that

CHEMSTAR LIME COMPANY

a Domestic Corporation organized under the laws of the State of Arizona, did incorporate on April 7th, 1975

I FURTHER CERTIFY that this corporation has filed all affidavits and annual reports and paid all annual filing fees required to date and, therefore, is in good standing in this state.



IN WITNESS WHEREOF, I have hereunto set my hand and affixed the official seal of the Arizona Corporation Commission. Done at Phoenix, the Capital, this

13th day of August 1991

Executive Secretary

INC: 0048 Rev. 1/85

ARTICLES OF INCORPORATION

OF

CANAM LIME, INC.

KNOW ALL MEN BY THESE PRESENTS:

That we, whose hands are hereunto affixed, desiring to form a corporation under the laws of the State of Arizona, do hereby associate ourselves together for that purpose and adopt the following Articles of Incorporation:

ARTICLE I

The name of the corporation shall be CANAM LIME, INC.

ARTICLE II

The principal place of business of the corporation shall be Paul Spur, Arizona, P. O. Drawer T, Douglas, Arizona 85607, with branch offices at such other places, either within or without the State of Arizona, as may be established by the Board of Directors.

ARTICLE III

The names of the incorporators of this corporation are as follows:

DONALD R. HEAD

P. O. Box 591

Prescott, Arizona 86301

ALICE M. MAXELL

P. O. Box 591

Prescott, Arizona 86301

ARTICLE IV

The time of commencement of this corporation shall be when the Articles of Incorporation have been filed in the office of the Corporation Commission of the State of Arizona and a certified copy thereof recorded in the office of the Recorder of Cochise County, Arizona; and its termination shall be twenty-five (25) years thereafter, with the privilege of renewal as provided by law.

ARTICLE V

The general nature of the business proposed to be transacted by the corporation at any place within the United States of America is as follows:

To invest in, develop, manufacture, purchase, mine and sell property of all kinds and character, and to conduct any and all activities to the same extent as a natural person.

Arizona and to carry on any other lawful business whatsoever, and to do all and everything necessary and advantageous in connection with and for the accomplishment of the foregoing or which is calculated, directly or indirectly, to promote the business of the corporation, and to do any or all of the things hereinbefore set forth to the same extent as natural persons could do, all upon such terms and conditions as the Board of Directors may determine.

In furtherance of the preservation and acquisition of capital assets, and in conducting its ordinary business, the corporation shall have the following powers:

To take, acquire, make contracts, buy, hold, own, maintain, work, develop, sell, convey, pledge, lease, bond, locate, rent, mortgage, exchange, improve, insure and otherwise deal in and dispose of improved and unimproved real and

personal property; to buy and sell commercial paper and other evidences of indebtedness; to loan, invest and borrow money; to issue shares of stock, debentures, bonds, notes, conditional sales contracts and other obligations and evidences of indebtedness and secure the same by real or chattel mortgages or otherwise or upon such other security or terms as may be arranged; to own, handle, control, issue, cancel, retire and reissue shares of its own capital stock; to own, hold, buy, handle, control, vote, sell, guarantee, deliver and otherwise deal in stocks, bonds, debentures and securities of any other corporation or person.

The foregoing paragraphs shall be construed as the objects, purposes and powers of this corporation, and it is expressly intended that said objects, purposes and powers shall not be limited or restricted by reference to or inference from the terms of any other clause, term or paragraph herein contained.

ARTICLE VI

The highest amount of indebtedness or liability to which this corporation may at any time subject itself is the sum of SIX MILLION SIX HUNDRED THOUSAND DOLLARS (\$6,600,000.00).

DONALD R. HEAD of Prescott, Arizona, who has been a bona fide resident of the State of Arizona for at least three (3) years, is hereby appointed the lawful agent of this corporation, to accept and acknowledge service and upon whom

may be served all necessary process or processes in any action, suit or proceedings that may be brought against this corporation in any of the courts of the State of Arizona and for all purposes required by law. The Board of Directors of this corporation may revoke this appointment of agent at any time and shall have the power to fill any vacancy in such position.

ARTICLE VIII

The affairs of this corporation shall be conducted by a Board of Directors of not less than two (2) nor more than twenty-three (23) directors, who need not be stockholders; the directors shall be elected at the annual meeting of stockholders and shall hold office until the next annual meeting of stockholders and until their successors shall have been elected and qualified.

The annual meeting of the stockholders of the corporation shall be held on the 1st Monday of November of each year, beginning with the year 1976, unless said day falls on a legal holiday; in that event, the meeting shall be held on the following day. Special meetings may be held at such time and place and in such manner as may be prescribed by the by-laws of the corporation.

The officers of the corporation shall consist of a President, Vice President, Secretary and Treasurer, and such other officers as the Board of Directors may from time to time elect. Any offices may be consolidated and held by one person. The officers shall be elected by the Board of Directors at the first meeting of stockholders and said officers shall hold office for one (1) year and until their successors shall have been elected and qualified. The first officers of the corporation

shall be elected by the Board of Directors at its first meeting after their election; the Board of Directors shall have the power to adopt by-laws and to change or amend the same as may be expedient. Any and all vacancies that may occur in the Board of Directors or in any office may be filled by the remaining directors, and the person so chosen to fill a vacancy shall serve during the unexpired term of his predecessor and until his successor shall be elected and qualified.

ARTICLE IX

The capital of this corporation shall be Ten Million Dollars (\$10,000,000.00), divided into ten million shares of common stock at a par value of One Dollar (\$1.00) per share, which stock shall be paid for at such time and in such manner as the Board of Directors of this corporation may designate.

All or any portion of the stock may be issued in payment for real or personal property, services or any other right or thing of value for the uses and purposes of the corporation and when so issued shall become and be fully paid, the same as though paid for in cash at par; and the directors shall be the sole judges of the value of any property, right or thing acquired in exchange for stock.

No shares of stock shall be issued until fully paid for and shall thereafter be nonassessable.

ARTICLE X

Until the first annual meeting of stockholders and until their successors shall have been elected and qualified,

the following named individuals shall be directors:

DONALD R. HEAD SHERWOOD B. OWENS WILLIAM J. WORRALL LAWRENCE PAGE

The directors shall have the power to adopt, amend and rescind by-laws, to fill vacancies occurring in the Board from any cause, and to appoint from their own number an executive committee and vest said committee with all powers as allowed to be granted to said committee by law, as provided for by these Articles.

ARTICLE XI

The personal property of the stockholders, directors and officers of this corporation shall be forever exempt from its debts and obligations.

IN WITNESS WHEREOF said incorporators have hereunto set their hands as of this 3d day of March, 1975.

DONALD R. HEAD

ALICE M. MAXELL

STATE OF ARIZONA) ss:
County of Yavapai)

On this, the 31 day of //acc., 1975, before me, the undersigned Notary Public, personally appeared DONALD R. HEAD and ALICE M. MAXELL, known to me (or satisfactorily proven) to be the persons whose names are subscribed to the within instrument, and acknowledged to me that they executed the same for the purposes therein contained.

IN WITNESS WHEREOF, I hereunto set my hand and

official seal.

Notary Public

My Commission Expires:

- min/4,1877

ARIZE OF TOTAL COMMISSION

APR 7 1975

Address FO Box 591 56 30/

Place of Property

Place on Denjery

R 28634

Eachere Causty Turces Rate 10/3,

Muled of 1/15 and the word with a will ..

ARTICLES OF AMENDMENT TO ARTICLES OF INCORPORATION OF CAN-AM CORPORATION FILED STATE OF A TIES.

FILED STATE OF A TIES.

See 79 U 11 PR 100 2

Ser 23 4 11 M 10 A

Pursuant to the provisions of Section 10-061 of the Arizona
General Corporation Laws (Articles of Amendment), Can-Am /00277
Corporation, an Arizona corporation, adopts the following
Articles of Amendment to its Articles of Incorporation.

ARTICLE ONE

The name of the corporation is Can-Am Corporation.

ARTICLE TWO

The following Amendments to the Articles of Incorporation of Can-Am Corporation were approved by the Shareholders of the Corporation on September 22 , 1988. The number of shares outstanding is as follows:

1,202,970 Class A Voting Common Shares
300,000 Class B Nonvoting Common Shares.

The number of shares voting for these Amendments is 1,202,970
Class A Voting Common Shares.

ARTICLE THREE

Article IX is hereby amended to read as follow:

The Corporation shall have the authority to issue two classes of shares, to be designated respectively as "Common Shares" and "Preferred Shares." The total number of shares which the Corporation is authorized to issue is 1,000 shares. The number of Common Shares authorized is 800 shares, and the par value of each such share is \$1.00. The number of Preferred Shares authorized is 200 shares, and the par value of each such share is \$1.00.

Chemstar, Inc., holder of all issued and outstanding stock of the Corporation as of the date of these Articles, shall surrender to the Corporation all certificates representing stock of the Corporation being 1,202,970 Class A Voting Common shares and 300,000 Class B Nonvoting Common shares, and such shares shall be cancelled on the books of the Corporation. The Common Shares of the Corporation shall no longer be divided into Class A and Class B, and shall have full voting rights. The Corporation shall then reissue to Chemstar, Inc., a certificate representing the following shares:

600 Common Shares

Unless and until otherwise fixed by the Board of Directors of the Corporation, the preferences, privileges, restrictions, and rights granted to or imposed on the Preferred Shares or on the holders thereof are as follows:

A. Dividend Rights. The holders of Preferred Shares shall be entitled to receive an annual cumulative dividend in an amount equal to the Base Rate of CitiBank, N.A. (New York) multiplied by the Redemption Price (as that term is defined in these Articles) which dividend shall accrue but not be paid or cancelled until redemption or conversion of the Preferred Shares as provided in these Articles. The dividends shall accrue and be cumulative from the date of issuance until the date of payment or cancellation.

Each Preferred Share shall rank on a parity with each other Preferred Share at the rates fixed by these Articles or hereafter by the Board of Directors and no dividends shall be declared or paid on the Preferred Shares unless at the same time a dividend shall be paid on all Preferred Shares then outstanding. Any accumulation of dividends on Preferred Shares shall not bear interest. Amounts calculated in relation to the Base Rate of Citibank, N.A. shall be computed on a daily basis and interest or dividends so calculated shall not be compounded.

After payment or provision for payment of dividends on the Preferred Shares, as provided in these Articles, has been made, dividends may be declared and paid on the outstanding Common Shares, and Common Shares may be purchased or acquired out of any assets of the Corporation at the time, provided any such purchase is allowed by law.

B. Redemption. On Decumber 3, 1991, all of the Preferred Shares, at the option of Chemical Lime Company, a Nevada corporation ("CLC"), shall be redeemed by the

422324 0027

Corporation for the sum of Five Million Dollars (\$5,000,000.00) (the "Redemption Price"), plus accumulated unpaid dividends which have accrued. If CLC fails to exercise such option, all of the Preferred Shares shall be converted into Common Shares of the Corporation as provided in these Articles.

Notice of Redemption. CLC shall give notice of the exercise of its option to have the Corporation redeem the Preferred Shares by mailing a notice of election of redemption, postage prepaid, to the principal place of business of the Corporation, not later than forty-five (45) days before the date fixed for redemption by these Articles.

Surrender of Certificates. In the event the Preferred Shares of the Corporation are redeemed, CLC as holder of Preferred Shares shall surrender its Preferred Share Certificates at the place where the principal office of the Corporation is located on the date fixed for redemption. CLC shall thereupon be entitled to receive payment of the Redemption Price plus accumulated unpaid dividends which have accrued. Dividends on shares redeemed shall cease to accrue thereafter and all rights of the Preferred Shares shall cease, except only the right of CLC to receive payment, as provided in these Articles (without interest), for its Preferred Shares on surrender of its Preferred Share Certificates.

C. Conversion Rights. If the Preferred Shares of the Corporation are not redeemed, as provided in these Articles, all Preferred Shares shall be converted into Common Shares of the Corporation at December 3, 1991. The conversion of all Preferred Shares collectively shall be made in exchange for the issuance of twenty-five percent (25%) of the outstanding Common Shares of the Corporation (after giving effect to the conversion and issuance of the Common Shares in exchange for all of the Preferred Shares). The conversion shall result in cancellation of all obligations of the Corporation for accumulated unpaid dividends on the Preferred Shares which have accrued.

Surrender and Issuance of Shares on Conversion. On December 3, 1991, CLC as owner of the Preferred Shares shall surrender its Preferred Share Certificates at the place where the principal office of the corporation is located on the date fixed for conversion in exchange for issuance by the Corporation of its Common Shares representing twenty-five percent (25%) of the outstanding Common Shares of the Corporation (after giving effect to the conversion and issuance of the Common Shares in exchange for the Preferred Shares).

- D. Voting Rights. Holders of Preferred Shares shall have voting rights. Each share of Preferred Stock shall be entitled to one vote.
- E. <u>Liquidation Rights</u>. On any voluntary or involuntary liquidation, dissolution or winding-up of the Corporation, the holders of Preferred Shares shall be entitled to receive from the assets of the Corporation payment of all accumulated and unpaid dividends which have accrued. Thereafter, Preferred Shares shall not be granted any preference in liquidation.

All shares of the Corporation shall be subject to the terms of any and all shareholder voting agreements or buysell agreements now in effect or adopted from time to time by the Corporation's Board of Directors and approved and signed by the Shareholders of the Corporation.

IN WITNESS WHEREOF, the undersigned officer of the Corporation has signed these Amendments to the Articles of Incorporation of Can-Am Corporation, this 23 of day of 1988.

CAN-AM CORPORATION

By: John Chawley, Presiden

ATTEST .

Joe Jayne, Assistant Secretary

COUNTY OF Mericoca

BEFORE ME, the undersigned authority, on this day personally appeared John Crawley, known to me to be the President of Can-Am Corporation, and acknowledged to me that he executed the foregoing Articles of Amendment to the Articles of Incorporation of Can-Am Corporation for and on behalf of the Corporation, in the capacity therein stated and as the act and deed of the Corporation.

GIVEN UNDER MY HAND AND SEAL OF OFFICE this 23rd day of

MY COMMISSION EXPIRES:

My Commission Expires July 26, 1992

NOTARY PUBLIC in and for The State of Arizona.

THE STATE OF TEXAS

S

COUNTY OF TARRANT

REFORE ME the undersioned

BEFORE ME, the undersigned authority, on this day personally appeared Joe Payne, known to me to be the Assistant Secretary of Can-Am Corporation, and acknowledged to me that he executed the foregoing Articles of Amendment to the Articles of Incorporation of Can-Am Corporation for and on behalf of the Corporation, in the capacity therein stated and as the act and deed of the Corporation.

GIVEN UNDER MY HAND AND SEAL OF OFFICE this ______ day of

MY COMMISSION EXPIRES:

4450

NOTARY PUBLIC in and for The State of Texas.

AZ. CORP COMMISSION FOR THE STATE OF AZ.

ARTICLES OF AMENDMENT TO THE ARTICLES OF INCORPORATION OF

CAN-AM CORPORATION

Pursuant to the provisions of Section 10-061 of the Arizona Revised Statutes, the undersigned corporation submits these Articles of Amendment to its Articles of Incorporation as previously amended:

FIRST: The name of the corporation is Can-Am Corporation.

SECOND: The document attached hereto as Exhibit "A" sets forth the amendments to the Articles of Incorporation which were adopted by the Shareholders of the corporation on November 18, 1981, in the manner prescribed by law.

THIRD: The shares of capital stock of the corporation outstanding at the time of such adoption were 200,000 shares, and the shares entitled to vote thereon totaled 200,000.

FOURTH: The designation and number of outstanding shares of each class or series entitled to vote thereon as a class or series were as follows:

CLASS SERIES NUMBER OF SHARES
Common N/A 200,000

FIFTH:

The number of shares of each class or series entitled to vote thereon as a class or series voted for or against such amendment, respectively, was:

CLASS OR SERIES

NO. SHARES FOR

NO. SHARES AGAINST

Common

200,000

0

DATED:

November 18

, 1981.

CAN-AM CORPORATION, an Arizona corporation

By

By 9/6)/6,000

ACKNOWLEDGEMENT

STATE OF ARIZONA) ss

COUNTY OF PIMA

The foregoing instrument was acknowledged before me this / Sta day of Dovember, 1981, by ROBERT A.

BARBERO, as President, and HAROLD C. HANSEN, as Secretary, of CAN-AM CORPORATION, an Arizona corporation, on behalf of the corporation.

Notary Public

My Commission Expires:

72 Jack 10, 1982

EXHIBIT "A"

1. ARTICLE IV is amended to read as follows:

"The time of commencement of this corporation shall be when the Articles of Incorporation have been filed in the office of the Arizona Corporation Commission, and the corporation's existence shall be perpetual."

2. ARTICLE VI is amended to read as follows:

"There shall be no limitation on the amount of indebtedness to which the corporation may at any time subject itself, except as may be provided by Arizona law."

3. The following sentence is added to the second paragraph of ARTICLE VIII:

"The date for holding the annual meeting of stockholders may be changed at any time by amendment of the Bylaws or by resolution of the stockholders."

4. The following clause is added to the second sentence in the third paragraph of ARTICLE VIII:

". . . except the offices of President and Secretary."

1 3 3 0 0 4 3 6 4 5

ARTICLES OF AMENDMENT
TO
ARTICLES OF INCORPORATION
OF
CAN-AM CORPORATION

JUL 21 3 22 PK 'SJ

Pursuant to the provisions of Section 10-065 of the Arizona General Corporation Law (Amendment of Articles of Incorporation in Reorganization Proceedings), Can-Am Corporation, an Arizona corporation, adopts the following Articles of Amendment to its Articles of Incorporation.

ARTICLE ONE

The name of the corporation is Can-Am Corporation.

ARTICLE TWO

These Articles of Amendment to the Articles of Incorporation of Can: Am Corporation have been approved by order of the United States Bankruptcy Court for the District of Arizona, confirming the Plan of Reorganization of Can-Am Corporation in Case No. B-87-02815-SV-LO, under Chapter 11 of the United States Bankruptcy Code. Said Court has jurisdiction of the Chapter 11 proceeding of Can-Am Corporation pursuant to 11 U.S.C. \$\$ 11.01 et seq., and 28 U.S.C. \$\$ 1334 and 157. Said order was signed and entered on June 27, 1988, and shall become effective on July 27, 1988.

ARTICLE THREE

The following amendments to the Articles of Incorporation were approved by the United States Bankruptcy Court for the District of Arizona:

Article IX is hereby amended to read as follow:

The Corporation shall have the authority to issue two classes of shares, to be designated respectively as "Class A Voting Common" and "Class B Nonvoting Common." The total number of shares which the Corporation is authorized to issue is 10,300,000 shares. The number of Class A Voting Common shares authorized is 10,000,000 shares, and the par value of each such share is \$1.00. The number of Class B Nonvoting Common shares authorized is 300,000 shares, having no par value.

Class A Voting Common shares shall be fully transferable, and the holders of such shares shall have the exclusive voting rights and powers, including the exclusive right to notice of shareholders' meetings.

Class B Nonvoting Common shares shall be fully transferable, and the holders of such shares shall have no voting rights.

100004 30494

There are currently issued and outstanding 602,970 shares of common stock of Can-Am Corporation. Such shares shall be reclassified as Class A Voting Common stock.

The Corporation shall not issue any fractional shares.

The Corporation shall not issue any additional shares of non-voting securities.

Article X is hereby amended to read as follows:

The initial Board of Directors of Can-Am Corporation, as reorganized pursuant to Chapter 11 of the United States Bankruptcy Code, shall consist of the following named individuals, who shall serve in such capacity until the next annual meeting of shareholders or until their successors are duly elected and qualified in accordance with the provisions governing election of directors contained in the Articles of Incorporation and Bylaws of the Corporation:

NAME	Vinnkråa	
D. Chambers	P. O. Box 121874 Fort Worth, Texas	76121-1
. Diverse threshold	21 Augus Bogier	

874

Jean-Pierre Berghmans 21 Avenue Rogier B-4000, Liege LE Belgium

.....

Tom

The Board of Directors shall have all of the powers granted by the Arizona General Corporation Law.

APTICLE FOUR

These amendments change the amount of stated capital of Can-Am Corporation. The amount of stated capital as changed by the amendments and the manner in which it is changed are as follows: There are currently issued and outstanding 602,970 shares of Class A Voting Common stock having a par value of \$1.00 each. Upon the filing of these Ameniments to the Articles of Incorporation of Can-Am Corporation, the Corporation shall issue an additional 600,000 shares of Class A Voting Common stock, as provided in the Corporation's Plan of Reorganization. The stated capital of the Corporation will then be \$1,202,970.00.

ARTICLE FIVE

These amendments to the Articles of Incorporation of Can-Am Corporation, as approved by the United States Bankruptcy Court for the District of Arizona, adopted pursuant to the Plan of Reorganization of Can-Am Corporation, shall have the same effect

as if the amendments had been adopted by unanimous action of the shareholders and directors of the Corporation.

IN WITNESS WHEREOF, the undersigned officer of the Corporation has signed these amendments to the Articles of Incorporation of Can-Am Corporation pursuant to the Order Confirming Debtor's Plan of Reorganization (Amended), this 21st day of July, 1988.

CAN-AM CORPORATION

Tom D. Chambers, Chief Executive

THE STATE OF TEXAS

.

COUNTY OF TARRANT

BEFORE ME, the undersigned authority, on this day personally appeared Tom D. Chambers, known to me to the the Chief Executive Officer of Can-Am Corporation, and acknowledged to me that he executed the foregoing Articles of Amendment to the Articles of Incorporation of Can-Am Corporation for and on behalf of the Corporation, in the capacity therein stated and as the act and deed of the Corporation.

MY COMMISSION EXPINES:

NOTARY PUBLIC in and for the State of Toxas.

RECEIVED

CERTIFICATE OF AMENDMENT OF ARTICLES OF INCORPORATION

CANAM LIME, INC.

1975 HAY 19 PH II: 29 Klizbier -

MICRO FILM ROLL HACCOPULATED DIVISION

#165

KNOW ALL MEN BY THESE PRESENTS:

That at a special meeting of the Board of Directors of CANAM LIME, INC., an Arizona corporation, at Tucson, Arizona, on the 9th day of May, 1975, at the hour of 10:00 o'clock A.M., and at which meeting all of the members of the Board of Directors were present, Article I of the Articles of Incorporation of said corporation was amended to read as follows:

> "ARTICLE I: The name of the corporation shall be 'CAN-AM CORPORATION'".

IN WITNESS WHEREOF, the proper officers of Canam Lime,

Inc. have hereunto set their hands this 19th day of May, 1975

CANAM LIME, INC., an A Thinks corporation

ATTEST:

Janua M. Wester Resogn

KCO Ing Secretary

)

STATE OF ARIZONA

County of Yavapai

On this, the 19th day of May, 1975, before me, the undersigned Notary Public, personally appeared DONALD R. HEAD and JEANNE M. WERTENBERGER, who acknowledged themselves to be the President and Acting Secretary, respectively, of CANAM LIME, INC., an Arizona corporation, and that they, being authorized so to do, executed the foregoing instrument for and on behalf of said corporation for the purposes therein contained.

IN WITNESS WHEREOF, I hereunto set my hand and official

seal.

Notary Public

My Commission Expires:

Terre change *I.*: MOISSIMMOS !" JAN 9 1976 11:30 Q. M. . . request of De Concerne R. 32343 Chicheles.

Form 1370-41 (March 1984)

UNITED STATES DEPARTMENT OF THE INTERIOR BUREAU OF LAND MANAGEMENT

RECEIPT AND ACCOUNTING ADVICE

NO 1901228

WG/AZ

06/23/93

Subject:

NAME Chy AMENDMENTS (21)

2 2 12

105.00

Applicant:

CHEMSTAR LIME CO 2800 N 44TH ST STE 400 PHOENIX AZ 85008

SAME CK # 96369 Remitter: 817-732-8164

Assignor:

LEASE MANAC	EMENT DATA	DNEW	DUF	PDAT	E []PAY	MENT						
ORIGINAL	SERIAL NO.	ASG.	TYPI		ST.	CT			FUND SYME	BOL		ACRES/UNITS	RATE
AMC 302	833, ET AL												
											100		S 1000000000000000000000000000000000000
AMOUNT	ANV. DATE	EXP. I	DATE	BII	L CYC.	S/C	DIST	RICT	NEXT BIL	L MISC. I	ATA	U of M	ACTUAL UNITS
						B/ C	DIGI	TOTAL STATE OF THE PARTY OF THE	NEXT BIE	B MISC. I	MIN	O OI WI	ACTUAL UNITS
	7 1			1 -4		100							
A													100000
ACCIONMENT	T CEPPIAL NO	100	mura		Om	CTDV					11/2		
ASSIGNMEN	r SERIAL NO.	ASG.	TYP	E	ST.	СТҮ			FUND SYMB	OL	1	ACRES/UNITS	RATE
		The said											
											in state		
													A SHOULD BE AND A SHOULD BE A
AMOUNT	ANV. DATE	EXP.	DATE	BIL	L CYC.	S/C	DIST	RICT	NEXT BILI	MISC. I	ATA	U of M	ACTUAL UNITS
			2.1										
		2											
	APPLY RE	EMITTAN	CE										
ACTION	FUNDSYMI			Y.	Al	MOUN	Г	Remark	s:				
FILINGERE				Maria .									
FILINGFEE													
RENTAL													
UNEARNED													
REFUND						6							
TOTAL													
AMOUNT DUE								BY:				L	PATE:
Lease in Esc	erow?								EOD	BARAC EL	OE O	NIT W	
KGS?		Of Intere	est?				-	BILLEE		MMS U	SE U	FOREST RE	FUGE
Auto Escala		Operatin	g Rights	?					NUMBER		-	10,120, 100	
Auto Renew	?	Operator						ocs s	SECTION				
		Bond Fil	ed?					COD	E				

Form 1370-41 (March 1984)

UNITED STATES PEPARTMENT OF THE INTERIOR BUREAU OF LAND MANAGEMENT

295242 DR

RECEIPT AND ACCOUNTING ADVICE

NO. 1573554 oa

Subject:

MINING CLAIMS (4) (additional fee) BAF/AZ MAY 22 89 0 39 12

Applicant:

CHEMSTAR, INC. P. O. DRAWER T DOUGLAS, AZ 85608

Remitter:

CAN-AM CORP. - #1381 SAME ADDRESS

Assignor: LEASE MANAGEMENT DATA **□**PAYMENT DNEW **□**UPDATE ORIGINAL SERIAL NO. ASG. TYPE CTY. FUND SYMBOL ACRES/UNITS RATE AMOUNT ANV. DATE EXP. DATE BILL CYC. S/C DISTRICT NEXT BILL MISC. DATA U of M **ACTUAL UNITS** CTY. FUND SYMBOL ASSIGNMENT SERIAL NO. ASG. TYPE ST. ACRES/UNITS RATE AMOUNT ANV. DATE EXP. DATE BILL CYC. S/C DISTRICT NEXT BILL MISC. DATA U of M **ACTUAL UNITS** APPLY REMITTANCE Remarks: **ACTION FUND SYMBOL** CTY. AMOUNT FILING FEE RENTAL UNEARNED REFUND TOTAL AMOUNT DUE DATE: BY: Lease in Escrow? FOR MMS USE ONLY BILLEE FOREST REFUGE Of Interest? Auto Escalates? NUMBER Operating Rights? Auto Renew? Operator OCS SECTION Bond Filed? CODE



CHEMSTAR, Inc.
P. O. Drawer T
Douglas, AZ 85608
602-364-2429 Telecopier 602-364-2706

May 19, 1989

Bureau of Land Management Arizona State Office 3707 N. 7th Street Phoenix, Az. 85011

Subject: (922-SR) A MC295242 89-R-39

Enclosed you will find check in the amount of \$40.00 which we neglected to enclose with our Notices of location for the mining claims shown below.

<u>Serial Number</u>	<u>Claim Name</u>
A MC 295242	HS No. 5
A MC 295243	HS No. 6
A MC 295244	HS No. 7
A MC 295245	HS No. 8

Sincerely,

for

Mike Eliasen Plant Manger

CERTIFIED MAIL - Retrun Receipt Requested

RECEIVED B.L.M. AZ STATE OFFICE

MAY 221989

7:45 A.M. PHOENIX, ARIZONA



CAN-AM CORPORATION
DOUGLAS, ARIZONA

DATE	DESCRIPTION	AMOUNT
RECEIVED	Recording Fees for: Claim Name: HS No. 5 HS No. 6 HS No. 7 HS No. 8 @ 10.00 each	40.00
B.L.M. AZ STATE OFF MAY 2 2 1989		
7:45 A.M. PHOENIX, ARIZON	Α	

DETACH AND RETAIN THIS STATEMENT THE ATTACHED CHECK IS IN PAYMENT OF ITEMS DESCRIBED ABOVE

1111 275242 1 422-3R	J 37-K-375/15/8
SENDER: Complete items 1 and 2 when additional 3 and 4. Put your address in the "RETURN TO" Space on the rever card from being returned to you. The return receipt fee will p to and the date of delivery. For additional fees the following for fees and check box(es) for additional service(s) request 1. Show to whom delivered, date, and addressee's ad (Extra charge)	se side. Failure to do this will preve sound the name of the person delivered services are available. Consult postmaster led.
3. Article Addressed to:	4. Article Number
Chemstar, Inc. P.O. Drawer T Douglas, AZ 85608	Type of Service: Registered Insured Certified COD Express Mail Return Receipt for Merchandise Always obtain signature of addressee or agent and DATE DELIVERED.
5. Signature — Address	8. Addressee's Address (ONLY if
x O	requested and fee paid)
6. Signature – Agent	
7. Date of Delivery 89	

PS Form 3811, Mar. 1988 * U.S.G.P.O. 1988-212-865 DOMESTIC RETURN RECEIPT

U STATES POSTAL SERVICE

OFFICIAL BUSINESS

SENDER INSTRUCTIONS

Print your name, address and ZIP Code in the space below.

- Complete items 1, 2, 3, and 4 on the reverse.
- Attach to front of article if space permits, otherwise affix to back of article.
- Endorse article "Return Receipt Requested" adjacent to number.





PENALTY FOR PRIVATE USE, \$300

RETURN

TO

Print Sender's name, address, and ZIP Code in the space below.

Bureau of Land Managament

Arizona State Office
P. O. Box 16563

Pheenix, Arizona 85011



CHEMSTAR, Inc.
P. O. Drawer T
Douglas, AZ 85608
602-364-2429 Telecopier 602-364-2706

CERTIFIED MAIL

May 8, 1989

United States Department of Interior Bureau of Land Managment P. O. Box 16563 3707 N. 7th Street Phoenix, Az. 85701

Enclosed, please find copies of the Placer Claims for the following new claims:

HS # 5

HS # 6

HS # 7

HS # 8

Also enclosed the map showing the location of each of the above.

Thank you,

Michael Eliasen

M. Elwan

Plant Manager

ME:ko

5 enc.

RECEIVED

B.L.M. AZ STATE OFFICE

MAY 111989

7:45 A.M. PHOENIX, ARIZONA



NOTICE!!

These documents have been scanned!

Do not place un-scanned documents beneath this notice!

Do not remove this notice from this file!

GPO Jacket No. 560-102
Print Order 61540
Rise Business Services, LLC
Job=AZ15 8/2/2019



Box Number= AZ15196



Claim Begin-End: AMC295242-AMC295245

6 Location Notices-Amendments and Supporting Documents

E

Notice of Mining Coration Placer Claim

RECEIVED

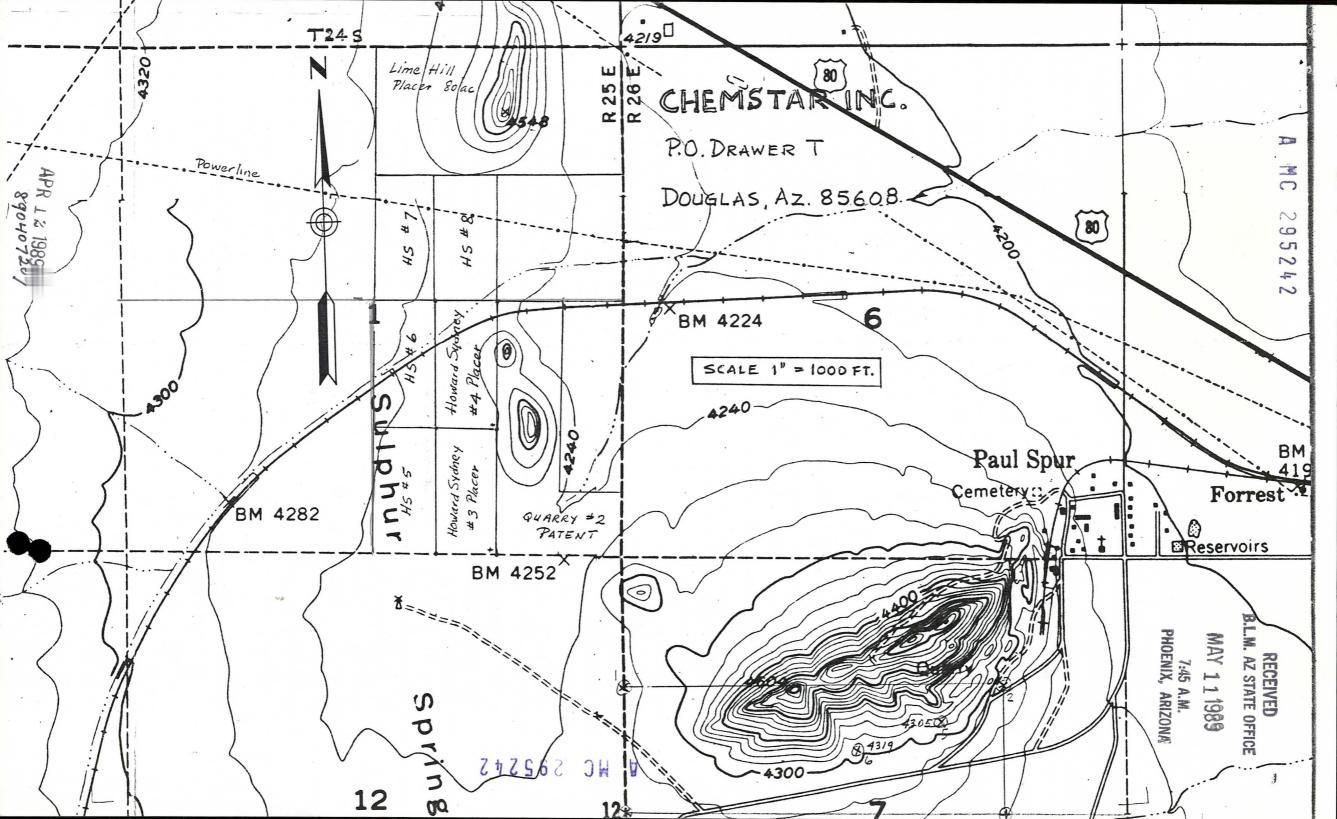
B.L.M. AZ STATE OFFICE

MAY 1 1 1989

TO ALL WHOM IT MAY CONCERN:

This Placer Mining Claim, the name of which is the HS # 5 7:45 A.M. PHOENIX, ARIZONAL

upon and located for the	purpose of exploration and purc	hase by	
	, INC. , a US Corporation of		
	· · · · · · · · · · · · · · · · · · ·		
2800 NOr	th 44th Street, Suite 400,	rnoen1x, AZ 85008	
(Locator must insert either "a citizen	en of the United States" or "who has declared h		
the undersigned, on the	21st day of	March , 1	19 89 2
I claim	20acres thereof, and l	nave marked the same on the gr	ound as
follows: Beginning at the	e SE corner of this claim,		
	SW14 SE14 Section 1, T 24 seyed land, make the starting point a corner of a	S, R 25 E of G&SRB&M	
Post			
	(post, stone or other i		
	660 feet to a		
	, thence		eet to a
Post at the NW cor	rner , thence	660 fe	eet to a
Post at the NE cor	rner thence	1320	
Mining District, in the Cou	unty of <u>Cochise</u>	, in the State of A	Arizona,
about one and a ha	alf miles in a we	sterlydirection	on from
	alf miles in a we Division Lime Plant.		
All done under the United States [30 U.S.C.A.	Division Lime Plant. provisions of Chapter Six of Titl . §21 et. seq.] and the laws of th	e XXXII, of the Revised Statute e State of Arizona.	es of the
All done under the United States [30 U.S.C.A.	Division Lime Plant. provisions of Chapter Six of Titl . §21 et. seq.] and the laws of th	e XXXII, of the Revised Statute e State of Arizona.	es of the
All done under the United States [30 U.S.C.A.	Division Lime Plant. provisions of Chapter Six of Titl	e XXXII, of the Revised Statute e State of Arizona.	es of the
All done under the United States [30 U.S.C.A. Dated and posted on Muchuel El	provisions of Chapter Six of Titl. \$21 et. seq.] and the laws of the ground this 21st day of Plant.	e XXXII, of the Revised Statute e State of Arizona. March , 1	es of the
All done under the United States [30 U.S.C.A. Dated and posted on Mchuel Elements of Survey by rectilinear subditate of Arizona, I had been as a	provisions of Chapter Six of Titl. \$21 et. seq.] and the laws of the ground this 21st day of Plant.	e XXXII, of the Revised Statute e State of Arizona. March , 1 MANAGER lands, the claim must conform nt was filed and recorded Fee No.:	es of the
All done under the United States [30 U.S.C.A. Dated and posted on Mchuel Elements of Survey by rectilinear subditate of Arizona, I had been as a	provisions of Chapter Six of Titl. §21 et. seq.] and the laws of the ground this 21st day of PC. If notice is for use upon surveyed livisions. hereby certify that the within instrume , 19	e XXXII, of the Revised Statute e State of Arizona. March , 1 MANAGER lands, the claim must conform nt was filed and recorded Fee No.:	to such
All done under the United States [30 U.S.C.A. Dated and posted on Mchuel Ele NOTE—This form of survey by rectilinear subditate of ARIZONA, anty of States	provisions of Chapter Six of Titl. §21 et. seq.] and the laws of the ground this 21st day of PC. If notice is for use upon surveyed livisions. Thereby certify that the within instrume 19— , at the request of 19— , at the request of 19— 10. 11. 12. 13. 14. 15. 16. 16. 17. 18. 19. 19. 19. 19. 10. 10. 10. 10	e XXXII, of the Revised Statute e State of Arizona. March , 1 MANAGER lands, the claim must conform ont was filed and recorded ree No.: —, atM. FEE # 890407204	to such
All done under the United States [30 U.S.C.A. Dated and posted on Mchuel Cl NOTE—This form of survey by rectilinear subditates with the state of the survey of the surve	provisions of Chapter Six of Titl. \$21 et. seq.] and the laws of the ground this	e XXXII, of the Revised Statute e State of Arizona. March , 1 MANAGER lands, the claim must conform the was filed and recorded Fee No.:	to such



Notice of Mining Cocation PLACER CLAIM

RECEIVED
B.L.M. AZ STATE OFFICE

TO ALL WHOM IT MAY CONCERN:

MAY 1 1 1989

This Placer Mining Claim, the	name of which is the	HS # 6	7:45 A.M. PHOENIX, ARIZON
PlacerMining Claim, situate on land valuable mineral deposit other than	s belonging to the Uni in veins or lodes of qu	ted Statesof America artz or other rock i	, and being a form of n place, was entered
upon and located for the purpose o	f exploration and pur	chase by	
CHEMSTAR, INC.	, a US Corporatio	n of	
2800 North 44tl	h Street, Suite 40		
(Locator must insert either "a citizen of the Unite the undersigned, on the 21 s	d States" or "who has declared		
7			
	acres thereof, and		
follows: Beginning at the SE co			
West Half NW4 SE4 Section (If the land be surveyed land, make	1, T 24 S, R 25 e the starting point a corner of a	E, G&SRB&M a rectilinear subdivision of suc	ch survey)
	3		
		•	
at a Post		monument) where t	
thence			
SW corner			
Post at the NW corner	, thence		660 feet to a
Post at the NE corner	, thence_		1320
feet to the place of beginning, contai	ning twenty	acres, all in the	Douglas
Mining District, in the County of	Cochise	, in t	the State of Arizona,
about one and a half miles			
the Douglas Division			
Che Doughus Division	Lime Trant.		
A71 1 1 1 1 1 1 1 1 1 1 1 1 1 1 1 1 1 1	4 Gl		
All done under the provisions United States [30 U.S.C.A. §21 et. se	of Chapter Six of Titeq.] and the laws of the	he State of Arizona.	vised Statutes of the
Dated and posted on the groun-	d this 21st day of	March	, 19_89
Michael Eliuse	PL	ANT MANAGE	2
NOTE—This form of notice is	for use upon surveyed	londs the slaim my	ast conform to such
survey by rectilinear subdivisions.	or use upon surveyed	lands, the claim int	ist comorm to such
TE OF ARIZONA, I hereby certif	fy that the within instrume	ent was fled and record	dod Foo No.
Docket No, Page, at the re			
rage, at the re	quest		RECORDS
en recorded mail to:		COCHISE	
	WAZONIAM.	04/12/89	
	11.00	UEST OF	
	CHEMSTAR	R INC RHODES-RECORD	ER
		9.00 PAGE	

Notice of Mining Cocation Placer claim

RECEIVED B.L.M. AZ STATE OFFICE

TO ALL WHOM IT MAY CONCERN:

MAY 1 1 1989

This Placer Mining Claim, the nam	e of which is the H	S # 7 PHOEN	45 A.M. IX, ARIZONA
Place Mining Claim, situate on lands bel	longing to the United Stateins or lodes of quartz or	esof America, and bei	ng a form of
upon and located for the purpose of exp	ploration and purchase by	I	
CHEMSTAR, INC., a	US Corporation of		
2800 North 44th St	reet, Suite 400, Pho	enix, Az 85008	
* * * * * * * * * * * * * * * * * * * *		, , , , , , , , , , , , , , , , , , , ,	
(Locator must insert either "a citizen of the United State			
the undersigned, on the 22nd	day of	March	, 19 89
Iclaim20	acres thereof, and have m	arked the same on th	ne ground as
follows: Beginning at the SE corner	of this claim, cover	ring the	
West half of SW4 NE4 Section	1, T 24 S, R 25 E,	G&SRB&M	
(If the land be surveyed land, make the st	tarting point a corner of a rectilinear	subdivision of such survey)	
at a Post (po	ost stone or other monum	ent) where this noti	ce is posted
	feet to a Post		ce is posted
	, thence		feet to a
Post at the NW corner	, thence	660	feet to a
Post at the NE corner	thence	1320	
feet to the place of beginning, containing	twenty acres, a	If in the boughts)
Mining District, in the County of	Cochise	, in the State	of Arizona
about one and a half miles	in a wester	lydir	rection from
the Douglas Division Lime Pla	nt.		
All			
All done under the provisions of (United States [30 U.S.C.A. §21 et. seq.] a	and the laws of the State	of Arizona.	atutes of the
Dated and posted on the ground this	s 22nd day of	March	1989
Michael Eliase	RAUT	MANIAGICA	,
The Country Country	. 271107	Monore	

NOTE—This form of notice is for usurvey by rectilinear subdivisions.	se upon surveyed lands, t	he claim must confo	orm to such
TE OF ARIZONA, I hereby certify tha			No.:
nty of	, 19, at	M.	
Docket No, Page, at the request	O BOFCO	FEE # 8904072	
		OFFICIAL RECON	
en recorded mail to:	1831 184	DATE HOU	R
	ncource	04/12/89 9 0F	1:
	REQUEST CHEMSTAR INC	Ur	5
	CHRISTINE RHOD		
	FEE: 9.00	PAGES :	1

Notice of Mining Location PLACER CLAIM

RECEIVED
B.L.M. AZ STATE OFFICE

MAY 1 1 1989

TO ALL WHOM IT MAY CONCERN:

			0	7:45	
ais Placer Mining Claim, the name of which	is the	HS #	8	PHOENIX,	ARIZONA
				y	2 21 525 6 1 61

CHEMSTAR, INC.,	a US Corporation o	f	
2800 North 44th S	treet, Suite 400,		
	, , , , , , , , , , , , , , , , , , , ,		
(Locator must insert either "a citizen of the United Sta			
the undersigned, on the 22nd	day of	March	, 19_89
I claim twenty	acres thereof, and hav	e marked the same on th	e ground a
follows: Beginning at the	SE corner of this	claim, covering the	
East half of SW4 NE4 Secti	on 1, T 24 S, R 25	E, G&SRB&M	
(If the land be surveyed land, make the	starting point a corner of a recti	linear subdivision of such survey)	
at a Post (p	ost, stone or other mor	nument) where this notice	ce is posted
thence 660	feet to a Pos	t at the	
SW corner	, thence	1320	feet_to
Post at the NW corner	thence	660	feet to
Post at the NE corner			
rost at the Ne Corner			
feet to the place of beginning, containing	g twenty acr	es, all in the Douglas	
feet to the place of beginning, containing Mining District, in the County of Co	g twenty acr	es, all in the Douglas, in the State	of Arizona
feet to the place of beginning, containing Mining District, in the County of Co about one and one quarter mile	g twenty acro	es, all in the Douglas, in the State	of Arizona
feet to the place of beginning, containing Mining District, in the County of Co	chise in a North-	es, all in the Douglas, in the State	of Arizona
feet to the place of beginning, containing Mining District, in the County of Co about one and one quarter mile	chise in a North-	es, all in the Douglas, in the State westerlydir	of Arizona
feet to the place of beginning, containing Mining District, in the County of Co about one and one quarter mile the Douglas Division Lime Pl All done under the provisions of	chise in a North- ant. Chapter Six of Title X	es, all in the Douglas , in the State westerly dir XXXII, of the Revised Sta	of Arizona ection from
Mining District, in the County of Co about One and one quarter mile the Douglas Division Lime Pl All done under the provisions of United States [30 U.S.C.A. §21 et. seq.]	chise in a North- ant. Chapter Six of Title X and the laws of the S	es, all in the Douglas , in the State westerly dir CXXII, of the Revised State of Arizona.	of Arizona rection from
Mining District, in the County of Co about One and one quarter mile the Douglas Division Lime Pl All done under the provisions of United States [30 U.S.C.A. §21 et. seq.] Dated and posted on the ground the	chise in a North- ant. Chapter Six of Title X and the laws of the S	es, all in the Douglas , in the State westerly dir XXXII, of the Revised State of Arizona. March	of Arizona rection from atutes of th
Mining District, in the County of Co about One and one quarter mile the Douglas Division Lime Pl All done under the provisions of United States [30 U.S.C.A. §21 et. seq.]	chise in a North- ant. Chapter Six of Title X and the laws of the S	es, all in the Douglas , in the State westerly dir XXXII, of the Revised State of Arizona. March	of Arizona rection from atutes of th
Mining District, in the County of Co about One and one quarter mile the Douglas Division Lime Pl All done under the provisions of United States [30 U.S.C.A. §21 et. seq.] Dated and posted on the ground the	chise in a North- ant. Chapter Six of Title X and the laws of the S	es, all in the Douglas , in the State westerly dir XXXII, of the Revised State of Arizona. March	of Arizona rection from atutes of th
Mining District, in the County of Co about One and one quarter mile the Douglas Division Lime Pl All done under the provisions of United States [30 U.S.C.A. §21 et. seq.] Dated and posted on the ground the Muchael Classe NOTE—This form of notice is for	chise in a North- ant. Chapter Six of Title X and the laws of the S is 22nd day of PLAN	es, all in the Douglas , in the State westerly dir XXXII, of the Revised State of Arizona. March T MANNGERS	of Arizons rection from atutes of th
Mining District, in the County of Co about One and one quarter mile the Douglas Division Lime Pl All done under the provisions of United States [30 U.S.C.A. §21 et. seq.] Dated and posted on the ground the Muchael Classe NOTE—This form of notice is for	chise in a North- ant. Chapter Six of Title X and the laws of the S is 22nd day of PLAN	es, all in the Douglas , in the State westerly dir XXXII, of the Revised State of Arizona. March T MANNGERS	of Arizona rection from atutes of th
Mining District, in the County of Co about One and one quarter mile the Douglas Division Lime Pl All done under the provisions of United States [30 U.S.C.A. §21 et. seq.] Dated and posted on the ground the White Clust NOTE—This form of notice is for survey by rectilinear subdivisions. TE OF ARIZONA, See I hereby certify the	chise in a North- ant. Chapter Six of Title X and the laws of the S ais 22nd day of PLAN use upon surveyed land	es, all in the Douglas , in the State westerly dir XXXII, of the Revised Statate of Arizona. March March Mannager ds, the claim must conference vas filed and recorded Fee I	of Arizons rection from atutes of th
Mining District, in the County of Co about One and one quarter mile the Douglas Division Lime Pl All done under the provisions of United States [30 U.S.C.A. §21 et. seq.] Dated and posted on the ground the White Clust NOTE—This form of notice is for survey by rectilinear subdivisions.	chise in a North- ant. Chapter Six of Title X and the laws of the S is 22nd day of PLAN use upon surveyed land	es, all in the Douglas , in the State westerly dir XXXII, of the Revised Statate of Arizona. March March Mannager ds, the claim must conference vas filed and recorded Fee I	of Arizons rection from atutes of th
Mining District, in the County of Coabout one and one quarter mile the Douglas Division Lime Pl All done under the provisions of United States [30 U.S.C.A. §21 et. seq.] Dated and posted on the ground the Muchael Classe. NOTE—This form of notice is for survey by rectilinear subdivisions. TE OF ARIZONA, and the second s	chise in a North- ant. Chapter Six of Title X and the laws of the S ais 22nd day of PLAW use upon surveyed land the within instrument we have the within its weak and we have the with	es, all in the Douglas , in the State westerly dir XXXII, of the Revised Statate of Arizona. March FEE # 89040721	of Arizons rection from atutes of th
Mining District, in the County of Coabout one and one quarter mile the Douglas Division Lime Pl All done under the provisions of United States [30 U.S.C.A. §21 et. seq.] Dated and posted on the ground the Market Elease NOTE—This form of notice is for survey by rectilinear subdivisions. TE OF ARIZONA, and the request of Docket No. Page , at the request of Docket No. Page , at the request of the provision of the country of the provision of th	chise in a North- ant. Chapter Six of Title X and the laws of the S ais 22nd day of PLAW use upon surveyed land the within instrument we have the within its weak and we have the with	es, all in the Douglas , in the State westerly dir XXXII, of the Revised Statate of Arizona. March Marc	of Arizons rection from atutes of th
Mining District, in the County of Co about One and one quarter mile the Douglas Division Lime Pl All done under the provisions of United States [30 U.S.C.A. §21 et. seq.] Dated and posted on the ground the White Clust NOTE—This form of notice is for survey by rectilinear subdivisions. ATE OF ARIZONA, I hereby certify the	chise in a North- ant. Chapter Six of Title X and the laws of the S ais 22nd day of PLAW use upon surveyed land the within instrument we have the within its weak and we have the with	es, all in the Douglas , in the State westerly dir XXXII, of the Revised State of Arizona. March March	of Arizona rection from atutes of th